Bedford Borough Local Plan 2030 Adopted version (this document contains the final text which will be typeset in due course)

January 2020





Contents

| Chapter | | Page |
|------------|---|------|
| 1 | Introduction | |
| 2 | Spatial portrait | |
| 3 | Vision | |
| 4 | Objectives | |
| 5 | Health | |
| 6 | Strategy | |
| 7 | Allocations | |
| 8 | Place making | |
| 9 | Resources and climate change | |
| 10 | Housing | |
| 11 | Economy | |
| 12 | Plan implementation and infrastructure delivery | |
| 13 | Monitoring | |
| Appendix 1 | Status of development plan policies | |
| Appendix 2 | List of strategic policies | |
| Appendix 3 | List of all local plan policies | |
| Appendix 4 | Affordable housing commuted sum calculation | |
| Appendix 5 | Glossary | |
| Appendix 6 | Local Green Spaces | |
| Appendix 7 | Housing Opportunity Sites | |
| | | |

1.0 Introduction

- 1.1 The purpose of the Local Plan 2030 is to plan for Bedford borough's growth needs to 2030. Currently the Council's development plan is made up of several different documents adopted at different times and covering the plan period to 2021. Those documents are:
 - Local Plan 2002 (saved policies)
 - Core Strategy and Rural Issues Plan 2008
 - Bedford Town Centre Area Action Plan 2008
 - Allocations and Designations Local Plan 2013
 - Minerals and Waste Local Plan: Strategic Sites and Policies, 2014
- 1.2 Most of the policies in the Allocations & Designations Local Plan are still relevant and so will not be replaced in this plan. However the preparation of the Local Plan 2030 is an opportunity to replace most of the policies in the remaining documents.
- 1.3 Appendix 1 explains how policies in this plan will affect the status of current development plan policies. Policies that are no longer needed are also identified, along with reasons for their deletion.

Structure of this document

Overarching and strategic matters are covered first. These are followed by site allocations and then development management policies.

Later chapters deal with infrastructure requirements and monitoring arrangements. Policies are simply numbered consecutively.

Strategic policies have the suffix 'S'. Strategic Policies are listed in Appendix 2. Appendix 3 lists all local plan policies.

The evidence base

The preparation of this local plan is reliant on a robust evidence base. Responses to consultations that have been undertaken during the issues and options stage of plan preparation have also shaped the Plan. Details of those consultations are found on the Council's web site www.bedford.gov.uk/localplan2030

Sustainability appraisal

1.6 A key element of the planning system is the requirement to undertake sustainability appraisal. This is to ensure that the local plan is compatible with the aims of sustainable development. Sustainability appraisal is carried out as the local plan is prepared and involves assessing strategic alternatives and policies against social, economic and environmental objectives. Where necessary the plan is modified in response to the results to ensure that harmful impacts are avoided or mitigated. A sustainability appraisal report setting out the Council's work has been published alongside this document.

The National Planning Policy Framework (NPPF)

1.7 The revised NPPF was published just before the Local Plan 2030. The revised NPPF provides transitional arrangements for plans in their latter stages of preparation and this means the Local Plan 2030 will be examined against the 2012 NPPF. For this reason, references within the local plan are to the 2012 NPPF.

Reviewing Local Plan 2030

- 1.8 Due to the changes to national planning policy, in particular the need for the borough to plan for higher housing numbers beyond this local plan, the Council will undertake an early review of the local plan once adopted. Significant infrastructure proposals such as the A428 road link between the Black Cat roundabout on the A1 and Caxton Gibbet, the redesign and reconstruction of the A421/A1 junction itself, the A421 expressway, East/West rail link and potential A1 north/south realignment between the A1/A14 intersection and south of Biggleswade will bring very significant change and potentially new and better connected development opportunities both within and beyond the borough.
- The government is currently exploring prospects for strategic growth within the Oxford-Cambridge Arc. The local plan review will provide the opportunity to reflect those decisions with future housing and employment growth aligned with infrastructure delivery timetables. Working with nearby authorities either through the duty to cooperate or jointly on cross boundary strategic plans the Council will seek to deliver sustainable solutions to the challenge of increasing housing delivery.
- 1.10 The local plan review may also provide the opportunity for the Council to make site allocations in the rural part of the borough if neighbourhood plans have failed to deliver them in the timescale anticipated (see Policy 4S).

Policy 1 Reviewing the Local Plan 2030

The Council will undertake a review of the Local Plan 2030, which will commence no later than one year after the adoption of the plan. An updated or replacement plan will be submitted for examination no later than three years after the date of adoption of the plan. In the event that this submission date is not adhered to, the policies in the Local Plan 2030 which are most important for determining planning applications for new dwellings will be deemed to be 'out of date' in accordance with paragraph 11 d) of the National Planning Policy Framework 2019.

The plan review will secure levels of growth that accord with government policy and any growth deals that have been agreed. The planning and delivery of strategic growth will be aligned with the delivery of planned infrastructure schemes including the A421 expressway, Black Cat junction, East West Rail link and potentially the A1 realignment.

The review will also serve to build stronger working relationships with adjoining and nearby authorities and may result in the preparation of a joint strategic plan based on a wider geography.

Other plans and strategies

1.11 The Local Plan 2030 will align closely with other plans and strategies prepared by the Council and its partners. Key documents are listed below.

Sustainable Community Strategy 2009 – 2021:

- 1.12 The Sustainable Community Strategy was produced in 2009 by the Bedford Borough Partnership. Whilst the deregulation Act 2015 removed the duty for local authorities to prepare a Sustainable Community Strategy, the existing Strategy still sets the overall strategic direction and vision for promoting and improving the economic, social and environmental well-being of the borough. Its preparation was overseen by the Partnership Board which brought together representatives from Bedford Borough Council, the Police, NHS Bedfordshire, parish and town councils, schools, voluntary organisations, business and community groups. Those representatives no longer meet under the umbrella of the Partnership Board but continue to work jointly on a range of strategic and local issues.
- 1.13 The Strategy sets out the Partnership's vision for the future of Bedford borough and the goals that the Partnership was seeking to achieve. In a series of aims, it explains what the Partnership planned to do to meet those goals. The goals and aims are still relevant today; many have direct links to the Local Plan 2030 and can be delivered by the local plan's policies.

Bedford Borough the Place to Grow: Bedford Borough Corporate Plan 2017-2021

- 1.14 The Corporate Plan is part of the Council's adopted Policy Framework and articulates our contribution to the delivery of the Sustainable Community Strategy.
- 1.15 The Council's ambition is that Bedford borough should be a place to grow and the Corporate Plan sets out how the Council will achieve that. Four goals guide the Council's approach, each focussed on enhancing Bedford borough as a place where people, communities and businesses can grow and realise their potential. The Plan recognises that getting this right will require distinctive Council services tailored to the needs of local people and businesses, but that these must be delivered alongside the things that every local council has to do. What is different is that we will minimise the time and resources spent on activities that others could do better or for less than us, or where the activity is no longer needed, so that we can focus on our priorities and shape the future of a thriving borough.
- 1.16 In order to build a Council fit for purpose both for today and tomorrow, alongside the delivery of the Corporate Plan the Council is engaged in a transformation programme (Bedford 2020) to change how it works and engages with customers, and to focus resources where they are most needed. By being clear on its strategic direction, the Council aims to grow its capability to deliver programmes in partnership with communities and partners, operating as one Council and cutting across organisational boundaries.

Bedford Borough Joint Strategic Needs Assessment

- 1.17 The Joint Strategic Needs Assessment is a process by which Bedford Borough Council and Clinical Commissioning Groups assess the current and future health, care and wellbeing needs of the local community to inform decision making. It considers how needs vary for people at different ages, and may be harder to meet for those in disadvantaged areas or vulnerable groups who experience inequalities, such as people who find it difficult to access services. It also looks at the wider social, environmental and economic factors that impact on health and wellbeing such as access to green space, air quality, housing, community safety and employment.
- 1.18 Bedford Borough's Assessment incorporates a Planning section within the Wider Determinants area. This section draws together evidence of the links between health and planning and the actions explain how we need to work effectively with the Clinical Commissioning Group and Public Health Colleagues in the preparation of the Local Plan 2030, and to consider how Health Impact Assessments can help the process of plan making and decision taking.
- 1.19 The preparation of the Joint Strategic Needs Assessment is the responsibility of the Bedford Borough Health and Wellbeing Board. The Board was set up in 2011 and has a statutory responsibility to improve integrated working between local health care, social care, public health and other public service practitioners so that patients and service users experience more joined-up care, particularly when moving

between health and social care. The Health and Wellbeing Board is also responsible for leading locally on reducing health inequalities. As well as the Joint Strategic Needs Assessment, the Health and Wellbeing Board is responsible for producing a joint Health and Wellbeing Strategy.

Bedford Borough Health and Wellbeing Strategy 2018-2023

- 1.20 This strategy outlines the Council's top priorities for improving the health and wellbeing of all people living in the borough. It reflects the health and social care needs identified in the Joint Strategic Needs Assessment. The priorities in this strategy have been identified and agreed in partnership by all the Health and Wellbeing Board member organisations.
- 1.21 The health of people in Bedford borough has improved over recent years: death rates from cancer, heart disease and stroke have fallen, and there has been a decline in the number of adults who smoke, which is now lower than the national average. However, there is a widening gap in life expectancy between the most and least deprived areas and there is still much room for improvement. The Health and Wellbeing Strategy outlines the council's priorities for improving the health and wellbeing of Bedford Borough residents, and to reduce health inequalities. To achieve this, the strategy sets out a life course approach that is ensuring plans are targeted at critical points through life. However, the health of residents and communities is also shaped by the conditions in which we live, the extent of our social connections and whether there are stable and supportive work opportunities. These are the wider determinants of health, and to promote efforts to tackling the wider determinants the strategy includes a priority which will promote strong, safe and healthy communities. Planning policies and the wider planning system can ensure that considerate design of spaces and places can help to promote good health; access to goods and services; and alleviate, or in some cases even prevent, poor health thereby having a positive impact on reducing health inequalities.

Bedford Borough Growth Plan 2018-2022

- 1.22 The Council's powers for economic development derive from the general power of competence contained in Section 1 of the Localism Act 2011. The Growth Plan intends to support and encourage the right conditions to create sustainable private sector jobs and to stimulate and deliver economic growth across Bedford Borough that enables everyone to fulfil their ambitions and aspirations by putting in place a range of actions that will further support three key enablers, growing business, enhancing place and developing people.
- 1.23 This is the borough's second Growth Plan and its priorities are to create the right conditions to support and grow Bedford's existing businesses and attract new investment to the borough. The plan will contribute to delivery of a modern integrated transport network, through the Transporting Bedford 2020 agenda and England's Economic Heartland programme while driving the development and delivery of strategic housing sites as well as the continued regeneration of our town centre through the One Public Estate programme.

The plan will have a direct role to play through schools, youth and adult services and the Bedford Jobs Hub in the provision of employment and skills related services, tailoring these more towards employability and demand-led skills. The Local Plan 2030 can support these priorities in a number of ways including through the suite of policies that seeks to retain the best employment sites in the borough, encourage the re-use of older employment land for uses that provide jobs and explain the context for new strategic employment proposals that arise in a fast-changing employment market.

Bedford Borough Local Transport Plan 2021

- 1.24 Bedford borough's current Local Transport Plan, LTP3, is the first to cover the unitary authority area. Earlier plans were prepared by the former Bedfordshire County Council and addressed the transport needs and priorities for the county as a whole. LTP3 sets out the borough's long term transport strategy and is reviewed on a regular basis to ensure that it continues to reflect the Council's transport priorities. It was prepared with input from partners and stakeholders, who the Council will continue to involve in its further development and in the delivery of LTP3's Implementation Plan.
- 1.25 Within LTP3 lie eight supporting strategies. These cover active travel; freight; network management; parking; passenger transport; road safety; sustainable modes of travel to school and transport asset management.
- 1.26 The Local Plan 2030 will take account of the priorities within the LTP3 and will, through its transport and other policies, seek to promote and deliver sustainable travel solutions.

Forest of Marston Vale 'Forest Plan'

- 1.27 The Council is a founding partner in the 40-year vision to create the Forest of Marston Vale across 61 square miles between Bedford and Milton Keynes. Designated by Government in 1991, the Forest of Marston Vale is one of England's 12 Community Forests, which together form the country's largest environmental regeneration initiative. The aim is to achieve environmentally-led regeneration using extensive tree planting to transform the landscape, so transforming perceptions of the area, and transforming social and economic prospects.
- 1.28 The creation of the Forest of Marston Vale is guided by the 'Forest Plan', a non-statutory strategic framework prepared through extensive consultation and endorsed by a wide range of stakeholders, including local communities and Government. Whilst they are non-statutory documents, approved Forest Plans are provided national policy support, and are a material consideration used to inform the preparation of statutory development plans and in determining planning applications for development within the Forest boundary.

The Government's 25 Year Environment Plan (A Green Future: Our 25 Year Plan to Improve the Environment)

1.29 The 25 Year Plan is the Government's commitment to embedding an environmental net gain principle in development, including housing and infrastructure. This compliments the existing commitment to biodiversity net gain. The plan recognises the role the natural environment has in underpinning wellbeing and prosperity.

Bedfordshire's natural environment - its value to us all

- 1.30 This document is prepared by the Bedfordshire Local Nature Partnership. It highlights some of the successes achieved in protecting and improving Bedfordshire's natural environment but also flags continuing pressures and identifies areas where more work may be needed. Local Nature Partnerships are a Government initiative to create strategic partnerships to drive positive change for the natural environment, relating the natural environment and its value to social and economic outcomes.
- 1.31 The Bedfordshire Local Nature Partnership brings together a wide range of partners from the public, private and third sectors actively engaged in protecting and enhancing Bedfordshire's natural environment. The Partnership seeks to promote a greater understanding and appreciation of the natural environment and the services it provides to people who live in, work in or visit the area. It was established in 2013 and its main purpose is to connect people with nature to get the best outcome for everyone. Three main aims of the Partnership are to protect and improve Bedfordshire's natural environment; to grow Bedfordshire's green economy and to reconnect Bedfordshire's people with nature.
- 1.32 The Partnership is a 'duty to cooperate partner' which means that it has been involved in the evolution of the Local Plan 2030 and its policies from the start. Bedford Borough Council is represented on the partnership's management steering group. Currently SEMLEP is working with the government to identify emerging priorities for accelerating local economic distinctiveness and sector growth potential, linked to the Oxford Cambridge Arc.

South East Midlands Local Enterprise Partnership (SEMLEP) Economic Plan

1.33 The Partnership's role is to unlock the full growth potential of the South East Midlands. It does this by bringing together partners from the public, private, education and not-for-profit sectors to secure infrastructure investment, develop a skilled workforce that meets employers needs and provide business growth advice and access to finance to support key sectors. The South East Midlands is a high growth economy occupying a strategic location. The SEMLEP Economic Plan has seven priorities spread over the four themes of growing business; growing people; growing places and cross-cutting. The Partnership has secured £265m of Local Growth Fund from Government to support a portfolio of projects that unlock the growth potential of the area, and increase jobs, learner numbers,

employment floorspace and homes. Several projects are in Bedford borough and delivery will be supported by policies in the Local Plan 2030.

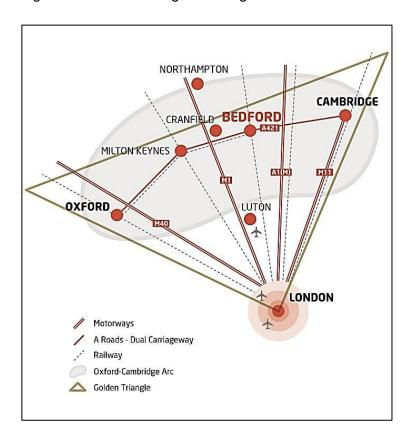
1.34 SEMLEP is represented on the board of the Bedfordshire Local Nature Partnership in recognition of the fact that to deliver its economic ambitions the role of the natural environment needs to be understood and reflected in decision making. This relationship is explained further in the joint publication 'It's the economy, naturally'. Activities such as attracting inward investment and retaining existing businesses; underpinning the visitor economy; creating healthy and productive communities, managing environmental risks through greening our businesses, and supporting skills in the green economy are identified as ways that the environment can support economic growth.

2. Spatial portrait

A prime location; the place to grow

2.1 The borough of Bedford lies mid-way between the M1 and A1 about 30 miles north of the M25. This prime location means that about half of the UK's population is within a two hour drive. London is just over half an hour away by train and its five airports are within easy reach from Bedford by car and public transport. Improving east west transport infrastructure means that the borough is enjoying increasingly stronger links with centres in the Oxford to Cambridge Arc. Within the Golden Triangle (Figure 1), Bedford borough is already a great location to live and do business and its future prospects are excellent.

Figure 1 Bedford borough's strategic location



Our neighbours

Along with the other two Bedfordshire unitary authorities, Luton and Central Bedfordshire, Bedford borough has historically been on the western edge of the East of England planning region. With the abolition of regional plans, the borough is now part of the wider south east grouping of local authorities. Figure 2 below shows Bedford borough and those near neighbours that now make up the South East Midlands Local Enterprise Partnership (SEMLEP). The SEMLEP area is experiencing significant pressure for growth because of its favourable location close to London.

Figure 2 The South East Midlands Local Enterprise Partnership area



2.3 In terms of its housing market area the borough is fairly self-contained and as a result of allocations in earlier plans it offers a good range of strategic employment opportunities. To date near neighbours have not called upon Bedford Borough Council to make provision for growth beyond our own objectively assessed need. However we are part of the ongoing discussion between the wider south east authorities about accommodating London's future growth, and more generally about the advantages associated with planning on a 'larger than local' scale. The National Infrastructure Commission's in depth investigation of the growth potential of the Oxford to Cambridge Arc has and will continue to inform this discussion. Bedford Borough Council continues to engage positively with surrounding authorities about meeting future growth needs.

Our local geography

About 168,000 people live in Bedford borough; two thirds in the main urban area of Bedford and Kempston and one third in the rural area surrounding it. Bedford and Kempston have grown in recent years and the villages of Biddenham and Elstow now largely sit within an urban context, though each retains its own distinctive character and sense of identity. Beyond the town some of the larger villages, such as Clapham, Bromham, Wootton and Shortstown are very close to the urban edge whilst others including Great Barford, Wilstead and Sharnbrook lie further from it. The borough also offers a patchwork of smaller villages and hamlets (or 'Ends' as they are known locally) and together with the town and larger villages and the growing new settlement of Wixams they form a well-connected network of settlements offering a wide choice of living environments for the borough's residents.

Landscape and natural environment

- 2.5 Geologically the borough is dominated by elevated clay plateaux to the north of the town resulting in a very open and rural landscape with pockets of Ancient Woodland and long views over rolling countryside. To the west is a distinctive limestone landscape created by the River Great Ouse which meanders from Turvey in the north west to and beyond the county boundary east of Willington. By contrast, south and west of the urban area the brick making industry has left land in need of restoration. In part this is being addressed through development opportunities and the 40 year vision to create the Forest of Marston Vale to transform the area, which after 20 years in the making has trebled woodland cover.
- The pattern of settlement in the rural part of Bedford borough is a mixture of nucleation and dispersal. In the river valleys, Domesday manors and their surrounding nucleated settlements tend to lie along the valley side and are formed of rows along streets more often than clusters. On the northern clay upland there is also a preference for nucleated settlement whereas outside of the valleys the settlement pattern is more dispersed. Settlements within the borough are often locally distinctive, bearing a close relationship to the geology, topography and soils on which they sit and their proximity to watercourses.

- 2.7 Until the late 19th century Bedford borough's rural industry was mainly small-scale and cottage or farm based; the traditional female occupations of lace-making and straw-plaiting had no influence on the rural landscape. However the brick industry developed into one of the most significant and visible aspects of Bedfordshire's more recent past. By the 18th century, most parishes with suitable clay deposits could support a brickyard and estate brickyards met the demand for bricks needed to build estate cottages and field drains. At that time most parishes also had a 'gravel pit' for road maintenance. Limestone and sandstone continued to be extracted for the construction of major buildings such as parish churches, and increasingly for domestic dwellings as the supply of suitable timber declined.
- 2.8 More landscape change came in the 20th century. The Land Settlement Association was responsible in the 1930s for the allocation of cooperative smallholdings, each with its own house, to unemployed workers, resulting in a distinctive pattern of fields and buildings around the A1 at Chawston and Wyboston. Mechanisation of clay extraction and brick production, along with the amalgamation of many of the local brickyards, paved the way for the Marston Vale to become a world leader in the industry. An estate village for the workforce of the London Brick Company was built at Stewartby from the 1920s, and by the 1930s the Stewartby brickworks was the largest in the world. Large-scale production continued for several decades at Stewartby and Kempston Hardwick, leaving in its wake large areas of deep worked-out pits.
- Other mineral extraction operations expanded throughout the 20th century, supplying the increasing demands of the construction industry. Worked-out gravel pits are widespread throughout the Ouse and Ivel valleys, visible at Cople, Willington, Harrold, Odell, Radwell, Roxton, and Wyboston.
- 2.10 Today agriculture underpins the rural economy with the quality of agricultural land favourable for arable farming.
- 2.11 Whilst the quality of these landscapes attracts no national recognition, they are valued and important to local people. Through a well maintained network of public rights of way, residents and visitors alike are able to enjoy the tranquillity of our local countryside.
- 2.12 The borough's natural environment is diverse with a strong green infrastructure supporting assets of local and national importance.

 These include eight Sites of Special Scientific Interest, seven Local Nature Reserves, a tier of 130 locally important County Wildlife Sites and two designated Local Geological Sites. The topography and geology of the borough has influenced the distribution of habitat with much of the best quality found along the valleys of the Great Ouse and smaller streams on the heavy, poorly drained clays of the north and west.

2.13 South-west of Kempston the Oxford clay brick pits have established a unique ecology on account of the abundance of small ponds which support a substantial population of Great Crested Newts and other aquatic life. The grassland at Thurleigh Airfield is one of the largest continuous areas of this habitat in Bedfordshire.


Green spaces

- 2.14 The borough boasts a wide range of green spaces for residents and visitors to enjoy, from Bedford's planned and manicured formal Victorian parks and Embankment to the more informal country parks and nature reserves. In addition both urban and rural communities enjoy open spaces at a more local scale. Accessible green spaces of all kinds are valued for their physical and mental health benefits and also for the part they play in creating successful, balanced and sustainable communities.
- 2.15 Four of the borough's parks have been awarded Green Flags. This status reflects the quality of the open space and its management. The parks currently awarded Green Flags are Addison Howard Park, Bedford Park and Harrold-Odell Country Park for the 10th year running, and Priory Country Park for the 16th year running.
- 2.16 Through its Green Space Strategy the Council is keen to make the best of green spaces by improving their multi-functionality. The network of existing and planned linked spaces provides good accessibility on foot and by bicycle, whilst supporting biodiversity and in places, making space for flood water. Accessibility is being improved as a result of the Council's Green Wheel project which focuses on developing and enhancing the existing network of traffic free paths and quiet routes around the Bedford urban area for use by pedestrians, cyclists and, where possible, horse riders. Other strategic green infrastructure projects include the Bedford River Valley Park and the Bedford to Milton Keynes Waterway Park which seeks to join together the River Great Ouse in Bedford and the Grand Union Canal in Milton Keynes. Both of these projects lie within the Forest of Marston Vale.

Rich in history

2.17 During early prehistory people lived a nomadic hunter-gatherer lifestyle. Through the Neolithic and Bronze Age the change to agricultural subsistence resulted in the extensive clearance of woodland and the creation of settlement and religious sites focussed on the Great Ouse Valley, especially around the Bedford area, with more limited activity on the claylands in the north of the borough. In the Iron Age, settlement density increased and there was a marked expansion onto the higher claylands, with many small enclosures located at regular intervals along the ridge-tops and spur ends. By the Roman invasion of AD43, settlement comprised of farmsteads and small settlements with enclosed fields, open grazing and woodland, connected by a network of local tracks and long-distance routeways. The effect of the Roman occupation was most obviously seen in the development of villas or high-status farmsteads at the centre of large agricultural estates concentrated along the Great Ouse Valley, surrounded by smaller farmsteads and villages such as at Kempston.

- 2.18 Evidence for Anglo-Saxon occupation in Bedford borough suggests it was initially confined to the Great Ouse Valley in the form of farmsteads or small hamlets, with a small defended town established at Bedford. From the early 9th century this settlement pattern was reorganised into parishes as part of the 'Midland' system, with nucleated villages surrounded by common fields divided into strips. Many of the borough's nucleated settlements have their origins in this period, such as Turvey and Carlton, and their strip fields partially survive in small areas as 'ridge and furrow'. On the northern claylands, parishes are of a much more variable character, with dispersed settlements such as Bolnhurst or Thurleigh also originating around this time, as well as individual hamlets or 'ends'. By the end of the Anglo-Saxon period the town of Bedford was the central burh of the Shire and an important trading and administrative centre with evidence of a mint and a market. Population growth in the 12th-13th centuries resulted in the creation of further rural settlements towards the margins of parishes laid over former strip fields, such as at Scald End, Thurleigh or Hobbs Green in Odell.
- 2.19 Population decline in the mid-14th century due to the Black Death, climatic deterioration and poor harvests, led to the shrinkage or abandonment of some settlements, such as Chellington, now a scheduled monument, where the former village survives as earthworks. As a result there was no longer need for such intensive arable exploitation and a process of piecemeal enclosure of former common fields into separate closes began. In the 18th and 19th centuries, the remaining fields were enclosed through an Act of Parliament. Many of these distinct, historic field systems and their boundaries survive around settlements today, alongside meadows, open commons and greens with their origins also rooted in the medieval and post-medieval periods, such as at Fenlake near Bedford and around the ends of Thurleigh. The enclosure of fields led to the construction of many new farmsteads on consolidated land. The Duke of Bedford introduced the idea of the model farm to Bedford borough in the mid-19th century, with others following suit, such as at West End Farm Barns, Kempston.
- 2.20 From the 18th century, road improvements were carried out by the Turnpike Trusts, enhanced by the construction of a series of limestone bridges at Oakley, Radwell and Felmersham. Further transport advances were achieved by the creation of the railway network in the mid-19th century. This led to rapid expansion of Bedford itself with the population of the town growing from around 7000 in 1801 to 35000 in 1901.
- 2.21 In the early 20th century, Cardington became one of the major British sites involved in the development of airships for the Admiralty when two massive airship sheds were constructed on site, the first in 1915, and the second in 1928. Today, they form landmark heritage assets in the borough, being widely visible for some distance as a dramatic visual reminder of the importance of the area in aviation history.



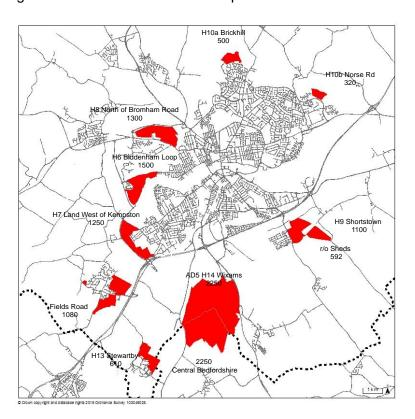
The R101 at its mooring mast

2.22 Bedford borough has been shaped by thousands of years of human activity. Its historic environment is valued by its residents and visitors and should be sustained and enhanced to encourage a sense of place, local distinctiveness and economic vibrancy.

Recent growth and change

2.23 Moving into the 21st Century the town and borough continue to grow. The demand for housing has resulted in further recent development on the edge of the town and larger villages. Regional and sub-regional strategies harnessed the borough's locational advantages and resulted in the planning and delivery of strategic scale development in a 'growth area' encompassing the urban area and the larger Marston Vale villages of Wootton and Stewartby. Close working with adjacent Central Bedfordshire Council has led to the creation of Wixams; a cross-boundary new settlement with potential to accommodate 6,000 new homes focussed on the site of a former World War II armaments factory. The closure of RAF Cardington in April 2000 presented a further opportunity to masterplan large scale growth close to the urban area. Figure 3 shows those areas where greatest change arising from new development has taken place in recent years. In some cases the developments are still in the delivery phase.

Figure 3. Recent residential development around Bedford and Kempston

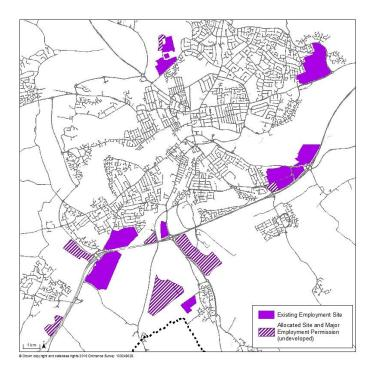


- 2.24 Delivery of this growth strategy has been a challenge. The work required to reach a stage where large scale developments could start on site took longer than anticipated and just as the Council was poised to see a significant increase in housing delivery the 2008 recession hit hard. However, all planned strategic sites are now complete or under construction and delivery rates have recovered, reaching their peak in 2016/17 at 1255 dwellings; more than 30% higher than the objectively assessed annual housing need.
- 2.25 Alongside new employment and housing growth have come improvements in strategic road infrastructure. The first phase of the Bedford Western Bypass was opened in 2009 with the second phase completed more recently in 2016. The Thameslink Programme has improved rail journeys to London and beyond whilst plans to electrify the Midland Main Line north of Bedford will further improve travel by train.

Economy, employment and education

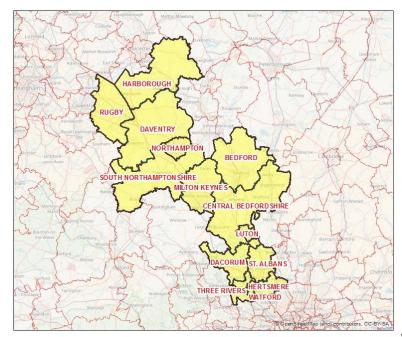
- 2.26 Bedford Borough Council invites employers to 'Invest in Bedford', and for good reason. Bedford sits at the heart of the Oxford to Cambridge Arc and this, along with its proximity to London, makes it central for business. World class companies including Unilever, Fujifilm and Warner Brothers have already recognised the borough's advantages and have chosen to locate here. With the identification of high quality sites to attract new investment, excellent (and improving) connectivity, a skilled workforce and most importantly a positive attitude to growth, we are confident that we can continue to diversify our economy and increasingly become the location of choice for new and expanding businesses.
- 2.27 Strategic sites for business growth are located where they have good access to the A421 corridor (see Figure 4). The 2013 Allocations and Designations Local Plan secured over 85ha of B use class space to accommodate new and growing businesses. The vast majority of this has excellent links to the strategic road network. Progress has been made on delivering all sites and they create a solid foundation to support the housing growth identified in this local plan.

Figure 4 Strategic employment locations



- 2.28 In addition, traditional business parks offer a wide range of employment premises to suit start up and mature businesses. The Bedford Borough Council's i-brand suite of innovation, incubation and studio centres also offers high quality flexible environments to support innovation and creative sectors. The i-lab, i-kan and i-create buildings have been a successful and distinctive addition to the borough's offer.
- 2.29 Different market sectors have different functional economic market areas. The distribution/warehouse sector benefits from the strategic connections provided by the A421 to both the M1 and A1 and the extent of the functional distribution market is shown in Figure 5. These connections place Bedford at the heart of the 'golden triangle' for large scale logistics activity with almost unique east-west and north-south connections that provide quick and uncongested access to markets in London, the Midlands and East Anglia. Crucially the strong east-west connections place Bedford on key routes between the East Coast Ports and the UK's major centres of manufacturing and population. The same east-west connections also help to drive manufacturing and industrial activity. As a result the market reach of this sector is likely to be similar to that of the distribution sector.

Figure 5 Functional distribution market area



- 2.30 By contrast the reach and influence of the office market in Bedford is very narrow. Bedford is over-shadowed by a number of larger centres which draw in office activity from across the region. The connections and proximity to major centres which act as a driver of the industrial/logistics markets provide a constraint on the office market. Businesses are able to locate in Cambridge or Milton Keynes (for example) and still service Bedford or draw on its workforce, as such they have no requirement to decentralise their operations. As a result the office market within the borough is principally focussed on local demand and servicing, providing space for local small businesses and professional service operations.
- 2.31 Over 70% of people who work in the borough also live in the borough. This self-containment rate is high. Those who come from outside the borough to work here come from immediately surrounding areas. It is also the case that around 70 % of those living in the borough work here. The 30% who travel to other locations work in surrounding districts and in London, which have a greater economic capacity than can be serviced by their residents.
- 2.32 Claimant Count unemployment, which is based on Jobseeker's Allowance and Universal Credit claimants, stood at 2,545 or 2.4% of the working age population in October 2017. This compared to rates of 1.9% in England, and 1.3% in the East of England. The broader International Labour Organisation measure of unemployment, which includes people looking and available for work but who are not eligible for Jobseeker's Allowance in Bedford borough was an average of 4,300 or 4.7% of the economically active population for the period July 2016 June 2017. This compares to 4.6% in England, and 3.9% in the East of England.
- 2.33 The borough has persistent unemployment hotspots. At ward level, there are large differences in claimant count unemployment rates, ranging from under 0.6% in some rural wards to 5.2% in Castle ward (October 2017).
- 2.34 Over 30% of the borough's 80,000 strong workforce is educated to degree level which is above regional and national averages. Local higher education facilities include the University of Bedfordshire (24,000 students), Bedford College (18,000 students) and Cranfield University (4,800 post graduate students and 20,000 continuing professional development delegates). Looking further beyond the borough boundary, 50,000 university students study within 30 miles of Bedford. Performance at GCSE and A Level within the borough is also strong with a number of local schools amongst the best performing in the country.
- 2.35 This solid education base is a source of home grown talent that adds to the borough's attractiveness as a place to do business.

Living in Bedford borough

Embracing diversity

- Our population is diverse. Up to 100 different ethnic groups are represented in the borough. More than 1 in 3 people in Bedford and Kempston are from minority ethnic groups whereas in the rural area the ratio is about 1 in 8 people. Borough-wide, life expectancy is similar to the average for England as a whole but there remains a large gap between expectancy in the most and least deprived areas. For women this gap is 7.8 years and for men 8.6 years.
- 2.37 Whilst Bedford borough ranks only 148 out of 326 local authorities in England for deprivation this masks pockets of high deprivation in some urban wards (Castle, Cauldwell, Goldington, Kingsbrook and Queens Park). These wards also tend to have a greater proportion of people from black and minority ethnic groups. Bedford borough's black and ethnic minority population has increased substantially in recent years from 19% in the 2001 census to 29% in 2011. Much of the rise was due to migration from the new EU accession countries as well as from countries such as Afghanistan and Zimbabwe. After World War II there was an enormous demand for bricks and whilst Bedfordshire had the clay in the Marston Vale it did not have the workers. This resulted in the recruiting of people from Italy, Pakistan, and India, hence these groups are also represented locally with many second and third generation families now settled in the area.
- 2.38 Structural changes are taking place in our population. An estimated 58,400 people in Bedford borough are over the age of 50. 28,500 of these are over 65 and 4,100 are over 85. In line with the national trend our population is getting older. Most notably the 85+ population is forecast to increase by around 32% by 2021.

The local housing market

2.39 House prices in Bedford borough are higher than the national average and have increased by about 20% over the last five years (to 2017). Affordability is an issue with the average house price costing 8.4 times average earnings. This situation is getting worse. On the other hand the average private sector rent is lower in Bedford borough than the national average, nevertheless rents have increased significantly in recent years. The 2011 census showed that 7.7% of households in Bedford borough are overcrowded which again is slightly lower than the average for England which is 8.7%. Pockets in the inner area of Bedford have high numbers of non-decent homes (40+%) and in the same areas fuel poverty is an issue. Fuel poverty is also a concern in some of the rural parts of the borough where population density is low.

A service centre

- 2.40 The urban area of Bedford and Kempston is the main focus for jobs and services. The River Great Ouse and its picturesque embankment run through the centre of the town and crossing points offer long views up and down the river corridor.
- 2.41 Bedford benefits from a relatively compact town centre providing a good range of both high street names and independent shops. In 2014 businesses voted in favour of a third term for the Bedford Business Improvement District (BID). For an additional 2% on their business rates levy, the BID represents businesses in the town centre, supporting the trading environment and helping to attract new customers and investment.
- 2.42 Having received a Royal Charter from King Henry II in 1166 the charter market dates back more than 800 years and generates hustle and bustle around St Paul's Square and Harpur Square four times a week. Over time the focus of town centre activity has shifted from the busy High Street westwards to the pedestrianised area around Silver Street, Midland Road and Harpur Street. The completion in 2017 of Bedford Riverside has been a positive response by the Council to the changing role of town centres brought about by the rising popularity of internet based shopping. On a former car park, this development makes the most of its riverside location offering cafes, restaurants and a cinema to provide all round family entertainment whilst flats on the upper floors bring more people and added life and vibrancy to the town centre. It achieves the ambition of linking the central shopping area with the river corridor and Embankment which has long been recognised as the jewel in Bedford's crown.
- 2.43 Close by are other cultural and leisure attractions that bring visitors to the town. Amongst them are the Corn Exchange and the Harpur Suite which host visiting artists and events and The Higgins Bedford (Bedford Museum, Bedford Gallery and Cecil Higgins Art Gallery), the John Bunyan Meeting House and Museum and the Panacea Museum which offer permanent and visiting exhibitions.
- 2.44 Whilst it might be physically joined to Bedford, Kempston is a community in its own right with a range of easily accessible local retail and community facilities. The Saxon Centre lies at the centre of the town providing district-scale shopping facilities. With its own town council, library, swimming pool, schools, health clinics, parks and riverside walks this is a self-contained and popular place to live.
- 2.45 Within easy reach, Milton Keynes, Cambridge and of course London offer alternative shopping and leisure destinations. The development of a regional scale complex at Rushden Lakes on the A6 just north of the borough threatens to draw trade from local shops though Bedford's ability to attract and retain independently owned retail businesses provides resilience. In Bedford 71% of businesses are independently owned compared to 33% in Milton Keynes and 46% in Cambridge.

Rural economy and rural life

- 2.46 Whilst the larger proportion of the borough's residents live in the urban area a third live in the rural part of the borough, most in one of our old and often picturesque villages. These range in size offering a wide choice of living environments. Whilst some village facilities such as shops, post offices and pubs have closed in recent years our rural communities are resilient and parish councils work hard to ensure residents are engaged in local village life. Where villages are close together they are able to rely on each other's local facilities. In particular the larger villages act as service centres and connections to them from smaller settlements are increasingly important as pubs and shops in these smaller settlements disappear.
- 2.47 Again, most employment in the borough is found in and around Bedford and Kempston but the rural area is home to a range of smaller businesses that for one reason or another prefer a rural location. Some have strong links to farming but others have simply taken advantage of a more tranquil location, often making use of old converted agricultural buildings as a base for their business.
- 2.48 At the margins of the borough there is a strong connection between rural communities and centres in other administrative areas for example Rushden to the north west, Ampthill to the south and St. Neots to the east. Conversely Bedford borough has much to offer people who live elsewhere and our rural attractions are as much of a draw as those in the town, particularly our country parks and countryside walks.
- 2.49 Harrold-Odell Country Park and the foot and cycle-ways in the Forest of Marston Vale attract many visitors from within and also outside the borough. Bromham Mill, the Glenn Miller Museum Clapham, Sharnbrook Mill Theatre, Willington Dovecote and the Cardington Airship Sheds are but a few of our local attractions. More information is given in the Allocations and Designations Local Plan.

3. Vision

Over the years to 2030:

- 3.1 As the borough grows and takes advantage of improved east-west connectivity quality of life will continue to improve. Residents and visitors alike will value Bedford borough for its attractiveness as a place to live and work and for its accessibility.
- 3.2 Well planned growth avoiding areas of high flood risk will support the creation of strong, safe and sustainable local communities in environments that facilitate healthy and independent living for all. This will include minimising impacts on biodiversity and creating a robust network of green infrastructure. Conservation and sustainable use of natural resources will help us adapt to climate change.
- 3.3 Good design will help to create safer and vibrant neighbourhoods, both in the urban area of Bedford and Kempston and in the surrounding village communities. The borough's built heritage and wider historic environment will continue to be respected and valued.
- In Bedford's town centre the Bedford Riverside development has provided a new focus of activity with restaurants and bars embracing the riverside environment. The new pedestrian and cycle bridge from St Mary's Gardens will afford easy access from a new redevelopment area south of the river which will offer a new experience for those who favour urban living. Less congestion will turn the High Street into a place to enjoy, a place where niche retailers predominate and people choose to linger. Projects to regenerate key urban sites will bring a new renaissance to the town in areas such as Ford End Road, the Station Quarter, Midland Road and Greyfriars, whilst maximising the quality of existing townscape and heritage.
- 3.5 Wixams and the new housing areas west and north of Bedford as well as at Shortstown will be complete, increasing the attractiveness of Bedford borough's housing market.
- 3.6 Bedford borough will increasingly be a place of choice for new business. As a result the number and range of jobs on offer will improve and the completion of infrastructure projects, including significant road and rail schemes, in and close to the borough will have a positive impact on the local economy.
- 3.7 Whilst the Embankment and formal Victorian parks will continue to be seen as the jewels in Bedford's crown, sustainable growth will have delivered valued multifunctional green spaces to complement the existing network of paths and green corridors, creating a robust green infrastructure network, including biodiversity, across the borough. Country parks north of Brickhill and west of Bedford will have

- matured, the Bedford to Milton Keynes Waterway Park will be more than just a line on a map and the green wheel project will enhance sustainable travel opportunities within and beyond urban limits. Opportunities for active lifestyles will increase.
- 3.8 The Forest of Marston Vale will continue to grow and mature, transforming the landscape and prospects of this part of the borough. The Bedford River Valley Park will provide new leisure opportunities and the leisure economy will benefit from increased visitor numbers drawing on the rich history of the area.
- 3.9 The borough's countryside, its intrinsic character and beauty including areas of tranquil retreat will be recognised. Rural communities will embrace sensitive development that provides and supports much needed housing and employment, rural facilities and services including public transport. Locally important green spaces and valued local landscapes will be protected and enjoyed by all.

4. Objectives

- 1. Deliver high quality growth that will facilitate the development of more sustainable and inclusive places for local communities, which are equipped to respond to the impacts of climate and economic change and offer the opportunity to live more healthy lifestyles. Where it is viable and sustainable to do so, encourage the re-use of land that has been previously developed.
- 2. Provide appropriate amounts and types of housing to meet the needs of the borough's urban and rural communities over the lifetime of the Plan.
- 3. Support a stronger local economy delivering economic growth, broadening employment opportunities and attracting and enabling high value businesses to prosper for the benefit of the borough's existing and future residents.
- 4. Create a distinctive, attractive and multi-functional town centre for the future with a particularly strong focus on leisure and visitor economy activities.
- 5. Achieve a borough where everybody has appropriate access to high quality health and social care as well as everyday essential services and community facilities. Where social and cultural wellbeing are supported, enabling all residents to lead healthy and independent lives.
- 6. Deliver existing and future infrastructure needs to support growth in both the urban and rural areas of the borough through the implementation of the Community Infrastructure Levy and other means.
- 7. Improve the borough's transport infrastructure in order to support growth in the local economy and to make the borough more attractive as a place to live and do business. Reduce congestion in the borough, particularly into and around the town centre and by making journeys by public transport, walking and cycling more attractive to encourage an increase in more sustainable and healthy modes of transport.
- 8. Develop a strong and multifunctional urban and rural green infrastructure network through protecting, enhancing, extending and linking landscapes, woodland, biodiversity sites, heritage sites, green spaces and paths.
- 9. Support and create a high quality, inclusive and safe built environment which values local landscape and settlement character and which conserves and enhances the historic environment and is enjoyed by all.
- 10. Protect and enhance our natural resources including air, soil minerals and water to minimise the impacts of flooding, climate change and pollution.

5. Health

- 5.1 Health is influenced by a range of social, economic, and environmental factors. Some of these factors are within the individual's control, but many others influence and can constrain the lifestyle choices individuals make.
- Across Bedford borough there are marked differences in physical and mental health, and life expectancy between the most and least deprived wards. Evidence shows that health inequalities are linked to the 'wider determinants of health', which include social and economic determinants. The wider determinants of health are closely linked to the quality of life of residents. This includes having the opportunity to earn a living wage and access to local employment opportunities, healthy housing, access to open spaces and an active lifestyle, access to cultural and community facilities, healthy food and healthcare facilities.
- 5.3 Development management has the ability to positively influence wellbeing and health, and spatial planning aims to consider and positively influence the determinants of health. The local plan is important in guiding development of different uses, scale and location and in striving to ensure that health and wellbeing will not be compromised as a result of new development.
- 5.4 Efforts to improve health outcomes through the local plan will be maximised by the application of those policies which seek to ensure that new development takes account of access to services and facilities; enables walking and cycling; provides access to formal and informal community meeting spaces; sports facilities; reduces the fear of crime and supports the development of education and health facilities; as well as seeking to protect health through policies that ensure only appropriate developments are granted within close proximity to populated areas such as policies considering levels of pollution and exposure to hazardous substances.
- Health and wellbeing is therefore an underlying theme for consideration when assessing any application for development. Proposals that provide improved social, economic and environmental opportunities can also benefit existing communities.
- The links between health, education, community and planning are also highlighted by national planning policy which acknowledges the role that the planning system can play in facilitating social interaction and creating healthy, inclusive communities. It emphasises the importance of working with public health partners to understand and take account of the health status and needs of the local population, including expected future changes, and barriers to improving health and wellbeing.
- 5.7 The return of public health responsibilities to local authorities through the Health and Social Care Act 2012, and changes to the planning system through the Localism Act 2011 and the National Planning Policy Framework 2012, have resulted in local government being required to give greater consideration to local health and wellbeing in formulating policies and making planning decisions.

- The following policy seeks to ensure that development enhances health and wellbeing and does not have a negative effect on it by ensuring that public health partners are consulted on development proposals. Where proposals for development are likely to have a significant impact on health and wellbeing of the local population or particular groups within it, a Health Impact Assessment will be required.
- The Health Impact Assessment should measure the potential health impacts of a development proposal on the wider population. It is a tool to appraise both positive (e.g. physical, social and mental wellbeing benefits), and negative (e.g. generation of pollution) impacts on different subgroups of the population that might result from the proposal's implementation. Health Impact Assessments will add value and assist decision making in the planning process by maximising the benefits and opportunities from a development to contribute towards creating healthy communities. Health impact assessment allows any necessary mitigation measures to be identified and can help to assess the potentially cumulatively significant effect a proposal could have on health infrastructure and/or the demand for healthcare services. The local plan has itself been the subject of a Health Impact Assessment. The potential need for an Assessment in relation to a planning application will be raised with applicants through the pre-application process and a guidance note will be provided which will include further advice in relation to where an HIA is required, what it should contain and the health outcomes the development should seek to achieve.

Policy 2S - Healthy communities

The Council will support programmes and strategies which aim to reduce health inequalities and promote healthier lifestyles and will:

- i. Carry out Health Impact Assessments, which may be incorporated into sustainability appraisals, on all planning policy documents.
- ii. Where appropriate require a Health Impact Assessment of all residential and mixed-use sites of 50 homes or more, employment sites of 5 hectares (gross) or more, retail developments over 500 square metres (Gross Internal Area), or any other sites as requested by the local planning authority.
- iii. Require development to be designed to promote health, safety and active living for all age groups, including healthy living options for older people, active space for children and adults and encourage physically active lifestyles through the provision of sustainable modes of transport (e.g. walking and cycling).
- iv. Recognise, safeguard and encourage the role of allotments; garden plots within developments; small scale agriculture and farmers markets in providing access to healthy, affordable locally produced food options.
- v. Work jointly with health providers to help deliver and protect a network of health facilities in locations accessible by walking, cycling and public transport where this will meet an existing deficiency, or support regeneration or new development.

6. Strategy

Sustainable development

- At the centre of the local plan's strategy is the principle of sustainable development. Sustainable development is at the heart of good planning and in making the right decisions for this and future generations. The three elements of sustainable development- social, economic and environmental need to be considered jointly and not in isolation.
- The local plan has been written to provide the starting point for guiding growth and creating and delivering sustainable development. This echoes the approach of Government guidance set out in the National Planning Policy Framework. This states that a "presumption in favour of sustainable development" is a golden thread running through planning. Plans should reflect this presumption and include policies that explain how this presumption will be applied locally. Policy AD1 in the Allocations and Designations Local Plan sets out what the presumption means in a Bedford context and how it will be applied.

Spatial strategy

- When considering development proposals the Council will take a positive approach that reflects the presumption in favour of sustainable development except where it would compromise the key sustainability principles contained within the policies of the local plan and in the National Planning Policy Framework. It will work proactively with applicants and key partners to seek solutions which mean that proposals secure development that improves the economic, social and environmental conditions in Bedford borough.
- The development of a spatial strategy is a vital component of the local plan. Achieving more genuinely sustainable development in delivering growth is the key policy thrust of the Plan. It is important to locate new development so that people can easily access the jobs, goods and services they want and need, by the most sustainable modes of travel.
- In response to the Council's vision and objectives a spatial strategy has been developed which seeks to determine the appropriate distribution of development during the Plan period. The strategy must meet the objectively assessed need for housing identified in the Strategic Housing Market Assessment update and addendum (August 2018) of 14,550 homes in the period 2015-30. It must also provide for employment needs and the potential for an additional 6,900 jobs over the same time period. The Plan strategy explains where homes and jobs will be delivered through new allocations and provides the framework for the determination of planning applications which come forward on unallocated sites.

6.6 Policy 3S provides the overarching strategic framework for ensuring that the local plan delivers sufficient new development in sustainable locations to meet identified needs. It supports the overall provision of new homes and jobs to meet the assessed needs of the borough up to 2030 along with supporting infrastructure and services.

Policy 3S – Spatial strategy

To deliver sustainable development and growth that enhances the vitality of the borough's urban and rural communities, all new development will be required to contribute towards achieving the stated objectives and policies of this plan through:

- i. Maintaining and enhancing Bedford town centre as the preferred location for retail, leisure, visitor economy and office development.
- ii. Establishing vibrant new areas for urban living in Bedford's urban core on land south of the river, Greyfriars, Bedford station and Ford End Road.
- iii. Building on and expanding the town's employment base with a focus on strategic locations related to the primary road network in the context of increasing east-west connectivity through road and rail improvements.
- iv. The completion of Wixams new settlement and strategic urban and village extensions to the west of Bedford, at Wootton, Stewartby and Shortstown.
- v. A strategic village expansion utilising brownfield land at Stewartby.
- vi. Strategic residential development in key service centres in association with expanded education provision where necessary.
- vii. Limited development in rural service centres in line with existing and potential capacity of infrastructure and services.
- viii. Safeguarding the intrinsic character of the countryside and the environment and biodiversity within it (to fulfil the requirements of European directives) through the careful management of development to meet local needs whilst supporting the rural economy.
- ix. Delivering the majority of rural growth through neighbourhood plans.
- 6.7 Existing planning permissions for residential development, together with previously allocated commitments and an allowance for windfall mean that the local plan needs to allocate growth to provide a minimum 3,169 new dwellings in order to ensure that the objectively assessed need for housing of 14,550 homes in the period 2015-30 will be met.
- The local plan's development strategy starts with an examination of the capacity of the urban area to absorb development and then consideration of land adjoining the urban area. The opportunity provided by the large brownfield site at the former Stewartby brickworks is then considered before seeking development opportunities in the rural area.
- 6.9 The Bedford and Kempston urban area is the most accessible location in the borough, where most facilities and services are located and the existing population is concentrated. Within the urban area much of the remaining undeveloped land is valued as open space,

providing leisure, recreation and amenity land which is an essential and irreplaceable part of the character of the town. Nevertheless a number of opportunities for regeneration have been identified in the local plan which can contribute to the creation of a vibrant and modern town whilst preserving established character. The opportunity for extensions to the urban area has also been examined in locations where they do not impinge on gaps between the current urban edge and nearby settlements. There is significant capacity for new residential development in the urban area. Not only will this deliver the regeneration of key underused urban sites it will also provide for the renaissance of sustainable urban living.

- 6.10 In respect of other uses the Allocations chapter contains policies supporting the development of key sites for high quality retail uses within Bedford town centre. The borough already has a good supply of available 'B' use class employment land and as a result there is no strategic need to allocate additional employment land at this time.
- 6.11 A new focus for strategic growth that will extend beyond the period covered by this local plan is the opportunity provided by the large brownfield site at the former Stewartby brickworks. Re-using previously developed sites is encouraged in Government guidance and is an effective way of dealing with unsightly or polluted land.
- 6.12 In order to distinguish between where policies relevant to the countryside and policies relevant to the urban area and other settlements apply, an urban area boundary and settlement policy areas are defined. The principles followed to determine these boundaries are set out in the Allocations & Designations Local Plan 2013, chapters 13 and 15.
- 6.13 The character of the rural parts of the borough is not uniform and is made up of different types of settlement, agricultural land, woodland and areas of water; it includes a variety of economic activity. It is home to about a third of the borough's population and maintaining the viability of rural settlements is an important aim of the local plan. In determining the location of development, the local plan identifies:
- 6.14 Key service centres, which contain a good range of services and are well connected to larger town centres by regular public transport. They provide a strong service role for the local community and surrounding area. The following have been designated as key service centres:
 - Bromham
 - Clapham
 - Great Barford
 - Sharnbrook
 - Shortstown
 - Wilstead
 - Wixams
 - Wootton

- Rural services centres, which have fewer facilities and provide a more localised convenience and service role to meet day to day needs of residents and businesses in the rural areas. The following have been designated as rural service centres:
 - Carlton
 - Harrold
 - Milton Ernest
 - Oakley
 - Roxton
 - Stewartby
 - Turvey
 - Willington
- 6.16 In addition there are numerous small and often dispersed settlements. The level of services and facilities of these settlements varies significantly with the smallest having no service provision at all.
- 6.17 The development strategy of the local plan considers that development in the rural parts of the borough should be at a scale that takes account of existing commitments and infrastructure capacity / potential infrastructure capacity. Growth in the key service centres will provide primarily new homes but also services for the local community. Growth in the rural service centres will be more limited to help support local services. Some development may also be appropriate in the smaller settlements if needed and supported by the community.

Policy 4S – Amount and distribution of housing development

A minimum of 3,169 new dwellings will be allocated and distributed as follows:

- i. Bedford urban area: 2,647 dwellings (of which 1,900 dwellings will be delivered by 2030)
- ii. Urban extensions: 210 dwellings
- iii. Stewartby strategic brownfield allocation: 1,000 dwellings (of which 100 dwellings will be delivered by 2030)
- iv. Key service centres: 2,000 dwellingsv. Rural service centres: 260 dwellings

In the settlements listed below, it will be necessary to identify sites to meet the following levels of development, generally in and around defined Settlement Policy Area boundaries. Other than in Roxton, all sites will be allocated in Neighbourhood Development Plans. In rural service centres allocations may exceed 50 dwellings where specific local justification is set out in Neighbourhood Plans demonstrating that it

would be appropriate in terms of the scale, structure, form and character of the settlement and the capacity of local infrastructure.

- vi. Bromham 500 homes
- vii. Clapham 500 homes
- viii. Great Barford 500 homes
- ix. Sharnbrook 500 homes
- x. Carlton 25-50 homes
- xi. Harrold 25-50 homes
- xii. Milton Ernest 25-50 homes
- xiii. Oakley 25-50 homes
- xiv. Roxton 25-50 homes (see Policy 27)
- xv. Turvey 25-50 homes
- xvi. Willington 25-50 homes

The Council will support the relevant local council and other representatives from local communities to identify the most appropriate means of meeting this requirement through their Neighbourhood Development Plans and rural exceptions schemes.

The delivery of housing which meets the requirements of this policy will be monitored annually by the Council to ensure that the housing requirement is met. The Council reserves the right to identify opportunities to address any shortfall through the development plan process. With the exception of Roxton in the settlements named above, if a Neighbourhood Development Plan or Neighbourhood Development Order (Regulation 16) has not been submitted to the Council by October 2020*, the Council will allocate additional sites.

*or 12 months after the date of adoption of the local plan, whichever is the later.

Development in rural areas

6.18 In considering the location of development in rural areas, the distinction between settlements and areas of countryside is established by defining Settlement Policy Areas. The aim of the local plan is to direct development to within the defined Settlement Policy Area boundaries and specific site allocations. Within the countryside it is the intention to maintain the existing open nature, prevent the coalescence of settlements and resist the encroachment of development into the countryside. The countryside is therefore subject to a more restrictive policy.

Settlement Policy Areas definition

Settlement Policy Areas are defined for villages with a built-up character.

The Settlement Policy Area boundary encloses the main built-up part of the village but excludes subordinate built-up areas that are detached from the main built-up area, more loosely knit development associated with the village or undeveloped areas surrounding the village. The principles used to define Settlement Policy Area boundaries are set out in the Allocations and Designations Local Plan. The boundaries are shown on the Policies Map.

Settlement Policy Areas are not defined where settlements do not have a built-up character, only comprise more loosely knit development or where the built-up area contains fewer than 40 dwellings as a single grouping.

The following settlements have a Settlement Policy Area:

- Bletsoe
- Bromham
- Cardington
- Carlton
- Clapham
- Colmworth
- Cople
- Upper Dean
- Cotton End
- Shortstown
- Felmersham
- Great Barford
- Harrold
- Souldrop
- Little Staughton
- Yelden
- Milton Ernest
- Oakley
- Odell

- Pavenham
- Swineshead
- Podington
- Ravensden Church End
- Renhold Salph End
- Renhold Green End
- Riseley
- Roxton
- Sharnbrook
- Stagsden
- Stevington
- Stewartby
- Thurleigh
- Turvey
- Wilden
- Willington
- Wilstead
- Wixams
- Wootton
- Wymington

Policy 5S - Development in villages with a Settlement Policy Area

Within Settlement Policy Area boundaries, development or redevelopment will be acceptable in principle provided that it is consistent with the other policies of the development plan.

The local plan recognises that the rural areas include a wide range of settlements which vary in size and function. Although many of them do not have a defined Settlement Policy Area because they do not meet the above definition, some of them nevertheless have a recognisable built form. These are identified as Small Settlements where they meet the definition set out below. The local plan

considers that some modest development may be appropriate in such locations to help maintain the social and economic viability of these settlements provided that it is consistent with other policies in the development plan.

6.20 It is recognised that opportunities for development within the built-up areas of Small Settlements are likely to be very limited. The nature of Small Settlements means that modest development proposals that elsewhere might be supported, would potentially have unacceptable impacts. For this reason all development proposals will be carefully considered in terms of their impact on the character of the settlement.

Small Settlements definition

Small Settlements are settlements that do not have a defined Settlement Policy Area but nevertheless do have a definite built form. Small Settlements comprise a distinct group of buildings and their immediate surroundings that include 30 or more dwellings.

The built form of a Small Settlement excludes:

- individual buildings and groups of dispersed or intermittent buildings that are clearly detached from the continuous built form of the settlement;
- gardens, paddocks and other undeveloped land in the curtilage of buildings on the edge of the settlement where the land relates more
 to the surrounding countryside than to the built form of the settlement;
- agricultural buildings and associated land on the edge of the settlement;
- outdoor sports and recreation facilities and other formal open spaces on the edge of the settlement.

The following places are defined as Small Settlements:

- Kempston Box End
- Kempston Gibraltar Corner
- Kempston Wood End
- Keysoe including Brook End
- Keysoe Row
- Pertenhall Wood End
- Radwell
- Ravensden crossroads
- · Renhold Church End and Renhold Top End
- Sharnbrook Coffle End

- Turvey Station End
- Wyboston excluding Land Settlement Association Area

Small Settlements may have more than one area of definite built form.

The settlements that qualify as Small Settlements may change during the life of the plan as a result of development.

Policy 6 - Development in Small Settlements

Within the built form of Small Settlements development will be supported where the proposal contributes positively to the character of the settlement and is appropriate to the structure, form, character and size of the settlement as a whole.

- 6.21 Places with a scattered development form, comprising no reasonably substantial definable core are considered to form part of the countryside. Nevertheless, it is important that overly restrictive policies do not prevent the borough's rural businesses and smaller communities from thriving. A balance therefore needs to be struck between supporting a thriving rural economy and providing opportunities for communities to achieve local development aspirations, whilst protecting and where appropriate enhancing the natural and historic environment, the character and appearance of existing settlements and the surrounding countryside.
- 6.22 Policy 7 incorporates sufficient flexibility to support the provision of new homes where they will enhance or maintain the vitality of rural communities and meet identified needs. The policy will prevent isolated homes in the countryside

Policy 7S - Development in the countryside

Development outside defined Settlement Policy Areas and the built form of Small Settlements will be permitted if it is appropriate in the countryside in accordance with:

- i. Policy 65 Reuse of rural buildings in the countryside
- ii. Policy 66 The replacement and extension of dwellings in the countryside.
- iii. Policy 67 Affordable housing to meet local needs in the rural area.
- iv. Policy 68 Accommodation for rural workers.
- v. Neighbourhood Development Plans which have been 'made' by Bedford Borough Council.

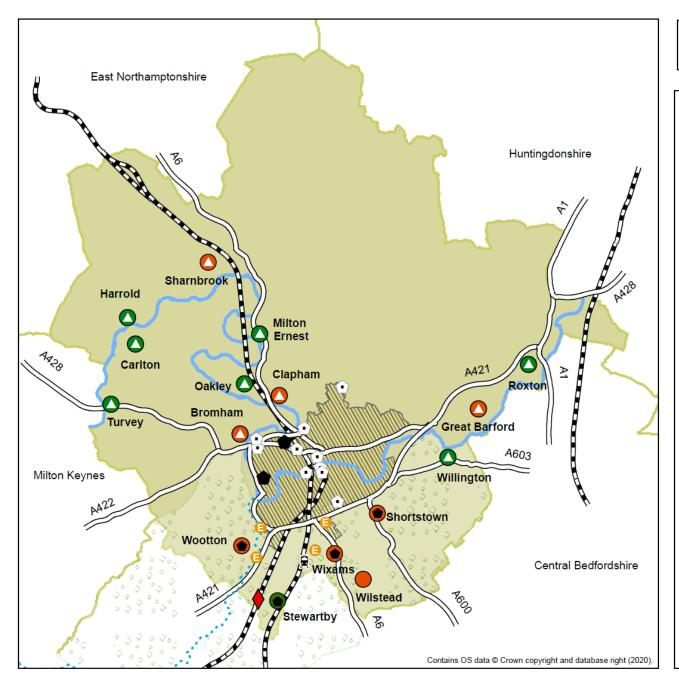
In addition, exceptionally development proposals will be supported on sites that are well-related to a defined Settlement Policy Area, Small

Settlements or the built form of other settlements where it can be demonstrated that:

- vi. It responds to an identified community need; and
- vii. There is identifiable community support and it is made or supported by the parish council or, where there is no parish council, another properly constituted body which fully represents the local community; and
- viii. Its scale is appropriate to serve local needs or to support local facilities; and
- ix. The development contributes positively to the character of the settlement and the scheme is appropriate to the structure, form, character and size of the settlement.
- x. Where a community building is being provided, users of the proposed development can safely travel to and from it by sustainable modes and it is viable in the long term, ensuring its retention as a community asset.

All development in the countryside must:

- xi. Recognise the intrinsic character and beauty of the countryside; and
- xii. Not give rise to other impacts that would adversely affect the use and enjoyment of the countryside by others; and
- xiii. Not give rise to other impacts that would have a significant adverse effect on the environment, biodiversity or designated Natura 2000 sites.



Bedford Borough Council Local Plan 2030 - Key Diagram



Strategic Housing Commitment -

Housing Allocation - Urban Area

Strategic Housing Commitment

and Edge of Urban area >25

Key Service Centre

Strategic Employment

dwellings

Commitment

7. Allocations

Bedford town centre

- 7.1 In preparing this local plan the Council has asked the public about the issues facing Bedford town centre. A wide range of comments have been made and these can be grouped into the following areas.
 - Increasing the variety of uses in the town centre retail, leisure, culture, residential, employment, education, community.
 - Making the most of Bedford's distinctive strengths river frontage, independent retailers, heritage assets, markets.
 - High quality active ground floor uses, such as eating or drinking or specialist retail uses that contributes to making provision for modern shopping needs.
 - Improving access buses, pedestrianisation cycling, walking routes, car parking convenience and availability, and traffic reduction.
 - Improving visual appearance heritage, gateways, spaces, buildings, High Street.
 - Greater policy flexibility.
 - Business rates / ownership of property issues.
 - Bedford High Street halting the decline in retail importance (an increase in cafés, hot food takeaways, pubs and nightclubs).
 Narrow pavements and through-traffic make the area unattractive to pedestrians.
- 7.2 Significant investment in recent years has been aimed at addressing some of these issues. For example:
 - Riverside Bedford redevelopment to provide a cinema, hotel, flats, restaurants and bridge over the river.
 - Bus station improved facilities for passengers, together with new public toilets, improved car park, new shopfronts and landscaping.
 - Castle Quay and The Higgins new flats, shops, restaurants and museum / art gallery refurbishment.
 - High Street improvements Townscape Heritage Initiative programme to facilitate repairs to buildings and reinstatement of traditional shopfronts, bringing vacant upper floorspace back into productive use.
 - Car park improvements and new surface car parks at Greyfriars and Prebend Street.
 - Markets initiative and improvements.
- 7.3 The local plan's vision for Bedford town centre, set out in chapter 3, can be summarised as: "recreating the traditional heart of the town and maximising its townscape and heritage quality, making it a multi-functional destination for people of all ages at all times." How we

can get there is guided by the following objective: "Create a distinctive, attractive and multi-functional town centre for the future with a particularly strong focus on leisure and visitor economy activities".

- Achieving the vision and objective involves action across the Council and a wide variety of other stakeholders beyond the scope of this local plan. Other initiatives that affect the town centre include:
 - Public Realm Framework improvements sets out the Council's long-term proposals for town centre public realm improvements, including making the High St, St Paul's Square and Midland Road more pedestrian friendly.
 - The One Public Estate (OPE) Transforming Bedfordshire programme the programme aims to encourage owners of public sector assets to work together to make better use of their combined assets. The aim of this is to create economic growth; establish more integrated and customer-focussed services; generate capital receipts; and reduce running costs; identifying areas in and around Bedford town centre that might be suitable for redevelopment.
 - Harpur Shopping Centre Investment a project to increase the retail footprint and re-configuration of existing unit sizes and layouts to attract larger retailers and improve tenant mix.
 - The Council has published a masterplan for the sites in and around the town centre. The masterplan contained in two documents, Bedford Central town masterplan report and Bedford Ford End Road masterplan report, will be taken into account in determining planning applications.
- 7.5 These follow on from successfully completed schemes including Bedford High Street's Townscape Heritage Initiative and the Riverside Bedford development which has delivered a major waterfront scheme to the town, featuring a seven screen Vue cinema, 58 residential apartments, Premier Inn hotel, a large river-fronted public square and eight restaurants.
- 7.6 This section of the local plan is focussed on establishing up-to-date planning policy that responds to the issues facing Bedford town centre. It sets out a planning policy approach which recognises Bedford town centre as a destination of choice for a wide range of activities and not just shopping.
- 7.7 The extent of Bedford town centre is shown on the Policies Map. This encloses the area predominantly occupied by main town centre uses, which are defined in the Government's National Planning Policy Framework as: retail, office, leisure and entertainment facilities (including cinemas, restaurants, drive-through restaurants, bars and pubs, nightclubs, casinos, health and fitness centres, indoor bowling centres, bingo halls), and arts, culture and visitor economy (including theatres, museums, art galleries, concert halls, events, hotels and

conference facilities). A primary shopping area is also defined on the Policies Map, which encloses the area where retail activity is concentrated. In accordance with the National Planning Policy Framework and Policy 77S (Hierarchy of town centres) of this plan, the town centre is the area where main town centre uses are expected to locate as a preference. Retail uses are expected to locate as a preference within the primary shopping area.

Definition of town centre areas

The extent of Bedford town centre is shown on the Policies Map. This will be the primary focus for developments attracting a large number of people and for meeting retail, leisure, cultural, office and other needs appropriate to its role as a multi-functional town centre.

The primary shopping area is shown on the Policies Map. This is the area where town centre retail activity is concentrated and will be the main focus for new retail development (in addition to the potential directions of growth identified in paragraph 7.15 and on the Policies Map).

7.8 Paragraph 11.47 in the Economy chapter of the local plan gives further information about the amount of additional retail floorspace that can be supported in the borough over the Plan period.

Policy 8 - Key development sites in St Paul's Square, Bedford

The following sites in Bedford town centre identified on the Policies Map are allocated for development/refurbishment:

- i. Bank building site, St Paul's Square
- ii. Shire Hall, St Paul's Square (if it becomes available)

Key principles of development/refurbishment:

- iii. High quality active ground floor uses, such as eating and drinking or specialist retail uses that that contribute to the distinctiveness of the town centre and integrates well with the surrounding area.
- iv. The retention and refurbishment of the Grade II listed Shire Hall building and its reuse for appropriate town centre uses if it becomes available.
- v. Development of the Bank building site must create a signature building to complement the historic and riverside setting.
- vi. Pre-determination archaeological evaluation.
- vii. Development should protect, preserve or where opportunities arise enhance heritage assets and their setting, including:
 - Bedford Conservation Area
 - Grade II listed 1-4 St Paul's Square

- Grade I listed church of St Paul and grade I listed statue of John Howard, and
- Bedford Town Bridge scheduled monument and Bedford Castle scheduled monument.
- viii. A site specific flood risk assessment will be required to determine the developable area of the site. New development will be steered towards areas at least risk of flooding. Development classified as 'more vulnerable' in government guidance will not be permitted in flood zone 3a. Development must be in accordance with Policy 92.
- 7.9 Duckmill Lane is within the town centre and therefore has access to the many facilities located there. Close to the river, it falls within flood zone 2 and will therefore require a site specific flood risk assessment to demonstrate how any flood risk to the site itself and the surrounding area will be mitigated. Access will be provided from Duckmill Lane.

Policy 9 - Land at Duckmill Lane/Bedesman Lane, Bedford

Land at Duckmill Lane / Bedesman Lane, Bedford will be developed for residential use in the form of apartments. Key principles of development:

- i. A site specific flood risk assessment will be required to determine the developable area of the site. New development will be steered towards areas at least risk of flooding. Development must be in accordance with Policy 92.
- ii. Pre-determination archaeological evaluation.
- iii. Development should protect, preserve and where opportunities arise enhance heritage assets and their settings, including:
 - Bedford Conservation Area
 - Grade I listed church of St. Mary
 - Grade II listed 24 St. Mary's Street and 2-8 Cardington Road.
- iv. Assessment of the nature and extent of ground contamination and preparation of a remediation strategy for the site including methods of disposing of contaminated material, measures to prevent the pollution of surface and ground water, and provisions for future monitoring, to be approved by the Council.
- 7.10 The refocussing of the pedestrian access to the station in a southerly direction is the central feature of the station area proposal with the objective of creating a new area for residential, retail and office use looking towards Midland Road which is in turn a key gateway into the town. The town centre transport strategy has a particular focus on the public realm in these areas particularly the widening of pavements in the High Street and St Paul's Square. As Midland Road meets Greyfriars additional residential development with predominantly retail development at ground floor level as part of the primary shopping area is proposed. Consideration needs to be given to passenger volumes and the safe movement of people in and around the station.

Policy 10 - The station area, Ashburnham Road, Bedford

The station area will be developed for residential, office and retail uses. Key principles of development:

- i. Submission of a comprehensive planning brief and design code to be agreed with the Local Planning authority as part of the application process.
- ii. The creation of a new mixed use development area including offices, retail, residential and transport interchange.
- iii. A new station entrance and public square and the creation of improved linkages to Midland Road.
- iv. Re-provision of car and cycle parking including the potential for multi storey parking.
- v. Improvements to pedestrian access and public realm in Midland Road.
- vi. Provision of revised station access arrangements via Ashburnham Road with appropriate provision for bus, taxi/private hire vehicles, cycle and pedestrian access and drop-off/pick-up points.
- vii. Contributions to town centre wide highway infrastructure improvements.
- viii. Development should preserve and where opportunities arise enhance the setting of Bedford Conservation Area.

Policy 11 - Greyfriars, Bedford

Land at Greyfriars will be developed for residential and appropriate town centre uses. Key principles of development:

- i. A design code to be agreed with the Local Planning authority as part of the application process.
- ii. Residential development with a mixture of retail and other town centre uses limited to the ground floor fronting Midland Road and Greyfriars to create an active frontage.
- iii. Highway improvements to realign Greyfriars and replacement of the roundabout with a signalised junction.
- iv. Improved priority/ pedestrian space along Greyfriars that promotes walking and encourages connectivity between key locations across the town centre, including the bus and train stations.
- v. A new residential frontage to Priory Street.
- vi. Contributions to town centre wide highway infrastructure improvements where appropriate.
- vii. Pre-determination archaeological evaluation
- viii. A site specific flood risk assessment will be required to determine the developable area of the site. New development will be steered towards areas at least risk of flooding. Development must be in accordance with Policy 92.

- 7.11 The Land at Ford End Road is a substantial development site to the west of the town centre which is currently in a number of ownerships. As such it is essential that development is guided by a comprehensive development brief which ensures that should some parcels come forward independently they will not prejudice the overall aims of the brief. At the present time the Eagle Brewery occupies part of the site and the Plan does not rely on any housing contribution from the site in the period before 2030. The brief must therefore demonstrate how the early phases of development can coexist alongside the Brewery whilst setting out how a comprehensive vision can be achieved across the site in the longer term.
- 7.12 The development of the site will need to maximise the opportunity to create a new neighbourhood which is well connected to the railway station and the town centre and creates an extension to the town's high quality riverside environment and brings with it strategic open space for the enjoyment of new residents and borough residents in general through improved connections and better riverside access.

 The masterplan for this site makes reference to the landmark gasholders through the provision of a circular lake and parkland feature.
- 7.13 Critical to the overall brief which will emerge for the scheme is the fact that the housing concept must both deliver attractive modern urban living and either improvements to the transport networks or a form of development which will limit the impact on the network. This will to some degree depend on the outcome of the Council's Housing Infrastructure Fund bid which seeks to secure funding for a replacement Ford End Road bridge and the provision of the Prebend Street relief road. In addition, a western access to Bedford Midland station for the public and operational purposes should be constructed if site constraints permit.

Policy 12 - Land at Ford End Road, Bedford

Land at Ford End Road will be developed for residential, local retail, education and open space uses. Key principles of development:

- i. Submission of a comprehensive planning brief and a design code, to be agreed by the Council in partnership with relevant property owners detailing the distribution of uses taking full account of the noise environment relative to both the railway line and the brewery and phasing of development.
- ii. Mix of types and sizes of dwellings appropriate to its town centre setting.
- iii. Retail provision as an extension to the existing Ford End Road Local Centre of a scale to serve the needs of the local community and new residents in accordance with Policy 81.
- iv. Provision of strategic riverside open space linked to a network of open space within the development and measures to retain and enhance the biodiversity value of the area.
- v. Provision of a serviced site for a new two form entry primary school and pre-school, with capacity to accommodate a third form of entry and provision of additional secondary school capacity to be agreed by the Local Education Authority.
- vi. Assessment of the nature and extent of ground contamination and preparation of a remediation strategy for the site including methods of disposing of contaminated material, measures to prevent the pollution of surface and ground water, and provisions for

- future monitoring, to be approved by the Council.
- vii. Suitable accesses to adoptable standards for residential development and alternative vehicular access between Havelock Street and Ford End Road for the retained brewery uses.
- viii. Provision of streets through the site linking to existing highways network and improvements to Hurst Grove, Ford End Road and the Hurst Grove Bromham Road junction.
- ix. Provision of bus, pedestrian and cycle routes at appropriate locations throughout the development creating pedestrian and cycle connections with the Sustrans route 51, the town centre and railway station.
- x. Contributions to town centre wide highway infrastructure improvements.
- xi. A site specific flood risk assessment will be required to determine the developable area of the site. New development will be steered towards areas at least risk of flooding. Development classified as 'more vulnerable' in government guidance will not be permitted in flood zone 3a. Development must be in accordance with Policy 92.
- xii. Pre-determination archaeological evaluation and assessment of impact on historic environment, where necessary the recording and protection of any finds on site through design, layout and mitigation.
- 7.14 South of the river there are substantial tracts of land currently owned by public bodies including Bedford Borough Council, Network Rail, and the NHS as well as land in employment use including the current Danfoss employment site and other commercial activities. Kingsway and the Bedford Bletchley line are important transport routes which run through the area. Like the land at Ford End Road, this area needs to be guided by a comprehensive brief which would enable development to come forward in phases several of which may well be outside of the Plan period. The land at Borough Hall is identified separately as it has the potential to take the lead on the south side of the river providing riverside residential development and car parking to serve the retained council offices and the new residential development in the area. The location of St. John's station offers a real opportunity for sustainable travel to and from this part of the town.

Policy 13 - Land at Borough Hall, Bedford

Land at Borough Hall will be developed for residential and car park use. Key principles of development:

- i. A design code to be agreed with the Council as part of the application process.
- ii. Retention of the riverside and main Borough Hall buildings for office and other uses.
- iii. Redevelopment of the council suite building for residential development with active uses on the ground floor.
- iv. Provision of car parking at Prebend Street.
- v. Riverfront residential development.
- vi. Development opportunities should preserve or where opportunities arise enhance the setting of heritage assets including Bedford

Conservation Area.

vii. A site specific flood risk assessment will be required to determine the developable area of the site. New development will be steered towards areas at least risk of flooding. Development classified as 'more vulnerable' in government guidance will not be permitted in flood zone 3a. Development must be in accordance with Policy 92.

Policy 14 – Land south of the river, Bedford

Land south of the river will be developed for residential use and a mix of retail, business and community uses to support the new neighbourhood. Key principles of development:

- i. Submission of a comprehensive planning brief and a design code, to be agreed by the Council in consultation with relevant property owners detailing the distribution of uses to achieve high quality building design and finishes and a cohesive approach to scale and massing.
- ii. Mixed use development comprising primarily residential use and a mix of retail, business and community uses together with car parking at Britannia Road
- iii. Effective use of land through new build and redevelopment opportunities.
- iv. Design approach which delivers larger scale buildings and more continuous frontages on either side of Kingsway in order to create a greater sense of enclosure, sense of place and to increase the status of the street.
- v. Public realm improvements to make Kingsway a more attractive urban boulevard.
- vi. Improvements to pedestrian and cycle connections to the rest of the town centre and to St. John's Station, and contributions to passenger enhancements at St. John's Station e.g. real time information and benches.
- vii. Contributions to town centre wide highway infrastructure improvements.
- viii. Provision of serviced land for a new two form entry primary school and pre-school, with capacity to accommodate a third form of entry and provision of additional secondary school capacity to be agreed by the Local Education Authority.
- ix. Assessment of the nature and extent of ground contamination and preparation of a remediation strategy for the site including methods of disposing of contaminated material, measures to prevent the pollution of surface and ground water, and provisions for future monitoring, to be approved by the Council.
- x. Consideration of impacts on natural and historic environment to minimise harm and inclusion of mitigation measures where necessary. Development should protect, preserve and where opportunities arise enhance heritage assets and their setting, including:
 - Bedford Conservation Area
 - Grade I listed St. Mary's Church, Grade I listed St. John's Church, Grade II* listed St. John's Hospital
 - Grade II listed buildings along St. Mary's Street, Cardington Road and St. John's Street
 - Grade II listed 26 Cauldwell Street.

- xi. Pre-determination archaeological evaluation.
- xii. A site specific flood risk assessment will be required to determine the developable area of the site. New development will be steered towards areas at least risk of flooding. Development must be in accordance with Policy 92.

Town centre gateways

- 7.15 There are limited sites available in and around the town centre for further development, although it is expected that over the period covered by the local plan, further redevelopment opportunities may occur. These are most likely on the edge of the centre where areas may be relatively underused, lower density or of lower quality. Potential directions for growth include:
 - East along Mill Street.
 - North along Harpur Street
 - The Broadway / Tavistock Street
 - West along Midland Road, and
 - South along St John's Street.
- 7.16 These are also the main routes into the town centre and are important gateways as they give many visitors their first impression of the town centre. These areas give opportunities for redevelopment or refurbishment of buildings that can improve the appearance of the gateways and provide additional space for appropriate uses.
- 7.17 Within Mill Street, Harpur Street (north), The Broadway / Tavistock Street, Midland Road (west) and St John's Street weight will be given to the following objectives
 - Improvements to the public realm.
 - Retaining active frontages at ground floor level which maintain the vitality of the street.
 - Reoccupation of upper floors.
 - Refurbishment and reinstatement of buildings and architectural features which contribute to the character and heritage of Bedford.
 - Selective redevelopment to provide retail, food and drink, office, community, educational and residential uses as appropriate.
- 7.18 The Economy chapter of the local plan considers the changes that are occurring in the way people shop and other retail trends. In response to these changes, it is important to adopt a flexible approach to planning policy. The local plan encourages a broad range of uses, which include traditional retailing, so that the town centre is reinvigorated and activity increased. Nevertheless it is important to

retain a core of retail activity as the main attraction and purpose of the town centre. By maintaining a consolidated cluster of good quality shops this will ensure that there is a successful, efficient focus for retailing in the town centre. Surrounding this core, a more mixed area of shops, cafés, restaurants, service and other uses can be encouraged. This will ensure that vacancies are kept to a minimum, enhance the attractiveness of the town centre and encourage more people to visit.

- 7.19 Within the primary shopping area of the town centre, Government guidance in the National Planning Policy Framework requires local plans to define primary shopping frontages, where there is a high proportion of retail uses; and secondary shopping frontages, where there are greater opportunities for a diversity of uses. Policy 15 and the Policies Map define a limited area of primary shopping frontage which will be retained primarily for Class A1 retail uses. In the secondary shopping frontages a range of uses that contribute to the vitality, viability and diversity of the town centre are encouraged. Uses such as retail, food and drink, office, community and education are all appropriate, although it is important to avoid a concentration of similar uses which might have a cumulative impact on such things as environmental quality, amenity or parking, or would increase the risk of anti-social behaviour. Residential use should primarily be above ground floor level because of the importance of maintaining active frontages at street level.
- 7.20 Primary and secondary shopping frontages are shown on the Policies Map.

Policy 15 - Town centre uses

Within the primary shopping frontages proposals for new Class A1 retail use will generally be supported. Changes of use from Class A1 to other uses at ground floor level will not be supported.

Within the secondary shopping frontages a range of uses will be supported provided that:

- i. They contribute to the vitality, viability and diversity of the town centre, and;
- ii. They avoid the concentration of similar uses whose cumulative impact would be to the detriment of environmental quality, amenity or parking, or would increase the risk of anti-social behaviour.

Acceptable uses within secondary shopping frontages are likely to include: retail, food and drink, office, community and educational uses (subject to addressing any harmful impacts).

Residential use will be supported above ground floor level throughout the town centre, provided that the use would have safe and convenient access and would not inhibit the functioning of the ground floor use.

- 7.21 In Bedford High Street a high proportion of units are occupied by Class A3, A4, A5 and nightclub uses. This concentration affects the environmental quality of the area and could increase the risk of anti-social behaviour and disturbance to residents (particularly in the evenings) as many of these uses remain open until the early hours. Given the central location of the High Street in the town centre, its visual prominence and historical significance, Policy 16 prevents any further changes of use to class A3, A4, A5 and nightclub uses.
- 7.22 The historic importance of the High Street means that it contains a large number of attractive and historic buildings. The Council is committed to improving the High Street environment and has supported the Townscape Heritage Initiative programme to facilitate repairs to buildings and reinstatement of traditional shop fronts, bringing upper floors back into productive use.

Policy 16 - Bedford High Street

In considering planning applications in Bedford High Street weight will be given to the following objectives:

- i. High quality and distinctive shop fronts and signage that has full regard to the architecture and heritage of the buildings.
- ii. Refurbishment of buildings which contribute positively to the character and heritage of Bedford.
- iii. Reoccupation of upper floors.
- iv. Improvements to the public realm.
- v. Reducing vehicular traffic.
- vi. Retaining active frontages at ground floor level which maintain the vitality of the street.
- vii. Avoiding the concentration of similar uses whose cumulative impact would be to the detriment of environmental quality, amenity or would increase the risk of anti-social behaviour.

Planning permission will not be granted for further changes of use at ground floor level to restaurants and cafés (class A3), drinking establishments (class A4), hot food takeaways (class A5) or nightclubs.

- 7.23 The Council will look for opportunities to facilitate further environmental improvements in Bedford High Street which could include reducing vehicular traffic and allowing the High Street to become more pedestrian and cycle friendly, thus making a more attractive environment for users.
- The River Great Ouse is a prime environmental asset within the town centre and needs to be better integrated with the main areas of activity. The recently completed Bedford Riverside leisure and retail development goes some way towards helping achieve this, helping to draw more people to the town centre. Its public spaces face onto the river and a new footbridge provides access to the south bank encouraging greater use of St Mary's Gardens and the area south of the river.

- 7.25 Further improvements could be made to make the riverside area in the town centre more attractive including:
 - improving surfacing and landscaping in pedestrian areas
 - enhancing pedestrian and cycle access
 - increasing recreational opportunities, particularly for children
 - introducing a greater level of commercial activity where appropriate.

Policy 17 - Riverside development

For land bordering the River Great Ouse in Bedford town centre weight will be given to the following objectives:

- i. Opportunities to create an active frontage to the river.
- ii. An increase in commercial use and other uses that increase the vitality of the area
- iii. Maintaining the positive character and heritage qualities of development sites.
- iv. Upgrade the quality of the public realm in terms of materials, surfacing and landscaping in pedestrian areas.
- **v.** Maintaining and enhancing pedestrian and cycle access to the river and between the centre and the river corridor to ensure continuity of riverside routes.

Bedford urban development areas

- As the most sustainable location in the borough, the urban area is the preferred location for future development. Bedford, Kempston and its immediate surrounding area has the highest number of shops, employment opportunities and other services in the borough. Over the last ten years, major sites such as the Wixams, Great Denham and West of Kempston have been developed, providing a large number of new homes. The strategy is to continue to focus growth in this area as much as possible. It should be noted that capacity in the urban area is becoming increasingly constrained due to the large amount of development that has already taken place.
- 7.27 It is important to consider the impact that the allocation of further sites in the urban area will have on the existing infrastructure and the need to deliver the necessary infrastructure upgrades to support growth. The following sites will help deliver the housing need for the borough.

Land at Gold Lane, Biddenham

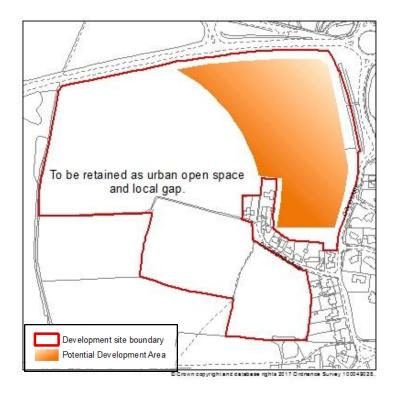
7.28 Currently agricultural land and in close proximity to the Biddenham conservation area and a number of listed buildings, Land at Gold Lane Biddenham is in a prominent location which provides the opportunity to achieve a high quality gateway development respecting the transition between the countryside and the urban area. Due to the topography of the site development will need to be sensitive to the distant views and potential impacts on local heritage.

Policy 18 - Land at Gold Lane, Biddenham

Land at Gold Lane, Biddenham will be developed for residential use for up to 160 dwellings as well as strategic open space. Key principles of development:

- i. Provision of a masterplan to accompany any planning application to ensure that the development is designed to reflect the site's important location and to preserve the setting of heritage assets;
- ii. Provision of a range of housing types and sizes;
- iii. Provision of a bus stop within 400m of the site on Deep Spinney / Gold Lane;
- iv. Provision of pedestrian and cycle routes at appropriate locations throughout the development;
- v. Provision of a pedestrian crossing on Bromham Road;
- vi. Provision of a Transport Assessment detailing the impact on surrounding highways and mitigation measures;
- vii. Assessment of impact on landscape and submission of a comprehensive landscape scheme;
- viii. Provision of open space to west of site to prevent coalescence with Bromham, retaining existing urban open space and gap designation;
- ix. Development should protect, preserve and where opportunities arise enhance heritage assets and their setting, including:
 - Biddenham Conservation Area and listed buildings within, particularly Grade I listed St. James Church, and grade II listed Manor Hospital;
 - Particular consideration should be paid to views of St. James Church;
- x. Pre-determination archaeological evaluation;
- xi. Contribution to the preservation/enhancement of Biddenham Village Pond and the habitats it provides;
- xii. Assessment of the nature and extent of ground contamination and preparation of a remediation strategy for the site including methods of disposing of contaminated material, measures to prevent the pollution of surface and ground water, and provisions for future monitoring, to be approved by the Council.

Figure 6 Gold Lane, Biddenham



Land at 329 Bedford Road, Kempston

7.29 The site is a small urban site with good accessibility to local facilities and public transport. Access improvements will be required as part of any development.

Policy 19 - Land at 329 Bedford Road, Kempston

Land at 329 Bedford Road will be developed for residential use with housing types and sizes appropriate to the site.

Land at Mowbray Road, Bedford

7.30 Located in the south east of the urban area, this site currently provides sports pitches and open space. The development of the site provides an opportunity to re-provide the sports pitches south of the brook for wider community use and also to provide footbridges for access. To help maintain the green aspect of the site, buffer planting and landscaping will be required to assimilate development into its surroundings. A flood risk assessment will be completed to determine and mitigate the effect of any development on the flood plain. A pre-determination archaeological evaluation will be required to evaluate the significance of the site and suitable provision will be made for the recording of any findings to contribute to the Historic Environment Record.

Policy 20 - Land at Mowbray Road, Bedford

Land at Mowbray Road will be developed for residential use. Key principles of development:

- i. Provision of a range of housing types and sizes;
- ii. Provision of a Transport Assessment detailing assessment of impact on surrounding highways and mitigation measures;
- iii. Improvements to the cycle path through site;
- iv. Pre-determination archaeological evaluation.
- v. Consideration of impacts on historic environment to minimise harm and inclusion of mitigation measures where necessary
- vi. Re-provision of sports pitches to the south of the brook in the grounds of the old school for community use. Provision will be for 2 adult and 1 junior pitch
- vii. Provision of footbridges to the re-located sports pitches to allow access from north and south;
- viii. Buffer planting and landscaping to assimilate the development into the surrounding landscape

Land north of Beverley Crescent, Bedford

Land to the north of Beverley Crescent offers the opportunity for residential use on the former playing fields site with access from King George Avenue. Access to the site from Beverley Crescent is only suitable for pedestrians and cyclists. The site also offers the opportunity to extend the existing Great Ouse Primary School should this be required.

Policy 21 - Land north of Beverley Crescent, Bedford

Land to the north of Beverley Crescent, Bedford will be developed for residential and, if required, education use. As part of any development a development brief shall be prepared which shall refer to the following key principles of development:

- i. Provision of a range of housing types and sizes;
- ii. Provision of a layout which takes full account of the noise environment in relation to the railway;
- iii. Provision of a suitable access to adoptable standards onto Bromham Road via a link from King George Avenue, with pedestrian and cycle access only from Beverley Crescent;
- iv. Pedestrian and cycle routes to be provided throughout the site and linking with existing networks;
- v. Provision of a Transport Assessment detailing assessment of impact on surrounding highways and identifying mitigation measures where required;
- vi. Retention of TPO trees and a comprehensive landscape scheme to provide a landscaped buffer to the rear of Beverley Crescent;
- vii. Pre-determination archaeological evaluation and assessment of impact on historic environment, where necessary the recording and protection of any finds on site through design, layout and mitigation.

Bedford urban extensions

Land at Lodge Hill, Bedford

7.32 Land at Lodge Hill, Bedford is allocated for residential development. Planning permission will be permitted for a design and layout that reflect the topography and landscape character of this setting, along with its siting within close proximity to a major highway junction. The site provides a transitionary development into the urban area of Bedford.

Policy 22 - Land at Lodge Hill, Bedford

Land identified on Clapham Road, Bedford at Lodge Hill will be developed for residential use. Key principles of development:

- i. Provision of a range of housing types and sizes.
- ii. A design code to be agreed with the Local Planning authority as part of the application process.
- iii. Provision of a high quality development offering a range of building heights to take advantage of the topography of the site.
- iv. Measures including a landscaping and tree planting scheme within the site and along site boundaries.
- v. Provision of a strategically designed and phased, Sustainable Urban Drainage Scheme to deal with all surface water from the development and arrangements for future maintenance.
- vi. Pre-determination archaeological evaluation.
- vii. Development should preserve or where opportunities arise enhance the setting of grade II listed Woodlands Lodge.

Land to the rear of Bromham Road

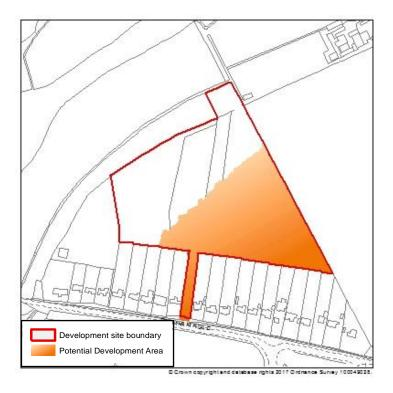
7.33 Land is allocated for residential development. Planning permission will be permitted for a design and layout that reflect the established spatial character and landscape character of this location.

Policy 23 – Land to the rear of Bromham Road, Biddenham

Land to the rear of Bromham Road, Biddenham will be developed for residential use to deliver housing. Key principles for development:

- i. Provision of a range of housing types and sizes.
- ii. Provision of a landscaping and tree planting scheme within the site and along site boundaries to reduce the impact of the development on wider views and in particular minimise impacts on heritage assets.
- iii. Provision of a strategically designed and phased Sustainable Urban Drainage Scheme to deal with all surface water from the development and arrangements for future maintenance. As part of the site is within the flood zone 2 and 3a, a flood risk assessment will be required as part of any planning application.
- iv. Provision of a pedestrian crossing and an extension to the footpath along the southern side of Bromham Road to provide safe access to the bus stop.
- v. Submission of a biodiversity report with appropriate mitigation and enhancements.
- vi. Provision of a heritage statement that addresses the impact of the development on designated and non-designated heritage assets.
- vii. Pre-determination archaeological evaluation.
- viii. A site specific flood risk assessment will be required to determine the developable area of the site. New development will be steered towards areas at least risk of flooding. Development classified as 'more vulnerable' in government guidance will not be permitted in flood zone 3a. Development must be in accordance with Policy 92.

Figure 7 Land to the Rear of Bromham Road, Biddenham



Land at Grazehill, Bedford

7.34 Land at Grazehill is allocated for residential development and an extension the north Brickhill country park. Access will be provided from the B660 Bedford Road to the north east of the site.

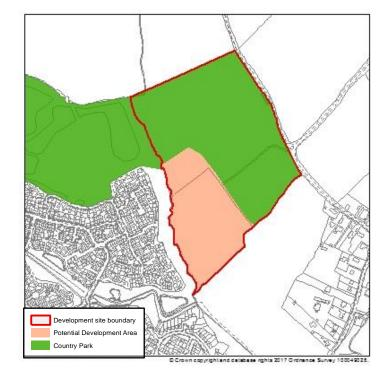
Policy 24 - Land at Grazehill, Bedford

Land at Grazehill will be developed for residential use and a country park. Key principles for development:

- i. A design code to be agreed with the local planning authority as part of the application process.
- ii. Provision of a range of housing types and sizes.
- iii. Provision of a footpath and pedestrian crossing on B660 Bedford Road to provide safe access to bus stops.

- iv. Provision of footpath and cycle links to integrate with neighbouring development at Woodlands Park.
- v. Transport assessment detailing impact on highways network and mitigation measures.
- vi. Consideration of impacts on historic environment to minimise harm and inclusion of mitigation measures where necessary.
- vii. Site specific flood risk assessment to determine effects of development on adjacent flood plain and any mitigation measures required.
- viii. Provision of an extension to the north of Brickhill Country Park.
- ix. Buffer planting and landscaping to assimilate the development into the surrounding landscape.
- x. A site specific flood risk assessment will be required to determine the developable area of the site. New development will be steered towards areas at least risk of flooding. Development must be in accordance with Policy 92.

Figure 8 Land at Grazehill, Bedford



Brownfield site former Stewartby brickworks

7.35 Since the Stewartby brickworks closed in 2008 it has been recognised as representing a substantial re-development opportunity, being a brownfield site of about 55 hectares which is highly accessible with close links to Stewartby rail station (served by the Bedford to Bletchley line) and close to the A421. The site represents an important reminder of the heritage of the Marston Vale brickmaking industry whilst the Government encourages the effective re-use of previously developed (brownfield) land provided that it is not of high environmental value. The Council wants to make the best use of this opportunity, while accepting that the site contains heritage assets which development options will need to take into account. Reuse of the site would require remediation works and infrastructure improvements. Both the Council and Network Rail are committed to working together to agree safety improvements to crossing points within and adjoining the site.

Policy 25 - Former Stewartby Brickworks

Brownfield land at the former Stewartby Brickworks site will be comprehensively re-developed for a mix of residential, employment and community uses. As a result of its history this is a complex site and a site-wide development brief must be prepared to guide the detailed design and land budget before a full or reserved matters planning application is submitted. This is because more work needs to be done before the development principles of a suitable scheme can be established.

Issues that the development brief should address include:

- i. An appropriate and balanced mix of land uses given on and off site constraints and opportunities.
- ii. Proposals should seek to ensure that any significant adverse impacts on proposed developments can be mitigated and the efficient operation of existing adjacent waste management uses would not be prejudiced.
- iii. The optimum means of linking east and west development areas on either side of the railway line and related issues associated with the existing railway infrastructure including the on-site level crossing.
- iv. The need for enhancements to the existing railway station environment including accessibility, provision of facilities and security.
- v. The protection, and where opportunities arise, enhancement of heritage assets and their settings (such as the kilns and chimneys) and opportunities to reflect the site's history within the development.
- vi. Contamination. A contamination report will be needed and remediation proposals identified.
- vii. Ground conditions and potential for ground heave and implications on building and foundation design.
- viii. Noise. A noise report should guide the location and design of uses on the site and establish any required mitigation measures.
- ix. The relationship between new development at the former brickworks site and the Stewartby village community.
- x. The location of vehicular access into the site, access/movement within the site and traffic impact on the wider network.
- xi. Off-site mitigation measures to deal with traffic impact issues.

- xii. Green infrastructure in its widest sense, including pedestrian and cycle access within and beyond the site including links to Stewartby village and wider foot and cycle networks.
- xiii. A public transport strategy.
- xiv. An appropriate location for a new primary school and pre-school to serve the site.
- xv. The impact of proposed development on the wider landscape including the requirement to contribute to the objectives of the Forest of Marston Vale.
- xvi. A building design approach reflecting the local and historic context of the site.
- xvii. Provision of a comprehensive heritage interpretation scheme setting out, as a minimum, the history of the brickworks and technical aspects of the industry of particular interest. This should draw upon all available archive sources.
- xviii. A site specific flood risk assessment will be needed and mitigation required for all sources of flood risk, including from the nearby reservoir. Opportunities to reduce surface water run-off and flood risk on and off site should be identified.

This is not intended to be a comprehensive check-list. Other policies in this plan will also be relevant to any planning application and should be taken into consideration in the preparation of the development brief.

Housing opportunity sites

- 7.36 In past local plans the Council has identified 'Opportunity Sites'. These are sites that are in locations suitable for development, usually the urban area, but where specific technical issues prevent positive allocations being made. The reason for identifying them has been to promote their availability and invite the development industry to work with us to find ways of addressing the sites' constraints.
- 7.37 Through work on the Local Plan 2030 the Council has been able to resolve many of those technical matters and most of the former opportunity sites are either an allocation in this plan or have planning permission and are counted as commitments. However, a small number of sites still have delivery problems but if these can be resolve, the sites will provide additional development capacity in the urban area. More information about opportunity sites is given in Appendix 7.

Policy 26 - Opportunity Sites

Within the urban area a number of opportunity sites have been identified that have redevelopment potential for housing development. These are described in Appendix 7. The Council will work with land owners and other interests to investigate such opportunities and bring them forward through the development management process.

New settlement opportunities for the future

During the preparation of this plan the Council has considered the merits of four new settlement proposals. Whilst none of these has been allocated in this plan, they may, together with other strategic scale proposals have potential for allocation in future plans. Land close to the junction of the A421 and the A1 has good accessibility to the strategic road network and proposals centred on Twinwoods and Thurleigh involve the re-use of previously developed land. Colworth has the potential to deliver a new railway station. Any future proposals for new settlements should create new places underpinned by a series of inter-related principles based on the Town and Country Planning Association's Garden City Principles, adapted for the specific Bedford borough context.

Housing allocations in the rural area

Key service centre allocations

- 7.39 The following key service centres are preparing neighbourhood plans and will allocate development sites to meet the growth requirements set out in the local plan strategy Policy 4S:
 - Bromham, Clapham, Great Barford, Sharnbrook.

Rural service centre allocations

- 7.40 The following rural service centres are preparing neighbourhood plans and will allocate development sites to meet the growth requirements set out in the local plan strategy Policy 4S:
 - Carlton, Harrold, Milton Ernest, Oakley, Turvey and Willington.
 - Roxton parish is undertaking the preparation of a neighbourhood plan but will not be allocating development sites.

Policy 27 - Land north of School Lane, Roxton

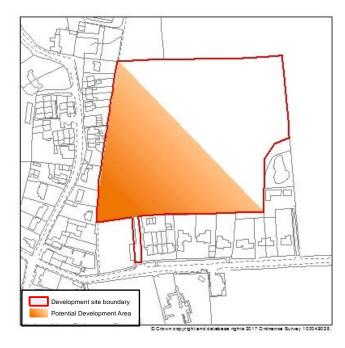
Land north of School Lane is allocated for housing development. Key development principles include:

- i. Provision of a range of housing types and sizes.
- ii. Development should protect, preserve and where opportunities arise enhance heritage assets and their setting, including:
 - Roxton Conservation Area
 - Grade II* listed St Mary Magdalen Church
 - Grade II listed College Farmhouse, grade II listed 14 High Street and grade II listed Church Farmhouse, Roxton.

Measures to avoid, reduce or mitigate impacts from development upon heritage assets should include:

- Sensitive design to preserve and where possible, enhance the setting of the conservation area; and
- Careful consideration of the views of the church.
- iii. Pre-determination archaeological evaluation.
- iv. Provision of a suitable access to adoptable standards.
- v. Provision of a Transport Statement.
- vi. Provision of highway improvements to School Lane and the School Lane junction with High Street.
- vii. Any other highway mitigation works as informed by modelling outputs.

Figure 10 Land North of School Lane, Roxton



8. Place making

Our quality of living is affected to a great extent by our surroundings. This can also influence levels of crime, health, inclusion, community cohesion and wellbeing. Development should add to what is locally distinctive or help to create a new sense of place where this is needed. This local plan seeks to ensure that development creates attractive places, enhancing heritage assets, townscape characteristics and local distinctiveness.

Policy 28S - Place making

Development will be expected to contribute to good place-making. This will be achieved by requiring development proposals:

- i. To be of a high quality in terms of design and to promote local distinctiveness, and
- ii. To have a positive relationship with the surrounding area, integrating well with and complementing the character of the area in which the development is located, and
- iii. To contribute to provision of green infrastructure, and
- iv. To enhance the landscape, and
- v. To take a proactive approach to sustaining and where appropriate enhancing the historic environment, and
- vi. To avoid adverse impacts on biodiversity and geodiversity assets including, but not limited to, the Natura 2000 sites outside Bedford borough listed in the Habitats Regulations Assessment (Appendix 1) and
- vii. To respond to the unique character and importance of the River Great Ouse and its setting, and
- viii. To include appropriate landscaping, and
- ix. To contribute to the creation of the Forest of Marston Vale (when within or close to the Forest of Marston Vale area).

Design quality and principles

8.2 Government guidance in the National Planning Policy Framework identifies good design as a key aspect of sustainable development and explains that it is indivisible from good planning. Good design helps to create distinctive places where people feel welcome and want to live, work and relax. It includes both how a place looks and how it works, and supports the health and wellbeing of everyone affected by a development. Successful place-making requires an understanding and respect for the area's unique built, natural, cultural and socio-economic context.

- 8.3 Good design ensures that buildings can be easily accessed by everybody and incorporates the specific needs of wheelchair users and people with young children. Good design also has a role to play in planning out crime and enhancing community safety. Functional needs, such as bin storage, car and cycle parking should be designed in from the start.
- 8.4 The Council produces a range of guidance documents that relate to and inform different aspects of design in the borough. These include:
 - Sustainable Drainage System SPD 2018
 - Parking Standards for Sustainable Communities SPD 2014
 - Open Space SPD 2013
 - A Strategy for Bedford High Street 2010
 - Climate Change and Pollution SPD 2008
 - Shopfronts and Advertisements in Conservation Areas SPD 2005
 - Mobility Housing SPD 2002
 - Achieving Quality in Residential Layouts SPG 1997
 - Residential Extensions, New Dwellings and Small Infill Developments SPG 2000
- 8.5 Further documents include Elstow Conservation Area Appraisal, Bedford Conservation Area Appraisal, Bedford Conservation Area Maintenance and Repair Guide (see also paragraph 8.55) and various development briefs for specific sites.
- 8.6 Developers should have regard to these, and any future reviews or guidance documents when considering development in the borough.
- 8.7 The Council is committed to achieving high quality design in all new development and where appropriate, will work with developers to prepare development briefs and design guidance for major development sites allocated in this local plan. These will set out the principles of design with which new development will be expected to comply. Updated design guidance to guide the development of small residential sites, infill development and extensions will also be produced, together with new guidance for the design of shopfronts. Preparation of new and updated design guidance will appear in the Local Development Scheme.
- 8.8 Policy 29 is primarily concerned with development and its users but it should be read in conjunction with Policies 30-33 (Impact of development design impacts, access impacts, disturbance and pollution and infrastructure impacts).

Policy 29 - Design quality and principles

All new development should:

- i. Be of the highest design quality and contribute positively to the area's character and identity, and
- ii. Respect the context within which it will sit and the opportunities to enhance the character and quality of the area and local

- distinctiveness, and
- iii. Protect and where appropriate, enhance heritage assets and their settings and successfully integrate with the historic environment and character, and
- iv. Have particular regard to the environment and biodiversity within it and ensure there are no significant effects on Natura 2000 sites (notably Portholme (SAC), The Ouse Washes (SAC/ SPA, Ramsar), Eversden and Wimpole Woods (SAC), Upper River Nene Gravel Pits (SPA/Ramsar)) designated species or habitats, and
- v. Promote accessibility and permeability for all by creating safe and welcoming places that connect with each other, and
- vi. Promote a sense of place to include attractive streets squares and other public spaces with a defined sense of enclosure, with multifunctional green spaces and corridors, and
- vii. Incorporate measures to promote community safety ensuring that private and public amenity spaces are clearly defined and are designed to be inclusive, useable safe and enjoyable, and
- viii. Integrate functional needs such as refuse / recycling storage and collection points, car and cycle parking.

Proposals meeting the following criteria will be expected to be guided by a design code to be agreed with the local planning authority as part of the application process:

- i. Proposals for residential developments of 200 dwellings or more.
- ii. Proposals for residential developments of 50 dwellings or more in areas with a historic urban form or where the landscape interface with the built form is of importance.
- iii. Other large scale developments.

The need for a design code should be discussed with the Council pre-application.

The impact of development

- A key role of the planning system is to ensure that new development has a positive relationship with its surrounding area and that adequate levels of amenity will be enjoyed by future occupiers or users of the proposed development. Careful design, layout, orientation and landscaping are essential to ensure that proposals have a positive impact on others. Particular considerations include:
 - design and layout, including how the development relates to the surrounding area;
 - traffic generated by the development (including freight), access arrangements and parking;
 - noise, odour, obtrusive light and other emissions;

- the impact on the existing tranquillity of the site and surrounding area;
- overlooking, crime and community safety; waste storage and collection;
- capacity of existing infrastructure, such as utilities, schools, health and community facilities.
- 8.10 Policies 30, 31, 32, and 33 set out the criteria that will be used to ensure that a proposal has a positive impact upon amenity.

Policy 30 – The impact of development - design impacts

Development proposals should take account of the principles of good design. Planning applications should give particular attention to all of the following considerations:

- i. The relationship of the development with the context in which it is placed, including overdevelopment; the contribution buildings will make to the townscape and landscape qualities of the area; and where appropriate, the extent to which local distinctiveness is reinforced or created.
- ii. The quality of the development in terms of scale, density, massing, height, materials and layout, including the provision of private space where appropriate.
- iii. The quality of the public spaces created by new buildings in terms of public safety, hard and soft landscaping, and how buildings interact with public space.

Developers will be required to implement or contribute towards measures to mitigate adverse impacts. Planning permission will not be granted where proposals fail to improve the character and quality of an area.

Policy 31 - The impact of development - access impacts

Development proposals should not have any significant adverse impact on access to the public highway. Planning applications should give particular attention to all of the following considerations:

- i. Highway capacity, parking provision, safety or general disturbance to the area.
- ii. The extent to which the development is served by, and makes provision for access by public transport, cyclists and pedestrians.
- iii. The suitability of access arrangements to and within the development for all members of the community, including: pedestrians, cyclists and people with disabilities.
- iv. The suitability of access arrangements to and within the development for service and emergency vehicles.

Developers will be required to implement or contribute towards measures to mitigate adverse impacts.

Policy 32 - The impact of development - disturbance and pollution impacts

Development proposals should ensure that they minimise and take account of the effects of pollution and disturbance. Planning applications should give particular attention to all of the following considerations:

- i. Noise, vibration, smell, harmful emissions, impact on water quality, light glare or other disturbance or pollution which is likely to be generated by the development.
- ii. The existing tranquillity of the area.
- iii. The suitability of the existing environment in relation to nuisance or pollution in the vicinity of the site.
- iv. Factors which might give rise to disturbance to neighbours and the surrounding community, including overlooking, crime and community safety concerns.
- v. Arrangements for dealing with waste (including recyclable materials) storage and collection.
- vi. The impact of development on locally, nationally and internationally important habitats (including Natura 2000 sites) as a result of changes in ground water and surface water.

Developers will be required to implement or contribute towards measures to mitigate adverse impacts.

Policy 33 – The impact of development - infrastructure impacts

Development proposals should ensure that they do not have a harmful impact (including cumulative impact with other development) on the adequacy of existing infrastructure, for example on utilities, schools, health and community facilities.

Developers will be required to implement or contribute towards measures to mitigate adverse impacts.

Advertisements

8.11 Government guidance in the National Planning Policy Framework recognises that poorly placed advertisements can have a negative impact on the appearance of the built and natural environment. The Council will publish updated design guidance on advertisements. Policy 34 is concerned with ensuring that advertisements do not have a harmful impact on amenity or public safety.

Policy 34 - Advertisements

Where planning permission or advertisement consent is required, or consideration is being given to a Discontinuance Notice, advertisements should have a positive visual impact on a building or on its surroundings. Proposals will be considered against the following factors:

- i. Impact on the amenity of the surrounding area, particularly on heritage assets and their settings.
- ii. Impact on public safety, particularly on the operation of highways.

The cumulative impact of advertisements on these factors will be a material consideration and conditions may be imposed where necessary.

Green infrastructure

- 8.12 Green infrastructure refers to the network of natural and semi natural spaces and includes spaces such as parks, playing fields, woodlands, allotments and street trees. These spaces can be in the urban and rural areas and also include water bodies. Green infrastructure is important as it can not only deliver environmental benefits but also benefits for humans in the form of access to open space. A wide range of research has been produced which shows the benefit of green infrastructure and its positive impact on the health of the community and the natural environment. Green infrastructure can also enhance and conserve the historic environment by improving the setting of heritage assets, improve access to it and help contribute to the sense of place and a tangible link with local history.
- 8.13 Within Bedfordshire, Green Infrastructure Plans have been produced in order to identify the opportunities for the protection and enhancement of green infrastructure. The Bedford Borough Green Infrastructure Plan (2009) identifies the following 5 key themes of green infrastructure:
 - Landscape
 - Historic environment
 - Biodiversity
 - Accessible green space
 - Access routes

- 8.14 The Plan identifies a strategic green infrastructure network which is divided into six separate Opportunity Zones. Policy AD24 'Green Infrastructure Opportunity Zones' in the Allocations and Designations Local Plan 2013 gives further detail about the zones and the priorities for the protection and enhancement of green infrastructure within them. Policy AD24 will remain part of the development plan.
- 8.15 Strategic green infrastructure projects within the borough are the Forest of Marston Vale, Bedford River Valley Park and the Bedford to Milton Keynes Waterway Park. Policies relating to the Bedford River Valley Park and the Bedford to Milton Keynes Waterway Park are included in the Allocations and Designations Local Plan 2013 and are saved. A policy relating to the Forest of Marston Vale also appears in the same plan but is replaced by Policy 36S below to update the wording on the implementation of the policy. This update is needed because references to developer contributions are no longer relevant. Bedford Borough Council now has a Community Infrastructure Levy and the Forest of Marston Vale is included in the list of projects that the Levy can be used for (the Regulation 123 list).
- The requirement for new open spaces for sport and recreation alongside new development is included in the Allocations and Designations Local Plan 2013 Policy AD28 and these standards will continue to apply.
- 8.17 A new policy regarding access to the countryside (public rights of way) is included in this plan Chapter 12 Infrastructure.
- 8.18 Policies relating to the remaining three green infrastructure themes of landscape, the historic environment and biodiversity are below.

 These replace policies in the 2002 local plan which pre-date the National Planning Policy Framework. The overarching Green Infrastructure Policy replaces the 2008 Core Strategy and Rural Issues Plan policy which was adopted before much of the borough-wide green infrastructure planning had been commissioned.

Policy 35S - Green Infrastructure

The existing green infrastructure in the borough shall be protected, enhanced and managed for the future benefit of the environment, people and the economy.

Development shall provide a net gain in green infrastructure, while seeking to provide a high quality multi-functional green infrastructure network in accordance with the Bedford Green Infrastructure Plan.

The Council will work with developers and other partners to deliver the three strategic green infrastructure projects: the Forest of Marston Vale, the Bedford River Valley Park and the Bedford to Milton Keynes Waterway Park.

Forest of Marston Vale

- The Council is a founding partner in the 40 year vision to create the Forest of Marston Vale across 61 square miles between Bedford and Milton Keynes, as one of England's Community Forests, which together form the country's largest environmental regeneration initiative. The National Planning Policy Framework provides specific support for community forests such as the Forest of Marston Vale, noting that Forest Plans may be a material consideration in preparing development plans and in deciding planning applications.
- 8.20 The Forest of Marston Vale is one of the 12 Community Forests in England designated by Government as part of a national programme to regenerate degraded landscapes near large urban populations through tree planting. It was established in 1991 to use trees and woodlands to transform 61 square miles (approximately 16,000 hectares) between Bedford and Milton Keynes, repairing a landscape scarred by decades of clay extraction, brickmaking and landfill. Working with local communities, government and businesses, the 40-year vision is to deliver environmental regeneration that brings forward social and economic regeneration of the area, whilst providing major landscape, recreation, biodiversity, and quality of life benefits.
- 8.21 The primary aim, set by government in 1991, is to increase tree cover from 3% to 30% by 2031, requiring the planting of around 4,000 hectares of new woodland. Approximately 50% of the Forest of Marston Vale area lies within Bedford borough, suggesting that 2,000 hectares of new woodland needs to be planted in the borough by 2031. In the last 21 years, there has been an increase of woodland cover from 3.6% to 10.6% over the whole forest area, which equates to 1141 ha of new tree woodland. Overall tree cover within the Forest has now increased to 15.4%.
- 8.22 Through delivering this major increase in woodland cover and landscape change, a wide range of associated benefits and objectives will be delivered. The new well-wooded landscape will transform perceptions of the once-degraded area, encouraging inward investment and economic prosperity, providing an attractive location in which to live and work and a revitalised area which local communities can be proud of having helped to create through extensive community engagement. Recreation and leisure opportunities will be increased through the creation of new accessible woodlands, other green infrastructure and access routes. Increased woodland cover will help mitigate the impacts of climate change by providing a local, sustainable source of biomass for use as fuel, as well as through carbon sequestration by the many millions of trees planted. With around 4,000 hectares of new woodland, plus other environmental improvements, the area will deliver significant biodiversity benefits, creating a landscape richer in wildlife, as well as this new well-wooded landscape stimulating the development of a woodland economy and associated job creation.
- 8.23 The creation of the Forest of Marston Vale is guided by the Forest Plan, a non-statutory plan produced through very extensive consultation. The Forest Plan is the key reference for creating the Forest of Marston Vale, setting out the vision, objectives and broad proposals for the 61 square mile area. The Forest of Marston Vale Trust is the independent registered charity dedicated to the environmental regeneration and delivery of green infrastructure throughout the Marston Vale, in accordance with the Forest Plan.

8.24 In order to help the delivery of the 30% forest cover, developments within the Forest of Marston Vale will be expected to provide new tree cover on the development site. This can be in the form of woodland in a major development site, through to individual trees and hedgerows on smaller sites. A supplementary planning document will be produced in order to provide guidance on how to achieve the policy requirements. New design guidance for development within the Forest of Marston Vale will be produced jointly with Central Bedfordshire Council, forming a common Supplementary Planning Document, used by both Councils to inform development within the Forest area.

Policy 36S - Forest of Marston Vale

Bedford Borough Council will continue to support the creation of the Forest of Marston Vale to deliver the environmentally led regeneration of the area. Development proposals within the Forest of Marston Vale area will be required to:

- i. Demonstrate how they will deliver 30% tree cover across their development site. This can be achieved through a combination of new planting of trees, woodlands and hedgerows within development sites and
- ii. Contribute to the environmentally led regeneration of the Forest of Marston Vale, in line with the aims of the Forest Plan and
- iii. Demonstrate how their proposals reflect relevant design guidance (supplementary planning document) for development within the Forest of Marston Vale.

Landscape

- The landscape in Bedford borough has been influenced by a combination of human and physical influences. These landscapes, both man-made and natural, are what make the area distinctive and there is a pressing need to conserve and enhance many of the features of important landscape settings, as well as recognising the importance of views and vistas of these.
- 8.26 Some landscapes, particularly historic landscapes are more sensitive to change than others. Development can have an impact on the landscape and can affect its character and quality. The degree to which development will become a significant or defining feature in the landscape, including the skyline, and the likelihood of it becoming a feature in particular views is a key consideration in determining planning applications.
- 8.27 A Landscape Character Assessment is a method of understanding what the landscape is like, how it came to be like that and how it may change in the future. It also describes and classifies the recognisable and consistent pattern of elements that makes one landscape different from another. Character is what makes each part of the landscape distinct and gives each area its particular sense of place. The landscape character approach considers that all landscapes are valuable and seeks to protect their essential character. The purpose of a

Landscape Character Assessment is to help ensure that change does not undermine whatever is characteristic or valued about a particular place, and ensure that ways of improving the character of a place can be considered.

- 8.28 A Landscape Character Assessment of Bedford borough was prepared in 2014. It identifies six landscape types within the borough:
 - Clay Farmland
 - Wooded Wolds
 - Limestone Valleys
 - Clay Valleys
 - Clay Vales
 - Wooded Greensand Ridge
- 8.29 The landscape types are further sub-divided into local landscape character areas, 13 in total. These are discrete geographic areas that possess the common characteristics described for the landscape type and each character area has a distinct and recognisable local identity. For each local landscape character area a detailed description of the landscape character is given that identifies the key landscape features and visual sensitivities. In addition, guidelines for management and future development are produced as broad principles to manage and direct landscape change, for example in order to protect the highest quality and most sensitive landscapes from adverse change and to encourage positive change in weak or degraded landscapes.
- 8.30 In order to take account of local landscape considerations in the determination of development proposals, additional settlement specific Landscape Sensitivity Studies were undertaken based on the 2014 Landscape Character Assessment. These Landscape Sensitivity Studies draw on information in the Landscape Character Assessment and highlight the key landscape and visual sensitivities for the settlement.
- 8.31 A Landscape Sensitivity Study has been produced for the Key Service Centres (Group 1) listed in paragraph 6.14, the Rural Service centres (Group 2) listed in paragraph 6.15 and the edge of the urban area.

Policy 37 – Landscape character

Development proposals will protect and enhance the key landscape features and visual sensitivities of the landscape character areas identified in the Bedford Borough Landscape Character Assessment May 2014 (or as subsequently amended).

Proposals will be required to:

- i. Where appropriate incorporate and implement the landscape management guidelines and development guidelines laid out in the BBLCA, and
- ii. Protect and enhance the character and qualities of the local landscape through appropriate design and management, and
- iii. Make provision for the retention and enhancement of features of landscape importance, and
- iv. Safeguard and where possible, enhance key views and vistas, and
- v. Protect the landscape setting and contribute to maintaining the individual and distinct character, and separate identities of settlements by preventing coalescence, and
- vi. Where appropriate, provide landscape mitigation.

Landscaping in new development

- 8.32 Landscaping is important not only for its visual qualities, but it can also help with climate regulation, biodiversity and the general mental wellbeing associated with being outdoors in a green space. Published research identifies the benefits of green environments and landscaping in the workplace, hospitals, the streetscape and residential areas. As part of the master planning of developments, landscaping should be considered from the outset. The type and location of landscaping proposed is important to ensure the future survival of the landscaping and to avoid future maintenance problems.
- 8.33 A supplementary planning document will be produced to provide guidance on the types of trees for inclusion as part of landscaping, installation and future maintenance that is suitable for particular types of development.

Policy 38 – Landscaping in new development

Where appropriate, development shall provide landscaping on site or where more suitable, landscaping shall be provided off site and the proposed scheme shall meet all of the following criteria:

- i. Existing landscape features shall be recorded in a detailed site survey in accordance with the principles of the relevant industry guidance and best practice.
- ii. Existing features of landscape or nature conservation value should be incorporated into the landscaping scheme.
- iii. The proposed landscaping scheme should consider the character of the site, site constraints, function, diversity of existing and proposed landscaping, soil type, ecological value and resilience based on the location of the site.
- iv. New tree planting as part of a proposed landscaping scheme will be selected, planted and established in accordance with current best practice guidance within the relevant British Standard and shall have regard to guidance in the Council's Trees and Development SPD

- v. Provision of the planting of hedgerows, shrub planting and other soft landscaping to include specimen trees with a mature height of 15-20 metres within both hard and soft landscaped areas.
- vi. The proposed landscaping shall make a positive contribution to the streetscape and integrate with the built development and where applicable, adjoining developments.
- vii. Trees within adoptable areas shall be incorporated as part of the infrastructure planning and design stage in accordance with current best practice and shall have regard to the Council's guidance in the Trees and Development SPD ensuring sustainability and longevity.
- viii. The proposed landscaping should not lead to significant effects on the Natura 2000 sites of Portholme (SAC) and the Ouse Washes (SAC/SPA/Ramsar), as a result of surface run-off into the River Great Ouse.

Retention of trees

- 8.34 The aim is to retain and where possible increase overall tree canopy cover in the borough to meet a number of challenges we will face in the future, namely the impact of climate change, ecological threats on the health of our existing native and non-native trees and increasing pollution.
- This means preserving and increasing our mature tree stock which plays the most important role in factors such as carbon storage, particulate pollution absorption, storm water retention, neighbourhood improvement, ecological value, urban heat island effect, natural health improvement zones, traffic calming and amenity. Many of these benefits can now be valued through natural capital accounting which is the process of calculating the monetary value of natural capital such as trees, soils, minerals, water bodies and air.
- 8.36 The borough has a number of woodland sites, some of which are ancient woodland and contain historic hedgerows. Several of the sites are recognised as being of national importance and are identified as Sites of Special Scientific Interest (SSSI), and sites of local importance such as County Wildlife Sites (CWS). Individual trees and also small groups of trees can also have a positive impact on the environment for both the natural environment and for human health related benefits of being near and being able to see trees.
- 8.37 Ancient trees have been mapped by the Woodland Trust, however their records do not provide an exhaustive list. Veteran trees also have an important purpose providing habitat for a range of wildlife especially fungi and invertebrates.
- 8.38 Under the Town and Country Planning Act 1990, the Council has the power to serve Tree Preservation Orders where appropriate to ensure the treed landscape is protected.

- 8.39 Developers should provide a detailed tree survey as part of a planning application. This should be carried out in accordance with the relevant British Standard and the Council's Tree Supplementary Planning Document (SPD), including an assessment of ancient and veteran trees. Where trees are proposed to be removed, it should be demonstrated in the planning application the reasons for the removal and any proposals for replacement trees. Where appropriate, replacement trees or mitigation measures will be sought through the imposition of planning conditions.
- 8.40 Development proposals should ensure that proposed building works will not encroach into tree exclusion zones and that retained trees are protected during construction in accordance with the relevant British Standard. These measures should be outlined in the planning application.

Policy 39 - Retention of trees

In considering proposals for development all of the following criteria will apply:

- i. Applicants shall consider opportunities to retain trees of high amenity and environmental value taking into consideration both their individual merit and their contribution as part of a group or broader landscape feature. Existing trees on and immediately adjacent the development site shall be recorded following guidance in the relevant British Standard.
- ii. Development applications shall provide details as to how the retained trees, hedges and hedge banks will be protected prior to, during and after construction.
- iii. No building, hard surfacing drainage or underground works will be permitted that does not accord with the principles of the relevant British Standard unless, exceptionally, the Council is satisfied that such works can be accommodated without harm to the trees concerned or there are overriding reasons for development to proceed.
- iv. Planning permission will be refused for development resulting in the loss or deterioration of ancient woodland and the loss of aged or veteran trees found outside ancient woodland (including from indirect impacts such as increased visitor pressure), unless the need for, and benefits of, the development in that location clearly outweigh the loss.
- v. The Council will protect existing trees through the making of Tree Preservation Orders where appropriate.

Hedgerows

8.41 Hedgerows are a familiar feature in the countryside and are also used extensively in the urban area along property boundaries. They are useful in providing windbreaks, privacy between dwellings and for providing habitats for many different species, particularly for bird nesting and butterflies. Hedgerows can also prevent soil loss, regulate water supply, reduce flooding and act as carbon storage.

- 8.42 The Hedgerows Regulations 1997 are applicable to particular types of hedges and there are set procedures outlined in the regulations to follow to ensure their protection. While there are separate regulations, hedgerows still provide a valuable resource in the countryside as well as providing a feature in the landscape and should be considered as part of the development of a site. This is recognised in their inclusion as a habitat of 'principal importance' to biodiversity under Section 41 of the Natural Environment and Rural Communities Act 2006.
- 8.43 As part of a planning application, the landscaping scheme shall provide details of the existing hedgerows on the site, including an assessment of their health.

Policy 40 - Hedgerows

Any hedgerows should be retained on development sites, unless there are overriding benefits that justify their removal. Where removal is deemed necessary, details addressing the criteria under the Hedgerow Regulations 1997 (as amended) shall be submitted to demonstrate the validity for removal and details of the replacement hedgerows. Replacement hedgerows shall be of an equal scale, native and species-rich and should be provided where possible, elsewhere on the development site.

Where there are gaps in the existing hedgerows on the site, the development should provide for additional hedgerow planting.

Historic environment

- 8.44 Bedford borough's historic environment makes a large contribution to the local character and distinctiveness of the borough through its archaeology, historic landscapes, townscapes, rural settlements, and vernacular building styles and materials.
- The archaeological, architectural, artistic and/or historic interest of individual and groups of heritage assets, the story they tell about past human activity and their positive contribution to the character of the area is valuable. Policies in the Local Plan provide a framework for managing change to the historic environment, which sustains and enhances Bedford borough's unique qualities, sense of place, local distinctiveness, economic vibrancy, and residents' well-being.
- The historic environment and its individual heritage assets are a finite resource, in need of protection and sensitive management.

 Heritage assets suffering from a lack of maintenance, neglect, vacancy and/or are no longer fit for purpose may be considered 'at risk' and identified on either the local or national register. Where this is the case the Council will work with owners and stakeholders to ensure the long-term conservation of the asset.

- Informing and managing change to Bedford borough's historic environment is underpinned by the Historic Environment Record, an archive, database and mapping resource kept by the Council of all known heritage assets in the borough. It contains both 'designated' and 'non-designated' heritage assets, and is the main historic environment evidence base. It has over 11,000 entries that include the following designated heritage assets:
 - 28 conservation areas
 - Over 1,300 listed buildings
 - 8 registered parks and gardens
 - 69 scheduled monuments
- The borough's wealth of non-designated heritage assets originates from all periods of the borough's history. The significance of these assets can be seen in both a local and regional context. They can be or comprise part of:
 - The historic landscape, including distinctive settlement patterns such as village ends or smallholdings, earthworks, field systems and boundaries, trees, woodlands and commons and historic farmsteads such as the model farmstead at Chawston Manor.
 - Designed landscapes including parkland such as that surrounding Turvey Hall, estates, gardens, public parks like Russell Park, urban open spaces, churchyards, cemeteries, waterbodies and wetland, and industrial, military, institutional or aviation landscapes including former Thurleigh Airfield, and their associated buildings and structures.
 - Historic transportation networks such as the River Ouse Navigation and infrastructure, including prehistoric route ways, medieval and post-enclosure roads, trackways and green lanes, canals and locks, river bridges and fords, railways and their associated industries.
 - The historic county town of Bedford set on the River Ouse, with its complex heritage of street and plot patterns, civic, religious and town buildings, market places, medieval places and open spaces.
 - The historic cores of Bedford borough's urban area settlements and rural villages, with their religious, manorial and market components and wide variety of vernacular building styles and materials, street and plot patterns.
 - A site or monument of archaeological interest which has not yet been scheduled or is unsuitable for scheduling but nonetheless is demonstrably of equivalent significance to a scheduled monument.
 - Buried or submerged archaeological remains.

Management of Heritage Assets

8.49 As well as helping to make the borough a desirable place to live, visit and work, the historic environment can also play a significant role in attracting investment into the area.

- 8.50 Conservation and, where possible, enhancement of heritage assets, must be based on an informed understanding of their significance, including contributions from setting and to the wider area, and assessment of their potential for increasing understanding of past human activity for the benefit of present and future generations.
- This understanding is normally the product of a desk-based assessment or heritage statement, and where involving a historic building or structure, a heritage impact assessment. Where there is the potential for heritage assets of archaeological interest (typically 'below-ground archaeological remains') an archaeological field evaluation can confirm their presence or absence, date and significance.
- 8.52 Pre-application discussions are strongly encouraged, as this will allow for early identification of historic environment issues, helping provide guidance on appropriate assessment methods to inform proposals, and towards improving the quality of applications. Alongside relevant policies and guidance, regard will need to be had to the provisions of legislation relating to designated heritage assets including the Ancient Monuments and Archaeological Areas Act 1979 and the Planning (Listed Building and Conservation Areas) Act 1990 (or their successors).
- 8.53 Applications will be supported where they preserve, and where possible, enhance the significance of heritage assets including through development/alterations within their setting

Conservation areas

- 8.54 Bedford borough has 28 conservation areas in 2018 ranging from the urban town centre to rural village settlements.
- 8.55 A number of the borough's conservation areas have adopted conservation area appraisals and management plans. These documents identify the special interest and significance of a conservation area setting-out a management strategy to ensure this interest/significance is retained and where possible enhanced, and will be used by the Council to guide the development management process. For instance, spaces between buildings such as village greens or the remnants of historic street patterns, can contribute positively to the character of a conservation area.
- Planning permission may be required to demolish a building or structure within a conservation area. There is a general presumption in favour of retaining buildings and structures that make a positive contribution to a conservation area's character.

Listed buildings

8.57 There are over 1300 listed buildings in Bedford borough.

- Listed building consent is required for any demolition, alterations (interior and/or exterior) or extensions to a listed structure, considered to affect its special interest or significance. This also extends to any curtilage listed structure such as agricultural barns and stables, or boundary walls. A listed building's setting may also contribute to its significance, is not fixed and can change over time as surroundings evolve. Elements of setting can make a positive or negative contribution to significance.
- 8.59 In many cases the original use will be the most sympathetic and the potential to restore or continue that use should be fully assessed before alternatives are considered. Where any change of use, conversion, adaptation or demolition is proposed, their impact on the significance of the building or structure and its setting will need to be fully assessed.
- 8.60 Enabling development is development contrary to planning policy but which may be supported due to associated public benefits which otherwise could not be achieved. The Council may consider a degree of enabling development that will achieve the conservation of a listed building (or other designated heritage asset) and secure it a viable and sustainable future. This is a rigorous test with extensive requirements clearly set out in existing national guidance. In such circumstances applicants will normally be required to contribute to the Council's costs in assessing such applications.

Registered Parks and Gardens

- Within the borough, there are 8 Registered Parks and Gardens of Special Historic Interest including Bedford Park, Hinwick Hall and the Arts and Crafts garden at the Three Gables, Biddenham.
- 8.62 The effect of proposed development/works on a Registered Park or Garden is a material consideration in the planning process.

Scheduled monuments

Under the Ancient Monuments and Archaeological Areas Act 1979 (as amended), scheduled monuments are nationally important archaeological sites and monuments afforded legal protection. The Secretary of State has a duty to compile a list or 'schedule' of these, the purpose being to help preserve them so far as possible in the state in which they have come down to us today. Qualifying monuments have been carefully selected against formal selection criteria and placed on the Schedule. As of 2018, there are fewer than 20,000 scheduled monuments in England, representing a tiny fraction of the nation's archaeological resource as a whole, with only 69 of these found in Bedford borough. Where planning permission is granted for works that directly affect a scheduled monument, this does not remove the need for Scheduled Monument Consent.

Non-designated heritage assets

These may be buildings, monuments, archaeological sites, places, areas or landscapes which have demonstrable heritage significance.

Those having such significance will be treated as a material consideration in the planning process.

Local list

8.65 The Council will produce a local list. Inclusion of assets will be determined against specific heritage criteria.

Policy 41S - Historic environment and heritage assets

- i. Where a proposal would affect a heritage asset the applicant will be required to describe:
 - a. The significance of the asset including any contribution made by its setting and impacts of the proposal on this significance, and
 - b. The justification for the proposal, how it seeks to preserve or enhance the asset/setting or where this is not possible, how it seeks to minimise the harm.
- ii. This description must be in the form of one or a combination of: a desk based assessment; heritage statement; heritage impact assessment; and/or archaeological field evaluation. Further information will be requested where applicants have failed to provide assessment proportionate to the significance of the assets affected and sufficient to inform the decision-making process.
- iii. Where a proposed development will lead to substantial harm to (or total loss of significance of) a designated heritage asset or non-designated heritage asset of archaeological interest of demonstrably equivalent significance to a scheduled monument, consent will be refused unless it can be demonstrated that the substantial harm or total loss is necessary to achieve substantial public benefits that outweigh that harm or loss, or all of the following apply: a) the nature of the heritage asset prevents all reasonable uses of the site; and b) no viable use of the heritage asset itself can be found in the medium term through appropriate marketing that will enable its conservation; and c) conservation by grant-funding or some form of not for profit, charitable or public ownership is demonstrably not possible; and d) the harm or loss is outweighed by the benefit of bringing the site back into use.
- iv. Where a development proposal will lead to less than substantial harm to the significance of a designated heritage asset, this harm will be weighed against the public benefits of the proposal including, where appropriate, securing its optimum viable use.
- v. In considering proposals affecting designated heritage assets or a non-designated heritage asset of archaeological interest of demonstrably equivalent significance to a scheduled monument, involving their alteration, extension, demolition, change of use and/or development in their setting, the Council will include in their consideration as appropriate:
 - a. The asset's archaeological, architectural, artistic and historic interest and any contribution to its significance from setting (including the wider historic landscape)
 - b. scale, form, layout, density, design, quality and type of materials, and architectural detailing

- c. boundary treatments and means of enclosure
- d. implications of associated car parking, services and other environmental factors
- e. effect on streetscape, roofscape and skyline including important views within, into or out of heritage assets
- f. impact on open space which contributes positively to the character and/or appearance of heritage assets
- g. the positive benefits of the proposal in addressing heritage at risk.
- vi. Where heritage assets are included on a Local List and are affected by development proposals the Council will afford weight proportionate to their heritage significance in the decision-making process to protect and conserve the significance which underpins their inclusion. Partial or total loss adversely impacting this significance will require clear and convincing justification.
- vii. The effect of proposals on the significance of non-designated heritage assets will be taken into account in determining applications for development. Applications which result in harm or loss of significance to non-designated heritage assets will only be supported if clear and convincing justification has been demonstrated. In making a decision, the Council will weigh the significance of the heritage asset affected against the scale of any harm or loss to it.
- viii. Where applications are permitted which will result in (total or partial) loss to a heritage asset's significance (including where preservation in situ of buried archaeological remains is not necessary or feasible), applicants will be required to arrange for further assessment of and recording of this significance in advance of, and where required, during development/works. This assessment and recording must be undertaken by a suitably qualified specialist in accordance with a design brief set by the Council's Historic Environment Team. The work might include:
 - archaeological and/or historic building fieldwork,
 - post-excavation/recording assessment, analysis, interpretation,
 - · archiving with the local depository, and
 - presentation to the public of the results and finds in a form to be agreed with the Council.

As a minimum, presentation of the results should be submitted to the Bedford Borough Historic Environment Record and where appropriate, will be required at the asset itself through on-site interpretation.

Protecting biodiversity and geodiversity

8.66 Biodiversity is the variety of all life living on Earth. It forms the building blocks for the natural environment, underpinning many natural processes which support our economic and social wellbeing. The decline in biodiversity has been well documented. When the Natural Environment White Paper (The Natural Choice: securing the value of nature) was published in 2011 it based what was required to halt the decline on the findings of the report 'Making Space for Nature' also known as the Lawton Report. This found that England's wildlife sites were fragmented and stated that resilient ecological networks are needed to provide a step change in nature conservation. It summarised how these networks should be created in four words; *more, bigger, better and joined*. In recognition of this, national planning policy has

incorporated the importance of protecting and enhancing ecological networks and producing a net gain in biodiversity. This includes protecting existing sites, alongside taking opportunities to create new sites, linkages and stepping stones for wildlife as part of developments.

- 8.67 Alongside biodiversity, geodiversity relates to the variety of physical processes on the earth and the resulting rocks, fossils, minerals, natural processes, landforms and soils that determine the character of our landscape and environment. There are a variety of geodiversity sites across the borough from rock exposures to historic bridges which display the region's geological heritage.
- A biodiversity characterisation study was published for Bedford borough in 2009 as part of the 'Rebuilding Biodiversity' opportunity mapping by the Bedfordshire and Luton Biodiversity Partnership (now the Wildlife Working Group). This report followed on from the Bedfordshire study published in 2006. The studies identified existing biodiversity assets and used them to map ecological networks at both the borough and county levels. The studies also summarised the characteristics of each network, including the species and habitats found there and then looked for opportunities to enhance the network across the landscape. The studies can be found on the Bedfordshire and Luton Biodiversity Recording and Monitoring Centre's (BRMC) website.
- There are many features which contribute towards ecological networks. Recognised wildlife sites are a key one as they are hotspots for biodiversity. Depending on their location within the landscape, they can also provide corridors or stepping stones for wildlife moving across the wider landscape. Recognised wildlife sites can be divided into statutory sites and non-statutory sites. Statutory sites within Bedford borough include Sites of Special Scientific Interest (SSSI) and Local Nature Reserves (LNR). There are no National Nature Reserves, European or internationally designated sites within the borough, although the Upper Nene Valley Gravel Pits Special Protection Area (SPA) is located to the north within Northamptonshire.
- 8.70 Natura 2000 sites (or European sites) are a network of sites established under the Birds Directive and the Habitats Directive. The UK is bound by the terms of these directives and development is to ensure that adverse effects on a European site would be avoided and that no development would adversely affect the integrity of a European site. Under The Conservation of Habitats and Species Regulations 2017, a Habitats Regulations Assessment is to be carried out by the developer to assess the potential impacts of development on a European site.
- 8.71 Sites of Special Scientific Interest (SSSI) are nationally important sites that contain the best examples of the UK's flora, fauna, geological or geophysical features. They are designated by Natural England and protected by The Wildlife and Countryside Act 1981 (as amended). SSSIs can be in public or private ownership, or be owned by non-profit organisations such as wildlife trusts. There are eight SSSI in Bedford borough covering examples of wetlands, grasslands, woodlands and a geological site. They are:
 - Yelden Meadows

- Felmersham Gravel Pits
- Tilwick Meadow
- Odell Great Wood
- Hanger Wood
- Swineshead Wood
- Stevington Marsh
- Biddenham Pit
- 8.72 Local Nature Reserves are sites in the control of and are suggested by a local authority, but designated by Natural England. They are of local importance and have wildlife or geological interest. The sites are publicly accessible and have a management plan in place to ensure their biodiversity or geodiversity is maintained and the wildlife is not damaged as a result of public access. The Local Nature Reserves in Bedford borough are:
 - Fenlake Meadows
 - Park Wood
 - Bromham Lake
 - Hill Rise
 - Putnoe Wood
 - Mowsbury Hill
 - Browns Wood
 - Harrold Odell Country Park
- 8.73 Locally important sites are non-statutory and are known in Bedford borough as County Wildlife Sites (CWS), Roadside Nature Reserves (RNR) and Local Geological Sites (LGS). CWS and LGS are identified by the County Wildlife Site Panel and the Local Geological Site Panel respectively. For a site to be identified, it must meet set criteria and be agreed by a panel of experts. The assessment of the non-statutory sites is overseen by the Local Sites Partnership of which Bedford Borough Council is a member. Further details and criteria for Local Sites can be found on the Bedfordshire and Luton Recording and Monitoring Centre webpage. The Greensand Ridge Nature Improvement Area stretches over 45 km and has an area of 273 km² and includes a small area to the south of Wilstead within Bedford borough. The unique landscape along the ridge is home to a wide range of species and habitats, and is one of the few places in Central England which supports lowland heathland and acid grassland. Green Infrastructure Zone 5; The Greensand Ridge Fringes covers this area. Policy AD24 (Allocations and Designations Local Plan Chapter 7) requires the protection, enhancement and creation of green infrastructure (including biodiversity).

- Not all wildlife habitats and species are found within recognised wildlife sites and many including protected species, are found across the wider landscape. It is a requirement under Section 41 of the Natural Environment and Rural Communities (NERC) Act, 2006 that local authorities have regard to the conservation of biodiversity. To assist with this, Section 40 of the same Act contains a list of species and habitats of 'principal importance' for the conservation of biodiversity. This goes beyond the list of species which have European protection or are protected under the Wildlife and Countryside Act, 1981 (as amended). Within Bedford, there are over 140 species of 'principal importance'. The habitats of 'principal importance' have been mapped for Bedford borough. While this mapping is not comprehensive, it provides a useful tool for identifying areas which are important for biodiversity and to help identify gaps and form linkages to enhance ecological networks. The list of habitats and species of 'principal importance' used with the NERC Act was based on the national Biodiversity Action Plan list. Locally the original Bedfordshire Biodiversity Action Plan was published in 2001 and the targets were updated in 2007. These have been refreshed by the Wildlife Working Group in 2015 and have been endorsed by the Bedfordshire Local Nature Partnership. The BRMC collate individual species records and these are available, along with habitats and identified wildlife sites, as part of the evidence base for planning applications and site management plans.
- National planning policy states that development should deliver a net gain in biodiversity. Bedford Borough Council has been granted a 8.75 District Licence as part of the Bedfordshire District Licence Scheme for Great Crested Newts. This enables the Council through its planning function to authorise activities affecting Great Crested Newts. Developers will be required to pay compensation for their impacts of the proposed development which will enable management agreements to be put in place with land owners and managers to fund and maintain newt habitats for the next 25 years which is more effective for newts on sites and on a landscape scale. To achieve this, biodiversity and geodiversity need to be considered at the earliest stage within a planning proposal. Each proposal should consider what existing biodiversity or geodiversity assets already exist on or around the site. These assets could include identified wildlife sites. hedgerows, orchards, watercourses or individual trees. Development proposals should then be designed around these assets and how they link to wider ecological networks. Where there is a reasonable likelihood that protected species may be affected by a planning proposal, professional advice must be sought to ensure that protected species are safeguarded through the development process. The assessment should be carried out be a suitably qualified professional in accordance with industry standards and submitted as part of the planning application. Other rare and endangered species and habitats should also be considered, including those of 'principal importance' or with local Biodiversity Action Plans. Where there are particular species or habitat identified which may be adversely affected by the proposed development, proposals will be expected to follow the mitigation hierarchy provided by national planning policy. In the mitigation hierarchy there is a preference for negative impacts to be avoided, however, where this is not possible, mitigation should be used and then, as a last resort, compensation. Planning applications shall clearly demonstrate how the net increase in biodiversity will be achieved through the development. Site and species specific surveys are an important part of assessing applications and so must be provided with a planning proposal.
- 8.76 The proposals for enhancement of biodiversity will depend on the nature and scale of the development. There are many innovative systems that can be incorporated into small spaces to increase biodiversity such as green roofs, green walls and sustainable urban

drainage systems. The choice of species included in landscaping schemes can be used to enhance ecological networks, as can the inclusion of bat and bird boxes as well as hedgehog holes under fences within developments.

Policy 42S - Protecting biodiversity and geodiversity

Planning applications for development are required to assess the impact of the proposal on the biodiversity and geodiversity value of the site and its surroundings. This should be carried out by a suitably qualified professional in accordance with industry standards.

A proposal which is likely to have an adverse effect on a Site of Special Scientific Interest (SSSI) or Natura 2000 site will not be permitted unless there are exceptional reasons that outweigh the harm to the site.

Development should be designed to prevent any adverse impact on locally important sites, species and habitats of principal importance contained within the Natural Environment and Rural Communities (NERC) Act 2006. However in these circumstances where an adverse impact is unavoidable, the application shall demonstrate how the harm will be reduced through appropriate mitigation.

Where protected species or priority habitats of principal importance are adversely affected, the application will need to demonstrate how the proposed mitigation will reduce the adverse effects. If adequate mitigation is not possible, the application will need to demonstrate that the overriding reasons outweigh the impacts on the biodiversity and geodiversity of the borough otherwise the development will be refused.

Developments with potential to have an adverse impact, either alone or in-combination, on the integrity of a European Designated Site will be assessed in accordance with the requirements of the Habitats Regulations.

Policy 43 – Enhancing biodiversity

Development proposals should provide a net increase in biodiversity through the following:

- i. Enhancement of the existing features on the site; or
- ii. The creation of additional habitats on the site; or
- iii. The linking of existing habitats to create links between ecological networks and where possible, with adjoining features.

River Great Ouse

- 8.77 The River Great Ouse is an integral feature through Bedford borough. It is a focal point for formal and informal recreation and sport, and supports a range of biodiversity.
- 8.78 The Bedford Waterspace Study was commissioned by the Environment Agency and Bedford Borough Council and was published in 2011. The scope of the study was the river corridor from the limestone Bromham Bridge to Willington Lock. The study was produced to help inform the future development along the River Great Ouse and highlight Bedford's potential as a waterway destination.
- 8.79 Potential improvements to facilities along the river were identified in the Waterspace Study, along with access opportunities to the river corridor in the form of footpaths and cycle paths. In addition, improvements for river users in and adjoining the river were identified such as canoe portages and navigational improvements for boats.
- 8.80 The Environment Agency in conjunction with the Bedford and Milton Keynes Waterway Trust are currently investigating extending the head of navigation of the river along the western section of the river. This will enable boats and canoes to safely navigate from the town centre to Kempston Weir.
- 8.81 The following policy applies to development proposals on or connected to the river, for example moorings or marinas.

Policy 44 - River Great Ouse

Development proposals along and adjoining the River Great Ouse will be required to:

- Improve access to the River Great Ouse including canoe portage areas and related facilities will be supported as outlined in the 2011 Bedford Waterspace Study (or as amended) where it can be demonstrated that there will be no harmful impact on the character or environment and
- ii. Deliver improvements as relevant to the site and area of the river which have regard to the 2011 Bedford Waterspace Study and
- iii. Ensure that new river moorings have pedestrian access and vehicle access to an adopted road, unless it can be demonstrated that there is an alternative means of access and
- iv. Ensure that new marinas have access to an adopted road and car parking is provided in accordance with the Parking Standards for Sustainable Communities: Design and Good Practice supplementary planning document to accommodate visitors' and residents' vehicles and
- v. Ensure that any new development or activities do not lead to adverse impacts on Natura 2000 sites downstream of Bedford i.e. Portholme (SAC) and The Ouse Washes (SAC/SPA/Ramsar) including as a result of increased flooding or because of pollution.

Local Green Space

- 8.82 The Allocations and Designations Local Plan 2013 affords protection to Village Open Spaces and Urban Open Spaces through policies AD40 and AD43 respectively. Since these policies were adopted and open space sites identified on the Policies Map, the National Planning Policy Framework has introduced a new higher tier of protection for open spaces called Local Green Space.
- 8.83 Local Green Spaces can only be designated in Local Plans or Neighbourhood Plans. In accordance with national policy this designation is not appropriate for most areas of open space or green areas within the borough. In order to be designated, an open space must meet a strict set of criteria. The NPPF 2012 explained that the Local Green Space designation will not be appropriate for most green areas or open space and should be capable of enduring beyond the end of the plan period.
- As part of the preparation of the Local Plan 2030, parish councils and the general public were invited to submit sites for consideration as Local Green Spaces. The sites were assessed in accordance with the Council's interpretation of the criteria in the NPPF. Those sites that are considered to meet the criteria are designated as Local Green Spaces and are shown on the Policies Map.
- Where open spaces that were designated as Village or Urban Open Spaces in the Allocations and Designations Local Plan 2013 were put forward and met the strict tests associated with the national Local Green Space designation, they are now identified on the Policies Map as Local Green Spaces and Policy 45 of this plan will apply. Remaining Village and Urban Open Spaces continue to be shown on the Policies Map and proposals on them will continue to be considered in accordance with local policies AD40 and AD43.

Policy 45 - Local Green Space

Local Green Spaces are designated on the Policies Map and have been determined as demonstrably special to the local communities they serve. Development proposals which result in the loss of part or all of a Local Green Space or would have a negative impact on the features that make it locally significant will not be permitted unless very special circumstances can be demonstrated.

9. Resources and climate change

Introduction

9.1 Soil, air and water resources are non-renewable resources and their use needs to be managed carefully to ensure that development is sustainable. Development is needed to support social and economic growth however it is important to minimise any harmful impacts that it might cause. This chapter also looks at the challenge of climate change and how we should respond to it.

Use of previously developed land and use of undeveloped land

- 9.2 The Government's National Planning Policy Framework encourages the effective use of land by reusing land that has been previously developed. Not all previously developed land is suitable for building however, for example it may be of high environmental value or be found in an isolated location. This local plan sets out the strategy for where development should occur. Furthermore, the Council has published a brownfield land register which lists previously developed land that is considered to be appropriate for residential development.
- 9.3 The Government's National Planning Policy Framework states that, where significant development of agricultural land is necessary, local planning authorities should seek to use poorer quality land in preference to that of higher quality. Agriculture is a major use of land in the borough and a significant proportion of farmland and other undeveloped land is classified as the 'best and most versatile' (i.e. grades 1, 2 and 3a). The Government's available survey information is not accurate at the level of individual sites and does not always distinguish between grades 3a and 3b. Therefore the quality of undeveloped sites generally needs to be determined by specific analysis.

Policy 46S - Use of previously developed land and use of undeveloped land

The Council will seek to maximise the delivery of development through the reuse of suitably located previously developed land provided that it is not of high environmental or biodiversity value.

Where significant development is demonstrated to be necessary on agricultural land, poorer quality land should be used in preference to the best and most versatile agricultural land (grades 1-3a). Where the site is located on agricultural land outside of existing settlements, applicants will be required to provide evidence of the grade of agricultural land and, where that land is likely to be grade 3 or higher, undertake a detailed survey of land quality.

Pollution, disturbance and contaminated land

- 9.4 The Government's National Planning Policy Framework expects the planning system to minimise the effect of soil, air, water and noise pollution on both the natural environment and on existing and proposed development. The control of pollution is a complex process involving both the Council and other statutory bodies.
- 9.5 Where development is proposed on or adjoining land which is known, or suspected to contain or cause pollution the Council will require that all practicable and effective measures to investigate and remediate the site have been undertaken. It is the developer's responsibility to ensure that the site is safe for development.
- The amount of artificial lighting clearly distinguishes built-up areas from the countryside. When well-designed, artificial lighting can improve public safety. However, if the light direction and intensity is poorly designed it can cause light pollution from glare, scatter or spillage. The Council will consider the impact of any lighting scheme on the character of the area as well as on local residents and highway users.
- 9.7 There is one Air Quality Management Area in Bedford, which has been designated where the annual mean level of nitrogen dioxide exceeds national air quality standards. The main source of nitrogen dioxide is vehicle emissions. Regular monitoring of the nitrogen dioxide levels occurs and the Council has developed an Air Quality Action Plan.
- 9.8 Land stability can also be an issue, particularly in relation to minerals and waste proposals. All development should take account of ground conditions and land instability to ensure that the site is suitable for its new use and will not have any unacceptable adverse impacts.
- 9.9 Development proposals which are located close to permitted or allocated mineral and waste sites may require a tract of land within which no development should take place to ensure that no new incompatible development encroaches upon existing permitted and allocated mineral and waste management sites. Buffer zones may be landscaped to alleviate noise and improve visual appearance. The size of the buffer zone required will be determined by the type of operation and particular site circumstances. However, buffer zones would normally be expected to be set at around 200 metres for mineral working and inert waste disposal, and around 250 metres for waste management facilities unless appropriate mitigation can be agreed. Where the proposal generates legitimate health concerns the Council may require a risk assessment to be undertaken as part of the planning process.
- 9.10 Where new non-waste development involving buildings which would normally be occupied is proposed within close proximity of a water recycling centre, the application should be accompanied by an odour assessment report, which considers existing odour emissions of the site at different times of the year and in a range of different weather conditions.

Development proposals which are located in an area where existing uses may generate significant noise or be otherwise disruptive ("bad neighbour" uses) must demonstrate that the proposed use would be suitable in that location.

Policy 47S - Pollution, disturbance and contaminated land

All development proposals will be required to:

- i. Prevent the emission of significant levels of pollutants into the soil, air or water and
- ii. Avoid noise giving rise to significant adverse impacts on health and quality of life or, where appropriate, mitigate and reduce its impact and
- iii. Avoid any significant impact of artificial light on local amenity. Details of any external lighting scheme required as part of a new development should be submitted with the application and
- iv. Reduce as far as practicable other potential impacts including from: vibration, dust, mud on the highway, smoke, fumes, gases, odours, litter, birds or pests and
- v. Be appropriate for their location, having regard to the existing noise, air quality, ground stability or pollution environment, including the proximity of pollutants, hazardous substances and noise generating or disruptive uses and
- vi. Remediate and mitigate despoiled, degraded, derelict, contaminated and unstable land so that it is suitable for its proposed use.

All minerals and waste development proposals will be expected to demonstrate that an adequate buffer zone exists between the proposed development and neighbouring existing or proposed sensitive land uses. The Council will resist development proposals within the buffer zone that could be adversely affected by the mineral or waste operation or could prejudice the ability of the operator to work the permission.

Developers are required to submit sufficient information to enable development proposals to be properly assessed.

Minerals and waste restoration policy

- 9.11 The Minerals and Waste Local Plan: Strategic Sites and Policies, 2014 explains the vision, objectives and strategy for minerals and waste. It also identifies strategic sites for minerals and waste development.
- 9.12 The Council is committed to achieving higher standards of restoration of mineral extraction and landfill sites. One way of minimising the impact of mineral and waste uses is to ensure that they are restored at the earliest opportunity and left in a safe state capable of sustaining an acceptable after use. On larger sites restoration will be required to be progressive in nature and to take place within a reasonable timescale so that only a portion of the whole site is disturbed by mineral extraction or waste disposal operations at any one time. Applicants will normally be required to submit an aftercare scheme for a period of five years following restoration to ensure that the

restoration scheme is maintained until it becomes naturally self-sustaining. In certain cases it may be appropriate to agree a shorter or longer period, depending on the nature of the restoration scheme.

9.13 Certain forms of mineral and waste developments may attract large number of birds, for example landfill sites or former sites restored to nature conservation. Proposals for sites which might have an impact on aviation safety will need to be rigorously assessed.

Policy 48 – Minerals and waste restoration policy

All proposals for minerals and waste development (including ancillary development) will, where relevant, be expected to:

- i. Include the high quality progressive restoration and aftercare of the site and
- ii. Be limited to the duration of the main operation and
- iii. Be carried out in a manner which will preserve or improve the long-term quality of soils and land and
- iv. Include an assessment of ground stability conditions before and after the completion of all site activities and demonstrate that there will not be any unacceptable adverse impacts and
- v. Include an assessment of the impact on aviation safety and demonstrate that there will not be an unacceptable adverse impact.

Waste

9.14 Government guidance expects local planning authorities when considering planning applications to ensure that sufficient provision is made for waste management, including adequate storage facilities at residential premises. The handling of waste arising from the construction and operation of development should maximise reuse/recovery opportunities and minimise off-site disposal. Policy 49 applies to all forms of development. The policy is intended to ensure that waste management issues are considered at the design stage, and that suitable measures are incorporated to minimise generation of waste and facilitate recovery of resources from waste. Detailed guidance on these matters, currently set out in a supplementary planning document, Managing Waste in New Developments, 2006, will be updated.

Policy 49 - Waste

Proposals that are likely to generate significant volumes of waste through the development or operational phases will be required to include a waste audit as part of the application. This audit should demonstrate that in both construction and operational phases of a proposed development, waste will be minimised as far as possible and that such waste as is generated will be managed in an appropriate manner in accordance with the waste hierarchy. In particular, the waste audit should include the following information:

- i. The anticipated nature and volumes of waste that the development will generate.
- ii. Where appropriate, the steps to be taken to ensure the maximum amount of waste arising from development on previously

- developed land is incorporated within the new development.
- iii. The steps to be taken to ensure effective segregation of wastes at source including, as appropriate, the provision of waste sorting, storage, recovery and recycling facilities.
- iv. Any other steps to be taken to manage the waste that cannot be incorporated within the new development or that arises once development is complete.

Water resources

- 9.15 Groundwater provides a third of the drinking water in England and Wales, and maintains the flow in many rivers. It is crucial that development does not cause contamination of these sources so that the water is safe for human consumption. The Environment Agency has identified source protection zones and maintains maps showing the three main zones: inner (zone 1), outer (zone 2) and total/ source catchment (zone 3) in addition to a range of sub-zones. The main area of source protection zones in the borough is located north-west of Bedford.
- 9.16 Certain activities represent an intrinsic hazard to groundwater. A precautionary approach should be taken even where the risk of contamination is low as the consequences may be serious or irreversible. Anyone considering development proposals within a source protection zone that could potentially affect groundwater should discuss them with the Environment Agency.

Policy 50S - Water resources

Development must not adversely affect the quality, quantity and flow of both ground and surface water. Development should avoid designated Source Protection Zones unless it can be demonstrated that there would be no adverse effect from the proposal.

Proposals involving non-mains drainage will only be considered acceptable where it can be demonstrated that it is not feasible to connect to an existing public sewer and that the proposal would not have a detrimental impact on ground or surface water.

Climate change adaptation and mitigation

9.17 Climate change represents a major challenge to our way of life and, alongside ensuring that development meets today's needs, comes a responsibility to future generations. The local plan promotes sustainable development, including using resources efficiently. The Climate Change Act, 2008 requires the country to reduce its greenhouse gas emissions by at least 80% (from the 1990 baseline) by 2050. The

Planning and Compulsory Purchase Act, 2004 requires local plans to include policies to tackle climate change. This is reflected in the Government's National Planning Policy Framework.

- 9.18 The two main policy responses to climate change are adaptation and mitigation. Adaptation seeks to reduce the risks resulting from climatic changes, for example, through the provision of flood defences. Mitigation seeks to reduce the causes of climate change, such as reducing greenhouse gas emissions from development. The Council will seek to secure adaptation and mitigation measures that conserve and enhance the natural environment, including landscape.
- 9.19 Development will be expected to address both adaptation and mitigation through water and energy efficiency, appropriate layout, design and landscaping, and the use of renewable energy. Flooding is addressed in the Infrastructure chapter. Policy 51S sets out the Council's strategic response to climate change.

Policy 51S – Climate change strategic approach

The Council will require the development and use of land and buildings to address climate change, adapting to anticipated future changes and mitigating against further change by reducing greenhouse gas emissions.

Water demand

- 9.20 Water resources are under pressure across the East of England. The Environment Agency classifies the Anglian Water supply region as an area of serious water stress. The gap between demand and availability is expected to widen in the future, both as a result of the changing climate and continued planned growth. Anglian Water forecasts that the water supply zone which includes Bedford borough will be in deficit from 2026/27. In order to manage this situation, Anglian Water's Water Resources Management Plan proposes a programme of water transfers, additional reservoir storage capacity and leak reduction. Lowering water consumption levels is a priority to offset resource development.
- 9.21 The Government has introduced an optional new Building Regulation standard that can be required through a local plan policy if it addresses a clearly evidenced need and its impact on viability has been considered. The Council can then apply the optional requirement as a planning condition on residential development proposals. This will be overseen by building control bodies (local authorities or approved inspectors). The optional requirement set out in the Building Regulation restricts water use to 110 litres per person per day whereas the normal requirement is 125 litres per person per day. Further information on water demand and supply is set out in the Council's Water Resources Technical Paper.

Policy 52 - Water demand

All new development will be expected to minimise the use of water. Unless it can be demonstrated that it would make the development unviable, new residential development will be required to achieve the higher water efficiency standard in the Building Regulations¹.

¹ As currently set out in Approved Document G: Sanitation, hot water safety and water efficiency, 2015 edition, DCLG October 2015.

Development layout and accessibility

9.22 The local plan can contribute to the efficient use of energy resources through its policies on the location and layout of development. The development strategy can facilitate the use of sustainable modes of transport, such as walking, cycling and public transport, particularly by avoiding dispersed development patterns and providing convenient access to local services. Furthermore, by ensuring that larger sites include a mix of uses and key facilities, the need to travel can be reduced. Taking account of development layout, building orientation, massing and landscaping can all contribute to minimising energy consumption.

Policy 53 - Development layout and accessibility

All development will be required to take available opportunities to integrate the principles of sustainable design and layout into proposals. Wherever possible development should:

- i. Be located and designed to provide convenient access to local services by foot, cycle and public transport, and
- ii. Use design, layout and orientation to maximise natural ventilation, cooling and solar gain, and
- iii. Incorporate landscaping and open spaces, including suitable street tree planting.

Energy efficiency

- 9.23 Government guidance indicates that councils may require compliance with energy standards that exceed the Building Regulations. The Council considers that new development should reduce greenhouse gas emissions and that setting local requirements for building sustainability is justified. Further information is set out in the Energy Efficiency Technical Paper.
- 9.24 Policy 54 applies to both residential and non-residential development, setting a higher requirement for larger residential developments in recognition of the scope for such developments to incorporate measures that would result in greater levels of energy efficiency. The policy does not apply to conversions and extensions to existing buildings.

Policy 54 – Energy efficiency

Energy efficient buildings will be required as follows:

- New residential development of fewer than 10 dwellings is required to achieve a 10% reduction in carbon emissions below the Building Regulation¹ requirement.
- ii. New residential development of 10 or more dwellings or on sites larger than 0.3 ha is required to achieve a 19% reduction in carbon emissions below the Building Regulation¹ requirement.
- iii. New non-residential developments larger than 500 m² floorspace are required to achieve a 10% reduction in carbon emissions below the Building Regulation¹ requirement.

These requirements will apply unless it can be demonstrated that they would make the development unviable. These requirements apply to new buildings and not to extensions or renovations.

¹ Currently Approved Document L1A: Conservation of fuel and power in new dwellings, 2013 edition and Approved Document L2A: Conservation of fuel and power in new buildings other than dwellings, 2013 edition. DCLG March 2014 (as amended).

Renewable energy schemes

- The Government's National Planning Policy Framework encourages local planning authorities to develop a strategy to promote renewable and low carbon energy developments, identify broad areas that may be suitable for the location of schemes and ensure that policies address any adverse impacts. The Council's Renewable Energy Resources Topic Paper provides evidence in support of the following policies.
- 9.26 When considering potentially suitable areas for renewable energy development, Government guidance advises local planning authorities to take account of the range of technologies that could be accommodated, the requirements of the technology and the potential impacts on the local environment, including from cumulative impacts. Furthermore, it will be important to set out the factors that will be taken into account when considering individual proposals in these areas.

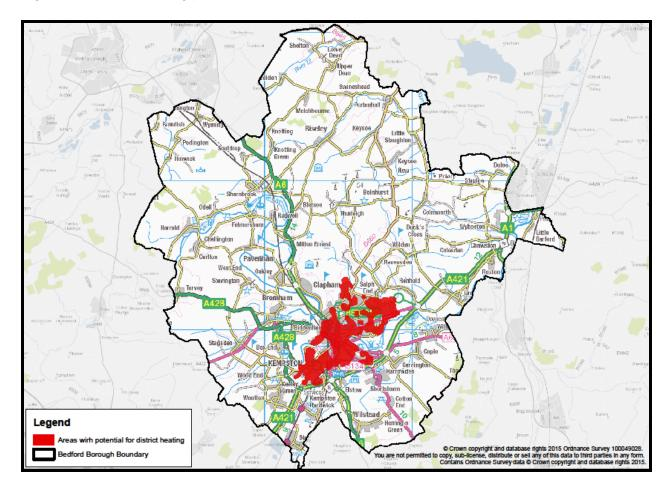
District heating

9.27 District heating consists of a network to deliver heat to multiple buildings from a central heat source. Heat is generated in an energy centre and then pumped through underground pipes to the building, which is usually connected to the network via a heat exchanger,

which replaces individual boilers for space heating and hot water. This is a more efficient method of supplying heat than individual boilers and consequently, district heating is considered to be a low carbon technology.

9.28 Though there are currently no district heating networks in the borough, Figure 11 shows those areas which are likely to have sufficient heat demand for the installation of a district heating system to be commercially viable and broadly corresponds to the Bedford / Kempston urban area. Opportunities may arise elsewhere, for example in connection with the proposed Rookery South energy recovery facility. Installing a district heating network is a major capital investment and Policy 55 is designed to enable new buildings to connect to a district heating network should one be developed in future.

Figure 11: District heating potential areas



Policy 55 - Renewable energy - district heating

Figure 11 shows where a district heating network is likely to be feasible in the future. Proposals for new built development in this area will be required to demonstrate how the layout of the site and design of buildings could accommodate connections to a district heating network when one is provided. Outside of the area shown on Figure 11 applications shall consider whether there are any specific opportunities arising as a result of the development to establish a viable district heating network.

Large scale wind energy

- In relation to large scale wind energy, the Council's methodology for considering broad locations that may have potential for development is explained in detail in the Council's Renewable Energy Resources Topic Paper. The methodology starts with the identification of areas with suitable wind speeds in the borough and then maps the constraints that would make a location unsuitable. These include built-up areas, roads, rail lines, major overhead transmission lines, heritage assets, nature conservation sites and woodland. The result is shown on Figure 12 which shows the broad locations which may have potential for large scale wind energy development. Areas within 5km of airfields are shown as having potential although special consideration should be given to the detailed siting of proposals in consultation with the relevant bodies, taking account of the height of wind turbines and the characteristics of radar installations. Other detailed considerations, including landscape and visual impacts, are not mapped but will be taken into account when individual proposals are considered.
- 9.30 It is emphasised that these are theoretical locations and do not imply the support of the Council for individual schemes. Any detailed proposal would require a planning application to be submitted to the Council for consideration. The factors that will be taken into account when considering such a planning application are set out in Policy 57.
- 9.31 Government guidance states that when determining planning applications for wind energy development local planning authorities should only grant planning permission if the site is in an area identified as suitable for wind energy development in a local plan and, following consultation, it can be demonstrated that the planning impacts identified by affected local communities have been fully addressed. The increasing size of the largest wind turbines is likely to result in greater landscape and visual impacts over a wider area and will need particularly careful consideration in the detailed siting of individual turbine proposals if they are to be acceptable.

Legend © Crown copyright and database rights 2015 Ordnance Survey 100049028.
copy, sub-license, distribute or sell any of this data to third parties in any form
Contains Ordnance Survey data © Crown copyright and database rights 2018

Figure 12: Broad locations with potential for large scale wind energy development

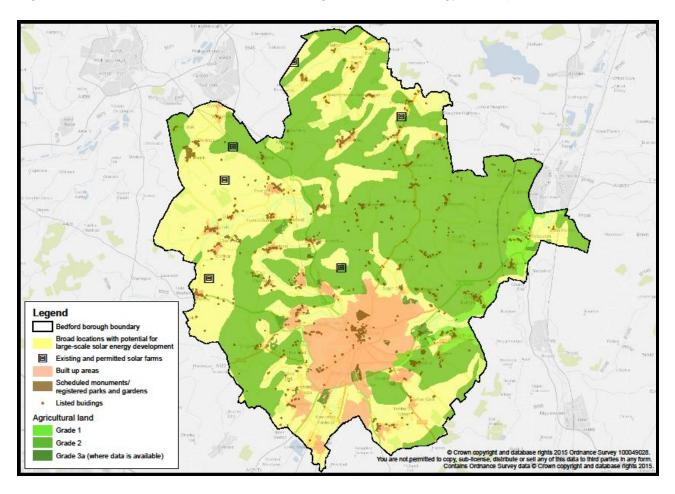
Large scale solar energy

9.32 In relation to large scale solar energy, the Council's methodology for considering broad locations that may have potential for development is explained in detail in the Council's Renewable Energy Resources Topic Paper. Government guidance states that proposals should make effective use of previously developed land and, where a proposal requires the use of agricultural land, poorer quality land should be used in preference to land of a higher quality. The methodology therefore identifies the location of the best and most versatile agricultural land, where it is known, as an area which is not suitable. Heritage assets have also been identified as unsuitable locations. This leaves

areas of lower quality agricultural land, existing built-up areas and other areas of previously developed land (which are not mapped because of their small size) as broad locations that may have potential for development for large scale solar energy. The result is shown on Figure 13. Other detailed considerations, including landscape and visual impacts, are not mapped but will be taken into account when individual proposals are considered.

9.33 It is emphasised that these are theoretical locations and do not imply the support of the Council for individual schemes. Any detailed proposal would require a planning application to be submitted to the Council for consideration. The factors that will be taken into account when considering such a planning application are set out in Policy 57.

Figure 13: Broad locations with potential for large scale solar energy development and constraints



Policy 56 – Renewable energy - broad locations suitable for renewable energy development

Planning permission will be granted for large-scale (>100kW) wind and solar energy development where proposals are within the broad locations shown on Figures 12 and 13, and where proposals satisfy the requirements of Policy 57 on general impact, together with any other relevant planning considerations.

- 9.34 For other potential renewable energy technologies, such as biomass, energy from waste and hydroelectricity, the Council has not identified broad locations that may be suitable for development. Further explanation is given in the Council's Renewable Energy Resources Topic Paper. Policy 57 sets out the factors that will be taken into account when considering any planning application for renewable and/or low carbon energy generation.
- 9.35 Government guidance makes clear that the need for renewable energy does not override environmental protections and the planning concerns of local communities. Sufficient weight should be given to landscape and visual impact concerns and particular planning considerations that relate to renewable energy technologies. The suitability of specific sites for development needs to be determined on an individual site basis, taking account of a range of relevant planning considerations. These are set out in Policy 57.

Policy 57 - Renewable energy - general impact

Proposals for development involving the provision of renewable and/or low carbon energy generation, including community energy projects, will be supported, subject to the acceptability of their wider impacts. As part of such proposals it shall be demonstrated that all of the following potential impacts (including cumulative impacts) have been fully addressed in consultation with affected local communities.

General impacts

- i. Context, visual appearance and landscape character.
- ii. Natural features, the natural environment, geology and biodiversity (including Natura 2000 sites).
- iii. Cultural features, historical and archaeological features, heritage assets and their settings.
- iv. Local land use, social and economic impacts.
- v. Surface and ground water.
- vi. Traffic and access.

Additional impacts for wind energy schemes

vii. Amenity impacts – disturbance, noise, electromagnetic transmissions, shadow flicker, reflected light.

- viii. Safety.
- ix. Aviation and defence.
- x. Construction, future decommissioning and restoration.

Additional impacts for solar energy schemes

- xi. Amenity impacts disturbance, noise, glint and glare.
- xii. Best and most versatile agricultural land.
- xiii. Aviation.
- xiv. Security measures.
- xv. Construction, future decommissioning and restoration.

Additional impacts for biomass and energy from waste schemes

- xvi. Amenity impacts disturbance, noise, vibration, dust, and odour.
- xvii. Pollution and air quality.

Applications for renewable energy schemes should be supported by sufficient supporting information to enable the effects of the proposal to be accurately assessed.

Developers should engage with local communities in order to seek to mitigate impacts, demonstrating that the wider environmental, economic or social benefits of the scheme outweigh any adverse impacts.

10. Housing

- 10.1 The Council's Strategic Housing Market Assessment Update and addendum (August 2018) establishes the full objectively assessed need for housing in Bedford for the period 2015-30 to be 14.550 dwellings. This includes an objectively assessed need for affordable housing of 4,188 dwellings over the same period equivalent to an average of 279 dwellings per year. This is a significant need which, as the Strategic Housing Market Assessment shows, means that 30% of households will require affordable housing.
- Affordable housing as defined by the National Planning Policy Framework 2012 comprised social rented, affordable rented and intermediate housing provided to eligible households whose needs are not met by the market. Eligibility is determined with regard to local incomes and local house prices. Affordable housing should include provisions to remain at an affordable price for future eligible households or for the subsidy to be recycled for alternative affordable housing provision.
- 10.3 In addition to the overall quantum of affordable housing provided the balance between affordable rented and intermediate housing is also very important. The Strategic Housing Market Assessment analyses income levels in relation to housing costs. On the assumption that all those who can afford social rent without housing benefit could afford shared ownership and that 35% of household income is assigned to housing costs there is a requirement for 78% of the affordable housing provided to be affordable rent.
- 10.4 The Council has undertaken a plan-wide viability study to test the ability of a range of housing scheme types likely to come forward in the borough to deliver affordable housing at the required levels. The study found that the target of 30% affordable housing with 78% affordable rent and 22% intermediate tenures is viable for most types of development. However in some locations with certain types of development there could be challenges in delivering the target. The Local Plan and SHMA were prepared under the NPPF 2012. The NPPF 2019 changed the definition of affordable housing and in order to bring this plan into line with the updated definition the reference to intermediate tenures in Policy 58S has been changed to "other forms of affordable housing". As defined in the NPPF 2019 Annex 2 b) –d) this includes intermediate rent, rent to buy and affordable home ownership.
- The maximum affordable rent that can be charged is 80% of the market rent. Many households who require Affordable Housing can only afford a rent at this level with assistance from housing benefit. The Council does not propose a general reduction on this percentage and benefit regulations change from time to time but consideration will be given to the access to benefit that will be available at the time that an application is considered.
- 10.6 In cases where the affordable housing quantum proposed is less than 30% or a tenure split is proposed which provides less than 78% of the affordable housing as affordable rented accommodation the Council will expect the application to be accompanied by a viability

appraisal which evidences this to the Council's satisfaction. The verification of viability appraisals will be undertaken by the Council at the applicant's cost.

- 10.7 The SHMA demonstrates that higher initial equity shares have a significant impact on affordability. The Council's preferred form of low cost home ownership is shared ownership which should be offered on the basis of a range of initial share purchases from 25% 80%.
- 10.8 Affordable housing will be required on sites which exceed 10 dwellings or 0.5 hectares. In all cases, in determining whether the threshold has been met the Council will take account of the net number of additional dwellings which are to be built.
- Due to the significant need for affordable housing in the borough and the fact that the Plan makes no allocations for villages below the level of group 2 villages in the settlement hierarchy it is important that where small scale development does come forward in the smaller settlements affordable housing is provided. The Plan wide viability work confirmed that in general terms there is no barrier in viability terms to the provision of affordable housing.
- 10.10 Where a commuted sum is deemed to be acceptable the formula for calculating commuted sums will be as set out in Appendix 4:

Policy 58S - Affordable housing

Sites of 10 or more residential units or 0.5 hectares or more will provide 30% affordable housing with 78% of the dwellings as social or affordable rented properties and the remainder (22%) as other forms of affordable housing.

Affordable rents will be 80% of open market rents but a lower percentage should be set where this would preclude access to housing benefit.

Shared ownership should be offered on the basis of a range of initial share purchases from 25% - 80%.

The size mix of the dwellings should reflect the overall nature of the housing scheme proposed, and take account of the needs set out in the Council's current Strategic Housing Market Assessment and other current sources of housing needs information.

Where on grounds of viability the total number of affordable dwellings or the affordable housing tenure split is proposed to be other than that outlined above the application should be accompanied by a viability assessment justifying the quantum and mix of affordable housing.

On sites providing a mix of affordable and market homes the Council will expect the affordable housing to be integrated within the market housing and affordable housing clusters should not exceed 15 dwellings and should not be readily distinguishable from market housing.

The policy will apply where a planning application could have been submitted for a larger site within the above policy threshold.

Other than in exceptional circumstances, affordable housing provision should be made on site rather than through the payment of commuted sums in lieu of provision.

Housing mix

- 10.11 Achieving an appropriate housing mix is an important element in seeking to create sustainable, inclusive and mixed communities. The key source of evidence for determining housing mix is the Council's Strategic Housing Market Assessment. It analyses the need for different sizes and types of dwellings recognising that households of different ages and different compositions will have differing needs. The Council has also undertaken work to assess the needs of three particular groups; older people, those with learning disabilities and those with mental health needs. Other Accommodation Strategies may be introduced during the lifetime of the Plan. The housing mix of individual schemes should be informed by these documents unless design and site constraints dictate otherwise.
- 10.12 Where affordable housing is provided it should reflect the overall nature of housing scheme proposed. For example, given that it is not possible to secure family houses on developments of apartments it is important that developments that are predominantly houses do provide affordable family houses. The affordable housing mix should also reflect the needs expressed through the Council's process of managing housing needs including transfers from existing social housing, homeless persons, housing register applicants and those with special needs.
- 10.13 The growth in the number of older persons' households is a key feature in the population and household change which is expected to occur in the period to 2030. During the Local Plan period over half (50%) of the overall population growth (12,300 persons) is projected to be aged 65 or over and almost a third is projected to be 75+ (7,800 persons, equivalent to 31%). This is particularly important when establishing the types of housing required and the need for housing specifically for older people.
- 10.14 The Government's reform of Health and Adult Social Care is underpinned by a principle of sustaining people at home for as long as possible. This was reflected in the recent changes to building regulations relating to adaptations and wheelchair accessible homes that were published in the 2015 edition of Approved Document M: Volume 1 (Access to and use of dwellings).
- 10.15 This introduces three categories of dwellings:
 - Category 1: Visitable dwellings Mandatory, broadly about accessibility to ALL properties
 - Category 2: Accessible and adaptable dwellings Optional, similar to Lifetime Homes

- Category 3: Wheelchair user dwellings Optional, Part M of the Building Regulations distinguishes between wheelchair accessible (a home readily useable by a wheelchair user at the point of completion) and wheelchair adaptable (a home that can be easily adapted to meet the needs of a household including wheelchair users) dwellings.
- 10.16 The Strategic Housing Market Assessment found that, considering the increase in households, two-thirds (11,600 out of 17,300 households) are likely to have household representatives aged 65 or over. This age group represents 63% of the growth over the 15 year period 2015-30 (8,300 out of 13,200 households) with 39% of the growth during this period having household representatives aged 75+. Given this context, the evidence supports the need for at least 49% of all dwellings to meet Category 2 requirements, providing that this does not compromise viability.
- 10.17 Around 1-in-30 households in England (3.3%) have at least one wheelchair user, although the rate is notably higher for households living in affordable housing (7.1%). The rates are also higher for older households and, given that the number of older person households is likely to increase over the period to 2030, the proportion of households needing wheelchair housing in future is also likely to be higher. The Strategic Housing Market Assessment found that the number of households likely to need wheelchair adapted housing in Bedford is likely to increase by just over 780 over the period, equivalent to around 6% of the overall Objectively Assessed Need. This comprises 470 households in market housing (5% of the market housing Objectively Assessed Need) and almost 310 households in affordable housing (7% of the affordable housing Objectively Assessed Need). The evidence therefore supports the need for a proportion of both market and affordable housing to be accessible for wheelchair users, and the Council should plan for a minimum of 5% of all market housing and 7% of affordable housing to meet Category 3 requirements. This approach is consistent with the NPPG advice at Paragraph 9 of ID: 63-009-20190626 updated on 26 June 2019 which states that planning policies for housing can set out the proportion of new dwellings which will be delivered to the various M4 standards. Part M of the Building Regulations sets a distinction between wheelchair accessible (a home readily useable by a wheelchair user at the point of completion) and wheelchair adaptable (a home that can be easily adapted to meet the needs of a household including wheelchair users) dwellings. Wheelchair accessible homes will only be required where the Council is responsible for nominating a person to live in the dwelling.
- 10.18 39% of the growth in households during the Plan period is households aged 75 or over. It is likely that many of these households would also be identified as needing specialist housing for older persons. The analysis of the needs of older people identified a need for up to 1,400 specialist older person housing units for households aged 75 or over, whilst the analysis of disability and mobility housing needs identifies a need for around 440 wheelchair adapted dwellings for households in the same age group.
- 10.19 Whilst not all households aged 75 or over needing wheelchair adapted housing will live in specialist older person housing, at any point in time it is likely that around two-fifths of those living in specialist housing will need wheelchair adapted homes. However, it is important to recognise that as individual household circumstances change, it is likely that some households will start using a wheelchair whilst living in specialist housing if their health deteriorates. On this basis, a higher proportion of specialist older person housing units will need to be

wheelchair adapted. The SHMA found that the evidence supports the need for a target for all specialist housing for older people to meet Category 3 requirements.

- In addition to policies to enable people to remain in their own homes policy should also support the provision of specialist accommodation. This can take the form of specialist housing (class C3) or care homes (class C2). Care homes are residential developments in which all the occupiers (or a member of an occupier's household) are in need of and provided with personal care. Access to care in specialist housing and the provision of care, including nursing care, in care homes are what enables the provision to be sustainable for older people as physical and mental capacities diminish. Developers are encouraged to seek pre-application advice to establish whether their proposal may be classified as classes C2 or C3. The Council's approach to differentiating between classes C2 and C3 is set out in paragraphs 10.21 and 10.22 below.
- 10.21 Extra care schemes (class C3) will generally have a more flexible approach offering self-contained homes to residents who may need care at the time that they take up occupation or may develop a need for care over a period. Many of these extra care (class C3) schemes will endeavour to maintain a balance between people with relatively high care needs and people with lower needs in order to enable informal community support.
- 10.22 Class C2 schemes will generally offer non-self-contained accommodation on a license with the fee paid including both accommodation and care costs. One of the core criteria for a scheme to be identified as a care scheme (class C2) is that at least one member of every household resident in the scheme is in need of care and will be contracted to receive and be in receipt of at least two hours care per week. The Health and Social Care Act 2008 (Regulated Activities) Regulations 2010 and the Care Quality Commission (Registration) Regulations 2009 define it as follows: "physical assistance given to a person in connection with:
 - eating and drinking
 - toileting (including continence management)
 - washing and bathing
 - dressing
 - oral care
 - the care of skin hair and nails (but not the care provided by a chiropodist or podiatrist)".
- 10.23 Care and support is also required by people who do not fall in to the older people category but have needs arising from physical disabilities, learning disabilities and mental health issues. Policy support should be given to larger developments making a contribution to meeting these needs.

Policy 59S - Housing mix

New housing developments will be expected to provide a mix of dwelling size and type to meet the identified needs of the community including families with children, older people, people wishing to build their own homes and people with disabilities and special needs in accordance with the Council's current Strategic Housing Market Assessment and other current assessments of housing need including the Older Person's Accommodation Strategy, the Learning Disabilities Accommodation Strategy, the Mental Health Accommodation Strategy and evidence in respect of the needs of other specialist groups.

- i. All developments of 500 dwellings or more in suitable locations, will be required to include self-contained older persons housing, and/or supported living accommodation in accordance with the Council's most up to date statement of need on older person's accommodation.
- ii. All developments of 100 dwellings or more in suitable locations, will be required to include specialist housing including the needs of those with a learning disability or mental health need in accordance with the Council's most up to date statement of need.
- iii. On sites of 3 or more dwellings 49% of all new residential development should meet Category 2 (Accessible and Adaptable dwellings) of approved Document M; Volume 1, and on sites of 20 or more dwellings a minimum of 5% of all market housing and 7% of affordable housing should meet Category 3 requirements.
- iv. All specialist housing for older people should meet Category 3 requirements.
- v. The Council will support Self Build and Custom Build housing developments.

Specialist housing

Policy 60 - Specialist housing

A proposal for self-contained specialist housing (class 'C3') will be supported where the management of the scheme supports the provision of care where residents require it either through direct provision or through a third party and it will:

- i. Be easily accessible to shops, services, community facilities, public transport and social networks
- ii. Appropriate to the needs of the occupiers and
- iii. Be integrated with the wider community and
- iv. Incorporate a mix of tenures including affordable homes in accordance with Policy 58S Affordable Housing and
- v. Facilitate a high quality of life for residents.

Care Homes

A proposal for a new residential institution or replacement or extension of an existing one (class 'C2') will be supported where:

- vi. At least one member of every household resident in the scheme is in need of care and will be contracted to receive and be in receipt of at least two hours care per week and
- vii. It is easily accessible to shops, services, community facilities, public transport and social networks and
- viii. Appropriate to the needs of the intended occupiers, staff and visitors and
- ix. The design meets or exceeds the standards set by the Care Quality Commission (or successors) regarding the safety and suitability of premises and
- x. The proposal will lead to an improvement in the quality of care provided in particular including the provision of nursing care.

Car ownership amongst supported housing client groups in affordable housing is lower than that for general needs housing. Where it can be evidenced that car parking at a level lower than the Council's adopted standards would fully meet the needs of the client group served by the development consideration will be given to a reduction in the parking requirement. Flood risk will be assessed in accordance with Policy 92, taking into account the particular considerations for safe access and egress for residents of specialist housing.

Self-build and custom housing

- 10.24 Self-build projects are defined as those where individuals or associations of individuals, including those in community-led projects, are directly responsible for the design and construction of their own homes. These may be traditional DIY self-build homes where the eventual occupiers carry out all or much of the project management; construction and finish or increasingly where the self-builder commissions all or much of the work employing others to carry out the actual build for them.
- 10.25 Custom build homes are where developers; builders or industry specialist "homebuilders" work with individuals or associations to deliver finished or shell homes to a pre-agreed bespoke design standard and quality of finish. The developer may provide a plot, manage the construction and arrange the finance for the new home as a package. Whilst this is therefore more of a hands-off approach for the final occupier, the home will still be tailored from initial inception to match an individual's requirements, within certain agreed parameters.
- 10.26 In both cases the instigator, funder and commissioner of the work, be they individuals or associations, must be the eventual occupiers of the new build or renovated home.
- 10.27 The Government "wants to increase the capacity and diversity of the housebuilding industry to build more high quality new homes faster and believes expanding the self-build and custom build sector will make an important contribution to this" (SI 2016 No.950).
- 10.28 Individuals commissioning and building, then occupying, self-build and custom build developments may gain exemption from Community Infrastructure Levy payments, subject to complying with certain conditions. This exemption the government believes, together with the energy, drive and potential "sweat value" invested, makes the sector competitive and provides diversity in delivery, both promoting cooperation with existing volume house-builders and encouraging the growth of specialist custom build suppliers through innovation in design and manufacture.
- 10.29 The Self-build & Custom Housebuilding Act 2015 introduced the concept of an individual's Right to Build and the requirement on Local Authorities to keep a register of both individuals and associations of individuals who are seeking serviced plots of land in their areas on which to carry out self-build and custom home build projects.
- 10.30 Regulations (SI 2016/ 950 & 1027) which came into law on the 31st October 2016 incorporate the changes effected by the Housing & Planning Act 2016, principally Section 2A which requires Local Authorities to grant sufficient planning permissions for serviced plots to meet annual register-evidenced demand and imposes a three-year time period for compliance, subject to a possible exemption in exceptional circumstances. Section 2A is intended to stimulate the sector by providing a ready supply of sites at market prices.

10.31 In addition, the regulations enable local eligibility criteria to be imposed through sub-division of registers and fees to be introduced to cover maintaining the register and the costs of meeting Section 2A.

The Council's register

- 10.32 The Council introduced its register in April 2016 and is monitoring the demand for serviced plots that has followed. A serviced plot is defined by the Act as a plot that has access to a public highway and ready connections for electricity, water and waste water, or that can be provided with these in specified circumstances or within a specified period (which will normally be 3 years to reflect a conditional planning permission). The Council already collects, in addition to the Government's statutory requirements, information on the local connection between those registering with Bedford Borough Council and seeking a plot, namely:
 - Those currently living in the borough
 - Those working in the borough
 - Those born (and raised) in the borough
- 10.33 The Council has the ability to sub-divide its register into two parts, giving priority to those who satisfy this local connection and who provide the target number for delivering appropriate planning permissions. When doing so it must also have regard armed services personnel and ex-service personnel (with a time limit applying to the latter) who are exempted from local connection criteria.

The Council's approach

10.34 The Council is keen to ensure that the self-build sector is supported and encouraged in Bedford by providing opportunities for it to become an established part of the local housing supply industry. It particularly wishes to encourage self-build and custom housebuilding that can meet the needs of those who require assistance in becoming established as new owner-occupiers locally or in competing in the owner-occupied housing sector. Self-build and custom build housing is not an alternative to affordable housing. Where the affordable housing requirement has been met opportunities to work with the development industry, including in the process of negotiating s106 agreements, are an important method of promoting self-build and custom build. The Council is also pursuing other means of providing sites through i) its own land ownership ii) its partnerships with other providers iii) as part of the negotiated housing mix (Policy 59S) iv) on rural exception sites and v) through Neighbourhood Plans.

Housing density and national space standards

10.35 In March 2015 the Government introduced Technical Housing Standards which set out optional requirements for the gross internal area of new homes taking account of the likely number of occupants. The suitability of a dwelling in providing the space needed for the expected

occupants is an important matter in seeking to ensure a high quality dwelling stock but the Council has not identified a particular need for the national standard to become a policy requirement in Bedford borough.

Provision for Gypsies and Travellers and Travelling Showpeople

10.36 The Council has undertaken a Gypsy and Traveller Accommodation Assessment which is based on the Government's 2015 definition of Gypsies and Travellers for the purposes of planning. The Gypsy and Traveller Accommodation Assessment identified a need for two additional Traveller pitches to be delivered in years seven and ten of the period covered by the assessment which runs from 2016. The study also identified a need for five Travelling Showpeople plots. Provision for the Gypsy and Traveller pitches requirements can be accommodated on the existing site at Kempston Hardwick and a site at Manton Lane is already allocated to make provision for the Travelling Showpeople plots.

Policy 61 - Provision of Gypsies and Traveller pitches and Travelling Showpeople plots

Provision will be made for at least 2 permanent Gypsy and Traveller pitches between 2015 and 2030, and at least 5 plots for Travelling Showpeople between 2015 and 2030.

Policy 62 - Kempston Hardwick Gypsy and Traveller site

Land at Kempston Hardwick will be developed for an additional 2 Gypsy and Traveller pitches.

Key principles of development include:

- i. Sufficient space to accommodate a static and touring caravan and hardstanding.
- ii. One day room per pitch.
- iii. A parking area close to the pitches.
- iv. Improvements to the site internal access road to service the pitches.
- v. Boundary fencing for each pitch.

Provision for need arising from unknown households

- 10.37 The Gypsy and Traveller Accommodation Assessment identifies that there is a potential need arising from unknown households. Any proposals for further Gypsy and Traveller or Travelling Showpeople sites in the borough arising from this potential need will be considered according to Policy 63 (Proposals for Travellers sites on unallocated land in the countryside).
- 10.38 In respect of those Gypsies and Travellers or Travelling Showpeople who do not lead a nomadic lifestyle according to the planning definition, the Council will continue to assess and plan to meet their needs, as part of its wider responsibilities to plan to meet the accommodation needs of its settled community.
- 10.39 The national Planning Policy for Traveller Sites requires plans to identify specific sites, or where not possible broad locations, where future need will be met.
- 10.40 Many Gypsies and Travellers express a preference for a rural location, which is on the edge of or closely located to a large town or city consistent with traditional lifestyles and means of employment.
- 10.41 If sites are delivered as affordable sites, they will count towards the affordable housing requirement of the development. However, provision could also be private, and sold or leased to Gypsies and Travellers, and tenure issues will be determined through site-specific negotiations and evidence of local need at the time of delivery.

Proposals for Gypsies, Travellers and Travelling Showpeople Sites on unallocated land outside settlement policy areas

- This policy will be used to assess planning applications for Gypsy and Traveller pitches and Travelling Showpeople plots which come forward on sites which have not been allocated through the local plan, often referred to as windfall proposals. The Gypsy and Traveller Accommodation Assessment identified that there is potential for additional need from existing households where such need could not be adequately assessed. Proposals for additional sites will be assessed using this policy. Applicants will need to demonstrate that they meet the definitions provided by the Government's Planning Policy for Travellers Sites.
- 10.43 Proposals for Gypsy and Traveller caravan sites are predominantly residential uses and will be acceptable within settlement policy areas where policies in the local plan are met; in particular in terms of the scale and design of development being appropriate to the settlement. Development outside settlement policy areas is tightly controlled, and applicants seeking planning permission for sites will need to demonstrate the need for a site in the borough.

- 10.44 The Government's Planning Policy for Travellers Sites establishes that the existing level of provision and need for sites, the availability of alternative accommodation, and the personal circumstances of the applicant are material considerations when considering planning applications.
- 10.45 Issues of sustainability apply to Gypsy and Traveller and Travelling Showpeople sites, emphasised by government policy. National planning guidance also requires that local planning authorities very strictly limit new traveller site development in open countryside that is away from existing settlements.
- 10.46 Sites must be sited in locations that provide a safe environment for the occupants including in terms of their general health well-being, and should avoid locations in the vicinity of dangerous roads, railway lines, water bodies, or power lines unless impacts can be satisfactorily mitigated. The use of unstable or contaminated land, or hazardous areas will not be permitted unless appropriate mitigation can be achieved. Sites must also appropriately address flood risk. Caravans and mobile homes intended for permanent use will not be permitted in areas of a high probability of flood risk or on the functional floodplain or where sites would increase risk of flooding elsewhere.
- 10.47 Proposals will need to be served by a vehicular access point which adheres to the highway authority's guidance and standards. There will also need to be sufficient capacity in the local highway network to accommodate the development.
- 10.48 Travelling Showpeople sites differ in that they need to provide secure, permanent bases for the storage of equipment when not in use.

 Most Showpeople need to live alongside their equipment, so sites must be suitable for both residential and business use, and be capable of accommodating equipment which is sometimes large. Care needs to be taken that such sites are appropriately designed and located in order to avoid nuisance to neighbouring uses.

Policy 63 - Proposals for Travellers sites on unallocated land in the countryside

Planning permission for Gypsy, Traveller and Travelling Showpeople sites on unallocated land in the countryside will be granted where:

- i. The Council is satisfied that the applicant has adequately demonstrated a clear need for a site in the borough, and the number, type and tenure of pitches proposed, which cannot be met by a lawful existing or available allocated site; and
- ii. Adequate schools, shops and other community facilities are within reasonable travelling distance and preferably can be reached safely by foot, cycle or public transport; and
- iii. The needs of residents of the site can be met appropriately by local facilities and services without placing undue pressure on them;
- iv. The number and nature of pitches provided on the site is appropriate to the site size and location, and will address the identified need;
- v. The site would not present unacceptable adverse or detrimental impact on the health, safety and living conditions of the residents of the site by virtue of its location;

- vi. The site, or the cumulative impact of the site, in combination with existing or planned sites, would respect the scale of, and not dominate, the nearest settled community;
- vii. The site, or the cumulative impact of the site in combination with existing or planned sites, would not have an unacceptable adverse impact on the amenity of surrounding land uses, the countryside and landscape character, village character, historic environment or biodiversity interests (including on Natura 2000 sites as a result of water pollution), or from traffic generated;
- viii. The site location would not have an unacceptable adverse impact on the effectiveness and amenity of existing or proposed public rights of way;
- ix. Sites for Travelling Showpeople must also be suitable for the storage, maintenance and testing of items of mobile equipment.

Flood risk will be assessed in accordance with Policy 92, taking into account the particular considerations for safe access and egress for residents of travellers' sites.

Design of Gypsy and Traveller Sites, and Travelling Showpeople Sites

- 10.49 This policy addresses specific design principles that should be met by all new Gypsy and Traveller sites or Travelling Showpeople sites.

 The Government has published specific guidance relating to the design of Gypsy and Traveller pitches (Designing Gypsy and Traveller Sites Good Practice Guide) which should be considered when applying for planning permission.
- 10.50 Gypsy and Traveller caravan sites are predominantly residential uses. Any employment uses would require planning permission, and could therefore be considered on their merits in the particular location. However, Travelling Showpeople may require space for the storage and maintenance of large pieces of equipment. The site design and layout should ensure the amenity and safety of residents is protected by locating non-residential uses away from the residential and communal areas.
- 10.51 The site design and layout should ensure the safety and security of residents. If external lighting will help achieve this, it should be designed into the proposal at the outset to ensure it is the minimum required and appropriate for the location. Safe access to, and movement within, the site for pedestrians, cyclists and vehicles is essential, as well as ensuring access is retained at all times for emergency vehicles and servicing requirements, including refuse collection.
- 10.52 Sites must be capable of being serviced by all necessary utilities in order to provide an appropriate residential environment. Foul drainage to a public sewer should be provided wherever possible. Where foul drainage to a public sewer is not feasible sites will only be permitted if proposed alternative facilities are considered adequate and would not pose an unacceptable risk to the quality or quantity of ground or surface water, pollution of local ditches, watercourses or sites of biodiversity importance. Sites must incorporate appropriate measures for

surface water drainage, utilising sustainable drainage systems where practicable.

- 10.53 Each pitch should be designed to provide appropriate accommodation for a household, and should normally allow for the siting of at least one trailer / mobile home and a touring caravan and space for car parking. Transit site pitches, providing short term accommodation, are likely to be smaller, as national design guidance states, each pitch should be capable of accommodating touring caravans, rather than space for a static caravan.
- 10.54 Proposals for family sites, such as to accommodate an extended family with a number of caravans, will be required to establish the number of pitches the site is capable of providing if it were occupied by separate family units, in order that the impacts of a site are fully considered.
- 10.55 The number of parking spaces will be considered against car parking standards contained in the development plan, based on the anticipated number of residents. If appropriate planning conditions will be applied to any planning permission, restricting the parking of larger vehicles or the number of commercial vehicles.
- 10.56 Built development in the countryside will be kept to the minimum required in order to minimise harm to the surrounding area. Amenity blocks, which typically include kitchen and bathroom facilities, will be considered on their merits and must be compatible with the scale of development and the pitch on which it is to be accommodated. Energy and water efficiency of built development should be considered, reflecting policies contained elsewhere in the development plan. All private and communal buildings will need to comply with mobility standards as required by building regulations.
- 10.57 Proposals for stables will be considered on their merits. Sites will need to include sufficient space to exercise horses or be readily accessible to local bridleways and other permitted rights of way.
- 10.58 Improvement or provision of infrastructure may be necessary to make the development acceptable in planning terms.
- 10.59 It is important to ensure that children have safe access to space for play. This could either be in the form of a designated play space or in the form of gardens attached to individual pitches.

Policy 64 - Design of Gypsy, Traveller and Travelling Showpeople Sites

Proposals for Gypsies and Traveller sites and Travelling Showpeople sites will be granted planning permission where they are of a good design layout, have regard to government good practice guidance, and where:

i. The proposal clearly demarcates the site and pitch boundaries using appropriate boundary treatment and landscaping

- sympathetic to, and in keeping with, the surrounding area. There should also be clear delineation of public communal areas and private space, and between residential areas and any non-residential areas;
- ii. Site design takes account of the needs of residents, and provides an appropriate pitch layout that ensures security and safety of residents, and allows ease of movement, whether walking, cycling or driving;
- iii. There is safe access for pedestrians, cyclists and vehicles, including for turning and parking, vehicles towing caravans, emergency vehicles and servicing requirements, including waste collection;
- iv. All necessary utilities can be provided on the site including mains water, electricity supply, drainage, sanitation and provision for the screened storage and collection of refuse, including recyclable materials;
- v. The site is not located on contaminated land, unless the land is capable of adequate amelioration prior to occupation;
- vi. The proposal would avoid any unacceptable adverse or detrimental impact on the health and living conditions of the residents of the site or on neighbouring uses, including as a result of excessive noise, dust, fumes, lighting, traffic generation or activity;
- vii. Built development in the countryside is kept to the minimum required, in order to minimise harm to the surrounding area. Any amenity buildings proposed are of an appropriate scale and reasonably related to the size of the pitch, and are of an appropriate design for the location;
- viii. Pitches should be an appropriate scale for the size and number of caravans to be accommodated, without over-crowding or unnecessary sprawl at an appropriate density;
- ix. Either provision of space for play should be made or gardens should be provided.

Other development in the countryside

Reuse of rural buildings in the countryside

- 10.60 This policy concerns buildings which are redundant, or disused or underused which have not been made vacant for the sole purpose of complying with the policy criteria. A number of permitted development rights apply to existing buildings in the countryside. These rights lie outside of the control of the local plan.
- 10.61 Planning permission will only be granted where buildings are not temporary in nature or the result of a temporary permission. Buildings to be converted should be structurally sound for the proposed use and proposals which require significant extension, alteration or major reconstruction will be not acceptable. Structural surveys may be required in order to demonstrate that a building is structurally sound. Proposals which would involve rebuilding, rather than conversion, will be regarded as new buildings in the countryside and will not be permitted under this policy. Buildings constructed of temporary or short-life materials, and which are derelict and in an advanced state of disrepair, are not considered suitable for re-use.

10.62 Exceptionally the Council may permit the reuse of a derelict building if the applicant can demonstrate that dereliction was the result of severe accidental damage or accidental destruction for example, by fire, in the past two years.

Policy 65 - Reuse of rural buildings in the countryside

The Council will grant planning permission for the conversion of a building in the countryside where it can be demonstrated that the building is:

- i. Redundant or disused and
- ii. Not a temporary or mobile structure and has not been demolished or abandoned and
- iii. Not in such a state of dereliction or disrepair that significant reconstruction would be required; and
- iv. Structurally capable of being converted for the proposed use; and conversion works would not involve major reconstruction or significant extensions and
- v. Where the building is suitable for modern agricultural practice it would not give rise to a further need for another building to fulfil the function of the building being reused and
- vi. Inherently suitable, in terms of its size, design and construction for the intended re use to be achieved without the need for complete or substantial reconstruction and
- vii. The proposal would lead to an enhancement of the immediate setting; and
- viii. Any extension or alteration would not increase the impact of the site /use on the surrounding countryside; and
- ix. Any curtilage required is not excessive in size and should relate well to the existing building and landscape; and
- x. The architectural and historic interest and significance of any designated or non-designated heritage asset will be considered in accordance with Policy 41S; and
- xi. There would be no adverse impact on biodiversity including Natura 2000 sites in accordance with Policy 42S.

The replacement and extension of dwellings in the countryside

- 10.63 A replacement dwelling should be positioned within its plot where it would result in no material harm, including to the local landscape or amenity. Further impact considerations are set out in Policies 31-34 relating to the impact of development.
- 10.64 In relation to extensions to existing buildings, the size and design of the proposal should respect the existing building and not result in the property becoming more visually intrusive in the countryside. The Council will consider the size of the proposal compared with the existing building, the size of the resultant building and whether it would be out of scale with its plot. The cumulative impact of incremental extensions can significantly alter the impact of the original building over time. In considering an application for an extension, account will be taken of previous extensions to the building.

Policy 66 - The replacement and extension of dwellings in the countryside

Replacement Dwellings

A proposal for the replacement of a dwelling in the countryside will be supported where:

- i. It would lead to a clear enhancement of the immediate setting; and
- ii. It is within the curtilage of the original building, and
- iii. It is positioned within the site where it would result in no adverse impact, including to the local landscape, and
- iv. It is of a similar size and scale to the original building.

Extension of dwellings

A proposal for the extension of a dwelling in the countryside will be supported where:

- v. The extension reflects the architectural character, size and scale of the original dwelling; and
- vi. The proposal has no adverse effect on the character and appearance of the area.

A proposal for the creation or extension of ancillary domestic buildings will be supported where:

- vii. It is not used for any other purpose other than the enjoyment of the existing dwelling or as a residential annex to the dwelling and
- viii. The design and size of the proposal is in keeping with the existing dwelling and
- ix. The proposal has no adverse effect on the character and appearance of the area and /or historic environment in accordance with Policy 41S.

Affordable housing to meet local needs in the rural area

- 10.65 Given the significant need for affordable housing in the borough as a whole it is important that affordable housing is brought forward in the rural area. There are a number of ways in which this can be achieved; firstly through the allocations made in this plan and forthcoming Neighbourhood Plans and secondly through the operation of Policy 67.
- 10.66 In addition in order to facilitate the provision of affordable housing specifically for local needs the Council will support rural exception sites. Such sites can be located in areas where housing development would not normally be encouraged on the basis that development proposals meet identified need for 'qualifying persons'. Qualifying persons are those whose housing needs are not met by the market who live in, or are employed in or have close connections with the relevant village or Parish or an immediately neighbouring parish. Any proposal for local needs housing will needed to be fully evidenced and the scale and nature of the housing need should be set out in an up

to date survey. An up to date survey is defined as one which is less than five years old on the date of submission of a full or reserved matters application.

10.67 In cases where the local needs are fully justified, to help facilitate the delivery of the affordable housing the Council will allow up to 40% of the gross internal area of the dwellings (including garage space) to be used for the provision of market housing or plots suitable for custom or self-build homes tailored to meet locally generated need.

Policy 67 - Affordable housing to meet local needs in the rural area

Exceptionally, planning permission will be granted for residential development on sites where at least 60% of the gross internal area (including garages) of the homes proposed provide affordable housing to meet identified local needs. Within the defined area of need and subject to environmental constraints, sites should be identified in accordance with the following search sequence:

- i. Within a settlement with a settlement policy area or within a designated small settlement.
- ii. Immediately adjoining a settlement with a settlement policy area or a designated small settlement.
- iii. Within or immediately adjoining the built up area of any other settlement not covered above.

Planning permission will only be granted where:

- iv. Local housing need is evidenced by an up to date survey and the number, size, design, mix and tenure of the dwellings are appropriate to meet the identified local need; and,
- v. The site meets the locational criteria set out above; and,
- vi. The development contributes positively to the character of the settlement, maintains landscape character, does not lead to coalescence with other settlements and protects and where appropriate enhances the historic environment and,
- vii. The proposed site is well related to the built up area of the settlement and the scale of the scheme is appropriate to the structure, form, character and size of the settlement; and,
- viii. The affordable housing proposed is to be owned and managed by the parish council, registered provider, community land trust or other similar organisation; and,
- ix. The affordable housing is provided in perpetuity for qualifying local people.

Where all of the above criteria are met the remainder of the site (up to 40% of the gross internal area including garages) of the homes proposed may be made available for open market housing or plots suitable for custom or self-build homes tailored to meet locally generated need.

Accommodation for rural workers

There may be instances where it is necessary for a new dwelling to be built in the countryside to meet the need for a worker to be accommodated on site, such as for an agricultural, forestry, horse breeding and training, livery or equivalent use. In general, given that the borough's characteristics are such that most agricultural and other countryside-based enterprises are reasonably accessible to settlements, the Council will require applicants to demonstrate that the need cannot be met through (for example) call out or the provision of casual overnight accommodation rather than a full time residence. The removal of agricultural ties to dwellings in the countryside will only be permitted where it can be demonstrated that the business linked to the dwelling has ceased to exist or that the business has permanently changed its operation so that it no longer requires the linked dwelling.

Policy 68 - Accommodation for rural workers

Planning permission will be granted for rural workers' dwellings in the countryside where:

- i. The dwelling is necessary to sustain the functioning of an established economically viable agriculture, forestry or other rural enterprise and
- ii. Evidence is provided to demonstrate that all alternative accommodation options including the conversion or replacement of existing buildings in the surrounding locality have been explored and no satisfactory alternative means of providing accommodation has been identified and
- iii. The dwelling is of a size and cost commensurate with the established functional requirement for the enterprise

Where proposals involve new rural enterprises the dwelling should for the first three years take the form of a caravan or other type of temporary accommodation on the site.

Permission for permanent dwellings will be granted to support existing rural enterprises on well-established units in order to provide accommodation where there is a demonstrable agricultural justification.

The removal of agricultural occupancy restrictions will be permitted where:

- iv. The dwelling is genuinely surplus to the current and foreseeable future needs of the rural enterprise concerned and
- v. There is no evidence of a continuing need in the surrounding locality for housing for persons employed or last employed in agriculture, forestry or other rural enterprise or their relevant dependants and
- vi. The dwelling has been widely marketed on terms reflecting its occupancy condition normally for at least 12 months or an appropriate period as agreed with the local planning authority and no interest in occupation has been indicated.

11. Economy

- 11.1 The economy of Bedford is diverse and generally vibrant. The borough has a skilled workforce, an above average rate of employment and high proportion of 'top level' occupations. Bedford benefits from good strategic connections to nearby economic centres, such as Milton Keynes and Luton, yet the labour market is very self-contained with about 70% of the population working within the borough. Based on Census data, the key employment sectors in Bedford based on comparison with the regional and national average, are Wholesale and Retail Trade, Education, and Public Administration and Defence. Despite having a skilled workforce, fewer residents are employed in skilled sectors such as Finance and Insurance Activities, Professional, Scientific and Technical Activities, and Information and Communication. This suggests that of the 30% of the population who work outside the borough, a higher proportion may be from 'top level' occupations.
- 11.2 The functional economic and market area within which the borough operates is not singular, with the reach and relationship between Bedford and other local authority areas stretching from the M25 in the south to Daventry in the north, along the M1 corridor as well as far east as Cambridge. However, in labour market terms there is much narrower, local focus, with relationships primarily extending into the neighbouring boroughs, with the exception of some commuting to London. The functional economic market area is defined by a complex set of business, market and people dynamics.
- An Economy and Employment Land Study was prepared in 2015 to provide background evidence for the Local Plan. Although the Bedford borough economy as a whole was explored the main focus of the study was current 'B' class employment land supply and need for additional floorspace in the future. Over the Plan period, 63% of jobs growth is predicted to be in the non-"B" class uses sector, whereas 37% of growth is predicted to arise within the "B" use classes which traditionally require site specific allocations to ensure that appropriate sites are provided. The study's estimates have subsequently been updated to reflect latest forecasts and now indicate a requirement for 6,900 additional jobs in the borough between 2015-2030.
- 11.4 Information about future sector growth forecasts and other information is set out in the Economy and Employment Topic Paper (Sept 2018).
- 11.5 Existing and allocated employment sites have been evaluated alongside calculations to the amount of employment land needed to meet the "B" use class jobs target taking into account likely future losses. The assessment included sensitivity testing to test the impact of delivery at low occupational and development densities, a lower plot ratio and the impact of a different distribution of employment growth between the "B" use class sectors.

- 11.6 The land supply requirement for "B" class uses identified on the basis of the latest EEFM 2017 employment forecasts (EEFM 2018) varies between 43 ha and 85 ha depending on the assumptions applied. Provision towards meeting that requirement already existing in the form of outstanding planning permissions and employment land allocations carried forward from the Allocations and Designations Local Plan 2013. These were re-appraised to check that they are still suitable, available and achievable. Overall supply currently amounts to 198 ha of which 58% (113ha) remain uncommitted.
- 11.7 The Council's view is that the current land supply figure of 198 ha, which is much higher than the base requirement and some of the scenarios tested, would be an appropriate level of provision for the following reasons:
 - Job growth in the last decade has been lower than envisaged in the Core Strategy and Rural Issues Plan 2008 due to a period of recession.
 - The proportion of jobs outside the traditional B1, B2, B8 use classes is significant and whilst employment land requirements reflect the land requirements from "B" use classes it is recognised that there will be increased pressures for the use of employment sites for non "B" class employment generating purposes, whatever the policy context.
 - The government introduced permitted development rights allowing changes of existing offices to residential which has and will continue to reduce the stock of office floorspace in the borough. Recent legislative changes will allow the loss of small warehousing and light industrial units for a specified period.
 - The overall figures do not take into account supply led logistics opportunities arising from Bedford's position on the north-south/east-west strategic road network.
 - To maintain the attractiveness of the borough to potential residents, to sustain growth, and to maintain the status quo in terms of commuting the borough will need to attract a range of new employment opportunities.
 - Low occupational and development densities have been a significant feature of recent development.
- 11.8 Sufficient land will be identified in the period to 2030 to provide for a minimum of 6,900 net additional jobs.

Policy 69S – Amount and distribution of employment development

- i. A minimum of 6,900 net additional jobs will be provided to 2030.
- ii. The main focus for jobs growth will be the urban area of Bedford and Kempston and on the employment sites that are already allocated in the development plan.
- iii. Applications for 'B' use class employment on sites that are not allocated will be determined in accordance with Policy 72S. Proposals for non B use employment on key employment sites will be determined in accordance with Policy 70.

Employment sites – classification of employment sites

- 11.9 Those employment sites in the borough that accommodate mainly "B" class employment uses (offices, industrial, warehousing and distribution) have been reviewed and three key employment sub markets are identified Bedford Urban Centre, Strategic Road network and Bedford Rural Area. Existing sites in each of these sub markets have been appraised and are divided into categories for future action. The amount of employment space, its type and nature, and quality is identified. Strategic issues/challenges and opportunities are also considered and categorised into 4 groups advising on future action:
 - Protect and Maintain
 - Protect and Enhance
 - Protect and Develop
 - Monitor and Manage
- 11.10 Sites classified as "Protect and Maintain" are broadly fit for purpose with a large proportion of floor space (particularly for industrial and distribution uses) likely to meet ongoing requirements. A significant number of existing employment sites should be protected and maintained in their current form and function. The Council would support investment and improvement in stock provision over the Plan period to ensure these key sites continue to meet the needs of businesses and sectors within the borough. This protection of existing employment sites will require management of the increasing presence of non-B class activities within the sites.
- 11.11 Sites classified as "Protect and Enhance" will play the primary role in supporting economic development and growth by offering attractive and available opportunities for the development of additional land and sites to retain and support expansion of existing occupiers, as well as helping to secure new inward investment. Key growth sectors will include "Research and Development", "Land Transport", "Business & Professional Services" and "Computer Related Activities". Whilst in general the stock of employment space within the employment sites is fit for purpose and meets current occupier requirements there are some areas of weaker provision which are unfit for purpose and that could be redeveloped for employment uses to strengthen the offer that the key employment sites provide.
- 11.12 Sites classified as "Protect and Develop" are allocated sites that are undeveloped or part developed. These will play a central role in attracting additional growth and accommodating business expansion and inward investment. These sites can significantly enhance the portfolio of land and floor space for the borough.
- 11.13 It would be impractical to show all existing class 'B' employment sites in the borough on the Policies Map so the designation is restricted to the larger sites and clusters of 3 ha in both the urban and rural parts of the borough. The following policies however apply to all sites irrespective of size. The category of sites is given in the Employment Land Study.
- 11.14 The following policy for key employment sites relates to sites within the protect and enhance and protect and maintain and protect and develop categories.

Policy 70 - Key employment sites

The role and function of key employment sites which contribute to the economic function of the borough will be protected and further extension of employment uses and investment in premises will be supported. The development or redevelopment of land and premises within these key employment sites for purposes other than business, general industrial and storage and distribution (as defined by Use Class B1, B2 and B8 of the Town and Country Planning (Use Classes) Order) will only be supported where it can be sufficiently demonstrated that:

- i. The development would be ancillary or complementary to the existing or proposed 'B class' activities of the employment area, and
- ii. The proposal, cumulatively with other non-B class uses, is proportionate in scale to the overall defined employment area to ensure that it would not detract from the site's primary employment purpose, and
- iii. There is no unacceptable impact on the operation of the defined wider employment area, and
- iv. The proposal would not have an adverse amenity impact.

Non B class uses

- 11.15 Whilst some non-B class activities can co-exist with B class businesses others will have adverse impacts, such as traffic, parking or creating "bad neighbour" relationships. Sui generis uses similar in character to "B" class uses may be acceptable within employment sites, provided that they generate employment which is quantitatively and qualitatively comparable to uses within B1- B8 Use Classes and do not comprise large areas of outdoor storage or retail use which is more appropriately located elsewhere.
- 11.16 Within business parks and industrial estates proposals for one or two additional complementary uses such as hotel, restaurant, small local shop that will support larger employment areas may be viewed favourably provided their scale complements and does not detract from the functioning of the employment area. Trade counters and retailing from employment premises should be restricted in their scale and nature to be ancillary to the main operation of the B1/B2/B8 business. Planning conditions may be imposed to ensure that the use remains ancillary.

Proposals on other employment sites

11.17 The "Monitor and Manage" category is applied to sites that may not continue to meet the needs of businesses in the future as they are likely to reach the end of their functional life within the Plan period. On some sites the business operations do not relate positively to their surroundings and redevelopment would not benefit the neighbouring activities. A number of urban sites are seeing increased development of residential properties on neighbouring sites which has eroded the employment character of the wider area. In the future this may put off occupiers who may feel their operations would create conflicts and cause neighbours to complain. The long term loss of

these sites would not fundamentally undermine the economic performance or potential of the borough, however alternative uses will not be supported until it can be demonstrated they are no longer fit for purpose.

11.18 The following policy relates to monitor and manage employment sites.

Policy 71 - Other employment sites

Outside key employment sites, the redevelopment of existing "B" class employment sites within the 'monitor and manage' category to "B" class uses or alternative non "B" class employment generating uses will normally be supported subject to compliance with other policies of this plan and suitable mitigation of harmful impacts.

The redevelopment of "B" class employment land and premises for non-employment uses will be supported provided:

- i. The proposal would not prejudice the efficient and effective use of adjacent employment premises, and
- ii. It has been sufficiently demonstrated that the site is no longer needed for employment.

Assessment of new employment proposals for "B" use class uses

- 11.19 Future economic growth in the borough can only be successfully delivered if there is sufficient land available in the right place to allow for business growth and innovation during the plan period. Since the Economy and Employment Land Study was carried out the Council has resolved to grant planning permission for a significant 63ha site for B8 and ancillary B1 and B2 uses at Wixams northern expansion area in addition to the 2013 employment allocations.
- However the Council is keen to support the growth of key business sectors including financial, business and professional services in the urban core, and manufacturing and advanced technology, food and drink manufacturing and research and development particularly related to the science/ knowledge based economy in order to encourage the provision of higher skilled jobs. Some of these sectors would benefit from the availability of modern smaller scale open B1 units of 100-200 sq. m (1,000-2,000 sq.ft) for which land is readily available. It is therefore not intended to allocate additional sites in the plan specifically for "B" class uses which could divert pressure away from developing the sites already allocated.
- 11.21 Bedford borough benefits from good transportation access via the A1 and A421 which provide links to both north-south routes (to London and Peterborough) as well as east-west routes (to Cambridge and Milton Keynes). Accessibility will be further enhanced following the delivery of major infrastructure projects including the A1/A421 junction improvements and the Oxford to Cambridge Expressway.

- 11.22 The Economy and Employment Study recognises that whilst the stock quality in the vicinity of Bedford borough's strategic road network is good, there is significant scope for intensification and growth of employment uses. Modern development trends for logistics activity in particular rely on direct access to the strategic road network that would provide quick and efficient links to destinations. To enable the Council to respond to new employment opportunities in the vicinity of the strategic road/rail network and in particular the potential of the Cambridge-Milton Keynes-Oxford knowledge economy (needs currently unforeseen that may arise during the plan period), the local plan includes a policy against which such proposals will be assessed.
- 11.23 In addition new and emerging trends may mean that the borough's current portfolio of sites and buildings may be inadequate. For example, promoters of recent B8 employment sites in the borough have been seeking approval for units that are considerably larger and higher than existing units, and not all of the existing sites may be suitable for buildings of this scale. This trend is likely to continue if the borough is to compete with the offer along the M1.
- 11.24 In locations close to the strategic road network additional employment development may be appropriate, particularly B8 distribution and warehousing uses.
- 11.25 The height and massing of buildings and their impact on the landscape will be a particularly important consideration.
- 11.26 Policy 72S seeks to provide flexibility so that the local plan can respond to a quickly changing employment market and so that the Council can respond positively to inward investment opportunities. The focus will however remain on the delivery of allocated employment sites.
- 11.27 The policy is also intended to address the need for employment development of a strategic scale and so will apply to proposals of 5ha and above.
- 11.28 The following criteria will also provide a framework for assessing any additional allocations which may need to be made in the Plan period:

Policy 72S - Additional strategic employment development

Proposals for new "B" use class development on sites of 5 ha and above, not previously allocated for such a use will be supported subject to meeting all of the following criteria:

- i. It has been demonstrated that there is no availability of land to meet the requirements of the business/industrial sector within existing or allocated employment sites, and
- ii. There is a demonstrable demand and need at the proposed location, and
- iii. It has been demonstrated that the proposal provides a high quality development that would bring significant economic benefits to the borough by widening the employment offer in terms of job opportunities and/or skills involved, and

- iv. The proposal is adjacent to the strategic transportation network by road or rail; and is well located for borough residents i.e. in accessible locations by a range of transport modes, and
- v. Delivery of additional strategic warehousing and logistics facilities will not result in an over concentration in the market or the proposed location, and
- vi. Appropriate mitigation of any landscape biodiversity (species or habitats) or heritage impact can be achieved in order to provide a development which respects its surroundings, provides sufficient landscaping/green infrastructure and accords with Policy 41S.

Wyboston Lakes

- 11.29 The Economy and Employment Land Study recognised that one of the most important current sources of jobs growth is in the non B class uses some 55% of employment growth. These include jobs in local services including built leisure and recreational facilities many of which have no particular locational requirements as long as they are generally close to centres of population and/or a range of other businesses. These kinds of facilities will generally not require a specific allocation or protection and 'B' class employment sites not identified for protection may be appropriate for these uses.
- 11.30 In policy terms Wyboston Lakes is in the countryside but it is in close proximity to the A428 and A1 transport corridors as well as the urban area of St Neots. The site's location provides an important opportunity for both London, Peterborough north/south connections as well Cambridge, Milton Keynes east/west connections. The site is partly developed for various recreation, leisure and hotel, conference and training uses providing a wide range of predominantly non "B" use class employment within a low density landscaped setting. Planning permission has been granted for larger scale "B1" use business class development close to the A428. This is yet to be delivered.
- 11.31 Whilst the Council recognises the role of the Wyboston Lakes Complex as a regional centre for leisure, training and conferencing based facilities, there is opportunity for the development of small scale research and development "B1" use class employment. In respect of B1 office uses it must be demonstrated that the proposed development cannot be accommodated within St Neots town centre, in accordance with national policy. Similarly, proposals for additional hotel conferencing, ancillary retail, as well as health and leisure uses could be supported within the wider site, provided that there is evidence that these are needed to support other uses on the site and are of a suitable design. Wyboston Lakes is relatively close (approximately 15km) to the Eversden and Wimpole Woods SAC and has habitat that Barbastelle Bats could use as foraging grounds. For this reason it is important that development proposals are accompanied by Habitats Regulations Assessment and bat survey to assess any impact on the qualifying feature of the SAC.

Policy 73 - Wyboston Lakes

Development at Wyboston Lakes which supports and enhances its role as a regional centre for leisure, training and conferencing will be supported where:

- i. In respect of B1 office proposals, it has been demonstrated that the development proposed cannot be accommodated within St. Neots town centre or any other town centres within the catchment area, and
- ii. Any retail use proposed is of a scale and nature that is ancillary to the primary uses on the site, and
- iii. New development includes high quality soft landscaping and planting throughout the site creating buffers and improved visual amenity, and
- iv. New development recognises and retains the existing low density character of this rural location, and
- v. It has been demonstrated that there is satisfactory access to the A428 or A1 highways, and
- vi. New development contributes toward the delivery of a satisfactory foot/cycle access to St Neots including a crossing of the A428, and
- vii. Where development protects, preserves or where opportunities arise enhances heritage assets and their setting, including listed buildings within the settlements of Wyboston and Little Barford, and
- viii. A Habitats Regulations Assessment and full bat survey show no significant effect on the qualifying feature of the nearby Eversden and Wimpole Woods SAC.

Employment skills

- 11.32 It is important for the workforce to have relevant skills for the borough's future economy. The Bedford Growth Plan 2018-2022 recognises the importance of initiatives to improve local employment and self-employment prospects. A highly skilled and employable workforce, with access to training and work opportunities, is essential to support the borough's growth agenda by helping to attract inward investment and enabling local businesses to grow.
- 11.33 The local plan aims to assist delivery of the job opportunities needed to achieve this ambition including education and training opportunities. The Council will support and promote opportunities for local people and businesses to be involved in the construction and implementation stages of development proposals. Through targeted recruitment and training, employment plans would improve skills and access to job opportunities for local people attract and support a skilled labour force.
- 11.34 To facilitate this, Employment and Skills Plans will be required as part of major development proposals. As part of an employment plan, developers will set out the type of training and employment opportunities that will be offered as part of a development proposal. The Council's Employment and Skills Plan Guidance will provide further guidance for developers.

Policy 74 - Employment skills

Development over 200 dwellings or 5ha of 'B' class uses must be accompanied by an Employment and Skills Plan to identify and implement opportunities for the employment and up-skilling of local people, unless the applicant can demonstrate that they already have an effective skills policy that achieves the same outcome.

The Employment and Skills Plan should be informed by priorities identified through liaison with the Council, local employment and skills agencies.

The target outcome of the Employment and Skills Plan will be commensurate with, and assessed against the construction industry standard benchmarks of the employment / skills outcomes expected from the particular size and type of construction proposed.

Employment Policies and the Rural Economy

11.35 The Council recognises the importance of sustainable economic development to the rural economy and the role of established enterprises in these rural areas, particularly those which have strong functional links to local agricultural, forestry and other rural activities. Therefore new employment development that needs to be in the rural area and the extension and intensification of existing employment sites will be encouraged whilst protecting the character of the countryside and its environmental quality which in itself supports economic growth.

Policy 75 - New employment development in the countryside

New employment development ("B" use class and sui-generis business uses such as builder's yards) will be supported in the countryside in the following circumstances:

- i. Where it is within a defined employment area; or
- ii. For the reuse of land last used for employment purposes within the 'B' use classes, sui generis or for the reuse of existing buildings; or
- iii. For the expansion of an established business within its existing operational site; or
- iv. For the diversification of agricultural and provision for other land based rural businesses

In all instances applicants will be required to demonstrate all of the following:

- v. If a new building is proposed, there are no existing buildings that could be used for the proposed use;
- vi. The proposed use needs to be in the rural area and cannot be located within a Settlement Policy Area or within a designated

- Small Settlement:
- vii. Open storage is ancillary to employment buildings and is located in well contained and screened areas of the site with an appropriate height restriction;
- viii. The proposal would not generate traffic movement and volume that would lead to unacceptable environmental impacts or detriment to highway safety objectives;
- ix. The proposal would not have a significant and demonstrable harm to the established character of the area and the local amenities and adjoining land uses and accords with Policy 41S;
- x. There would be no adverse impact on biodiversity including Natura 2000 sites in accordance with Policy 42S.

Reuse and replacement of rural buildings in the countryside

11.36 Policy 65 allows for the reuse of rural buildings for other uses, including employment.

Improvement and provision of new visitor accommodation

- 11.37 The Council's Visitor Accommodation Review advises that the visitor market in Bedford is growing steadily. Bedford's strong business sector makes up a significant proportion of the demand for visitor accommodation. Particular destinations include Colworth Science Park, Millbrook Proving Ground, PalmerSport, Bedford Autodrome and Cardington Studios. As the borough's population grows, the demand from family and friend related visits, and venues for celebrations will also play a role in the growth of the visitor market.
- 11.38 It is recognised that nationally, there is a growing trend for boutique accommodation, eco-lodges, camping pods, and holiday lodges.

 Although the Council's research shows that there is presently no unmet need for visitor accommodation in the borough, there may be opportunities to improve the visitor accommodation offer in some locations through the provision of new facilities or improved facilities.
- 11.39 Key principles to be considered for new visitor accommodation are set out below:

Policy 76 - Improvement and provision of new visitor accommodation

Planning permission will be granted for new visitor-related buildings including hotels, bed and breakfast accommodation and self-catering facilities where the following criteria have been met:

i. the proposal is located within the urban area, a Key Service Centre, a Rural Service centre or a Small Settlement; or settlement; or

ii. where the proposal is located within the countryside, it is well related to a defined Settlement Policy Area, a Small Settlement or the built form of other settlements in accordance with the principles set out in Policy 7S.

In all other locations, development for new visitor facilities will only be supported in exceptional circumstances where it can be demonstrated that the proposal cannot reasonably be achieved from a location set out in i. or ii. of this policy.

Shopping and town centre uses

Introduction

- 11.40 Town, district and local centres are at the heart of our community and provide the focus for where people shop, work, live and visit. Town centres are accessible locations, particularly by public transport, making them suitable for development; particularly town centre uses such as shops, offices, leisure and entertainment facilities that attract a lot of people.
- 11.41 Recent years have seen challenges to the role of town centres. These include:
 - The rise in internet shopping, including 'click and collect' shopping.
 - The trend for non-food chain retailers to concentrate on larger retail centres in the Bedford context this means Milton Keynes, Cambridge, Biggleswade and Rushden.
 - The continued demand by retailers for out of centre locations, increasingly not just bulky goods and DIY retailers.
 - The increasing demand for cafes, bars and restaurants in town centres as leisure expenditure rises and shopping is seen as a leisure activity.
- 11.42 Such challenges will continue to grow over the Plan period and, in order for Bedford to perform strongly, it will need to adapt to and embrace these challenges. Nevertheless, there remains a role for store-based shopping and for town centres.
- 11.43 In order to gain a clear understanding of retailing in the borough, the Council commissioned a study in 2015 with an update in 2018. This looked at Bedford's position in the wider area, the pattern of retailing in the borough and the need for additional retail floorspace over the Plan period. The retail study has informed the policies in this local plan.

Hierarchy of town centres

- 11.44 The town centre hierarchy seeks to direct the right sort and scale of uses to the right type of centre, so that every day needs are met at a local level and wider needs accommodated in the larger centres. The retail study confirms that Bedford town centre remains the main focus for retailing in the borough. In order to maintain and enhance its role, it is important that the primary shopping area of Bedford town centre continues to be the preferred location for new retail development and other main town centre uses.
- Below this level the retail study identifies Kempston (Saxon Centre together with parades on Bedford Road and Bunyan Road) as performing the role of a district centre. Beneath the level of the district centre the Council has identified a number of local centres which include a range of small shops of a local nature, serving a small catchment. These local centres include centres within the Bedford urban area as well as key service centres which are important in serving their surrounding rural areas. Remaining groupings of shops which are of purely neighbourhood significance are identified as neighbourhood centres. They are not considered to be town centres in retail policy terms. Further information on the hierarchy of centres is set out in the Shopping Policies Topic Paper. Town centre boundaries are shown on the Policies Map.
- 11.46 Wixams new settlement is identified as a potential rural key service centre as, over the course of the Plan period, the planned town centre is expected to be constructed and, once completed, will serve the settlement and wider rural area. The hierarchy may need to be reviewed over the course of the period covered by the local plan to take account of any other new centres created as a result of policies in this plan.

| Tolloy 110 - Therarchy of town contres | | |
|--|---|--|
| The hierarchy of centres is as follows – | | |
| Type of centre | Designated centres | |
| 1) Strategic centre | Bedford town centre and primary shopping area | |
| 2) District centre | Kempston | |

(including the Saxon Centre, Bedford Road and Bunyan Road)

3) Local centres

Urban centres

Castle Road, Bedford
Church Lane, Bedford

Policy 77S - Hierarchy of town centres

Ford End Road, Bedford Midland Road (west), Bedford Tavistock Street, Bedford

Key service centres

Bromham

Clapham

Great Barford

Sharnbrook

Shortstown

Wilstead

Wixams (proposed new town centre)

Wootton

4) Neighbourhood centres

Remaining centres (small parades of shops of purely neighbourhood significance which are not town centres in retail policy terms)

New main town centre uses¹ are required to locate in Bedford town centre, Kempston district centre and the local centres. If no suitable sites are available, edge of centre² locations should be considered.

Bedford town centre should be the focus for meeting most of this need. Sites allocated for development, together with potential directions for the growth of the retail area are shown on the Policies Map. Small-scale growth will be encouraged in or on the edge of Kempston district centre and the local centres.

Development should contribute positively to the vitality and viability of the centre, and should be appropriate to the scale, character and function of the centre.

¹ Main town centre uses: Defined in the National Planning Policy Framework as retail, office, leisure and entertainment facilities (including cinemas, restaurants, drive-through restaurants, bars and pubs, nightclubs, casinos, health and fitness centres, indoor bowling centres, bingo halls), and arts, culture and visitor economy development (including theatres, museums, art galleries, concert halls, events, hotels and conference facilities).

² Edge of centre: For retail purposes, a location that is well connected and up to 300 metres of the primary shopping area. For all other main

town centre uses, a location within 300 metres of the town centre boundary.

The amount and location of new town centre development

- 11.47 The retail study has assessed future needs for new retail floorspace in the borough over the Plan period taking account of expected population growth, competition from other centres, internet shopping and unimplemented planning permissions. The study shows that, if existing commitments are taken up, by 2024 there will be additional capacity for 11,790 square metres net floorspace for comparison goods and 2,980 square metres net floorspace for convenience goods. By the end of the Plan period at 2030 this is forecast to increase to 34,210 square metres net floorspace for comparison goods and 4,330 square metres net floorspace for convenience goods. The retail study advises that the post-2024 quantitative forecasts should be treated as guidelines only. The reliability of expenditure forecasts post-2024 lessen because of the fluid nature of retail and leisure consumption patterns and the risks associated with long-term forecasting of economic trends. Therefore, more limited weight should be attached to longer term estimates of need.
- 11.48 The Council has undertaken an assessment of the need over the Plan period for new commercial leisure facilities (including leisure and entertainment facilities such as cinemas, restaurants, bars and pubs, nightclubs, casinos, health and fitness centres, indoor bowl centres, bingo halls, theatres and concert halls). The Commercial Leisure Needs Study concludes that for most commercial leisure categories there is adequate provision. However, over the Plan-period there may be a requirement for additional restaurants and cafés, and qualitative changes may result in a need emerging for more health and fitness clubs. However there is uncertainty over the timing of when any such demand may arise and much of the requirement can be expected to be accommodated through the re-occupation or expansion of existing premises.
- 11.49 Government guidance in the National Planning Policy Framework advocates a 'town centres first' approach to the location of new retail and other town centre development. It requires planning policies to promote competitive town centre environments and manage the growth of centres over the Plan period. The retail study has considered potential development opportunities in and on the edge of Bedford town centre and as a result of this and work undertaken as part of the One Public Estate Transforming Bedfordshire programme, a number of sites are identified for development in the Places and Allocations chapter of the local plan. In addition potential directions for growth of the primary shopping area are identified on the Policies Map. The Council acknowledges that the local plan does not allocate sufficient town centre or edge of centre sites to meet the needs identified in Policy 77S and accepts that this implies that some development will occur in accessible out of centre locations that are well-connected to the town centre in accordance with Government guidance. This is particularly the case for bulky goods retailing which often has specific needs that cannot be easily accommodated in town centre locations.

Out of centre development

- 11.50 New retail, office, leisure and entertainment, arts, culture and visitor economy development should locate as a preference within town centres. Government guidance in the National Planning Policy Framework states that, if sites are not available within town centres, proposals should consider first whether suitable edge of centre locations are available before considering out of centre locations. Preference should be given to accessible sites that are well connected to the town centre. Certain main town centre uses may have particular market and locational requirements which mean that exceptionally they may only be accommodated in specific locations.
- 11.51 To ensure that out of centre development does not have an adverse impact on town centres, the National Planning Policy Framework states that proposals for new retail, leisure and office development should consider the impact on town centre vitality and viability, as well as on existing, committed and planned investment in centres in the catchment area of the proposal. The National Planning Policy Framework sets a default threshold of 2,500 sq m gross floorspace above which an impact assessment is required and allows local planning authorities to set a local threshold if appropriate. The retail study advises that for retail proposals in Bedford borough, the default threshold is too high given that units of around 500 sq m net floor space could meet the requirements for various national retailers and could therefore cause a significant adverse impact on town centres. A lower threshold for retail development is therefore set in Policy 78.
- 11.52 Proposals for out of centre retailing will be expected to include details of the nature of the use proposed so as to demonstrate that the requirements of the sequential test are met. To ensure that a development does not change its character unacceptably in ways that would create a development that should have been refused on grounds of adverse impact on the vitality and viability of an existing centre, it may be appropriate to grant planning permission subject to conditions limiting the type of goods to be sold and preventing the development being subdivided.

Policy 78 – Out of centre development

New retail, leisure and office development is required to locate in Bedford town centre, Kempston district centre and the local centres in accordance with Policy 77S – Hierarchy of town centres. Any retail and leisure development proposed outside of these centres must be subject to an impact assessment if it exceeds the following thresholds.

For leisure development the threshold is 2,500 sq m gross floorspace.

For retail development:

- i. If the nearest centre to the proposed development is Bedford town centre or Kempston district centre, the threshold is 500 sq m net floorspace.
- ii. If the nearest centre to the proposed development is a local centre, the threshold is 200 sq m net floorspace.

The assessment will relate to the impact on Bedford town centre, Kempston district centre and local centres within the catchment and demonstrate that development will not have a significant adverse impact on town centre vitality and viability or existing, committed and planned investment in the centres.

Proposals for new retail development permitted in accordance with this policy will, where necessary, be subject to conditions to ensure that the development does not subsequently change its character unacceptably. Such conditions may limit the type of goods to be sold and prevent the development being subdivided.

Local shopping

- 11.53 Policies for retailing in Bedford town centre are set out in the Allocations chapter of the local plan. This section is concerned with the remaining levels of the retail hierarchy set out in Policy 77S being district, local and neighbourhood centres. Government guidance in the National Planning Policy Framework recognises the importance to communities of local shopping facilities which provide for people's day-to-day needs. Local plans should promote the retention and development of local shops in local centres and villages.
- 11.54 The local shopping policies are directed primarily at protecting essential local shopping facilities which meet day-to-day needs. An essential local shop is one with a small catchment of up to 10 minutes walking time (about half a mile) which sells convenience goods or 'everyday' services that are required frequently or on a day-to-day basis and has a floorspace of less than about 1,000 square metres net floorspace. The following types of shopping facility can be considered locally essential:
 - Food shops, such as: small supermarkets, butchers, greengrocers.
 - Newsagents and confectionery shops.
 - · Pharmacies and chemists.
 - Cafés, restaurants, hot food takeaways and public houses.
- 11.55 For a local centre to be successful it should include a range of essential local shops, drawn from each of the four types listed above. In addition, it may include other non-essential local shops and small 'non-local' shops. This combination of a range of shops adds to the attractiveness of the local centre and allows linked trips to be made. The need to retain local centres is important because of the service they provide. They reduce the need for residents to travel and are particularly important for those with mobility difficulties or who do not have access to a car. Local shops are also valuable for 'top-up' shopping trips for mobile, car-owning households.
- 11.56 The retail study identifies Kempston (Saxon Centre together with parades on Bedford Road and Bunyan Road) as a district centre. As a town centre, Kempston district centre is a preferred location for new retail floorspace. The boundaries of the centre, together with primary

and secondary shopping frontages, are shown on the Policies Map. The primary shopping frontage identifies the area where a high proportion of the units are occupied by class A1 (shops) uses. The aim of Policy 79 is to maintain that high level of occupancy. For secondary shopping frontages the aim is to ensure that a good range of retail shops is retained so that the overall function of the district centre is not adversely affected. In particular this should ensure the retention of a range of essential local shops.

Policy 79 - Kempston district centre - new retail development

Proposals for new retail facilities within or on the edge of the primary shopping area of the district centre will be supported if:

- i. New development will enhance the appearance of the district centre; and
- ii. New development will be of a scale and form which is appropriate to the function of the district centre; and
- iii. Satisfactory servicing and car parking facilities can be provided to avoid on-street congestion and to protect highway safety; and
- iv. The proposal will be accessible by a choice of means of transport other than the private car.

Policy 80 - Kempston district centre - changes of use

Primary and secondary shopping frontages are shown on the Policies Map. Within the primary shopping frontage changes of use from Class A1 to other uses at ground floor level will be supported provided that about 60% of the units remain in Class A1 use.

Within the secondary shopping frontages a range of uses will be supported provided that:

- i. They contribute to the vitality, viability and diversity of the district centre; and
- ii. Alternative essential local shops are available within the centre so that all four different essential local shop types remain available. If the centre does not currently support all four different essential local shop types, the number of types should not be reduced further; and
- iii. They avoid the concentration of similar uses whose cumulative impact would be to the detriment of environmental quality, amenity or parking, or would increase the risk of anti-social behaviour.

Acceptable uses within secondary shopping frontages are likely to include: retail, food and drink, office, community and educational uses (subject to addressing any harmful impacts).

Essential local shops types are:

- Type 1 food shops, such as: small supermarkets, butchers, greengrocers.
- Type 2 newsagents and confectionery shops.
- Type 3 pharmacies and dispensing chemists.

Type 4 - cafes, restaurants, hot food takeaways and public houses.

11.57 Within the urban area, the largest centres are defined as local centres and are identified in Policy 77S. Local centres have a good range of shops important locally, together with non-retail services and local public facilities. In rural areas, rural key service centres also perform the role of local centres and are important in serving their surrounding rural areas. Further information about the designation of local centres is contained in the Shopping Policies Topic Paper. As town centres, they are preferred locations for new retail floorspace. The boundaries of the centres are shown on the Policies Map. Primary and secondary frontages have not been defined for local centres as their restricted geographical extent does not warrant it. The aim of Policy 82 is to protect the diversity of uses and ensure that the vitality and viability of local centres is not affected by changes of use.

Policy 81 - New shops in local centres

Proposals for new shops within or on the edge of existing local centres, or in existing or proposed new residential areas where there is a local need, will be supported if the proposal is of a scale appropriate to the role and function of the centre and is intended primarily to serve the needs of the local community.

Policy 82 - Local centres (including rural key service centres) - changes of use

In local centres the Council will only grant planning permission for the change of use of essential local shops to other uses when:

- Alternative essential local shops are available within the centre so that all four different essential local shop types remain available. If the centre does not currently support all four different essential local shop types, the number of types should not be reduced further; and
- ii. The applicant can demonstrate to the satisfaction of the Council that the current (or last) use is no longer economically viable (including in appropriate circumstances financial information); this can best be demonstrated by providing evidence that the property has been actively marketed; and
- iii. The applicant can demonstrate to the satisfaction of the Council that the vitality and viability of the centre would not be adversely affected; and
- iv. The use would avoid the concentration of similar uses whose cumulative impact would be to the detriment of environmental quality, amenity or parking, or would increase the risk of anti-social behaviour.

Essential local shops types are:

- Type 1 food shops, such as: small supermarkets, butchers, greengrocers.
- Type 2 newsagents and confectionery shops.
- Type 3 pharmacies and dispensing chemists.
- Type 4 cafes, restaurants, hot food takeaways and public houses.
- 11.58 Neighbourhood centres are smaller centres which have a small catchment serving local needs and are of purely neighbourhood significance. They are not considered to be town centres in retail policy terms, nevertheless they are important for those who do not have access to a car or for 'top-up' shopping trips. Their significance primarily depends on the presence of essential local shops. Small groupings of shops which are not large enough to form a centre, together with individual shops may also be important locally. The aim of Policy 83 therefore is to maintain some essential local shops in neighbourhood centres and in other small groupings of shops.

Policy 83 - Neighbourhood centres and individual shops - changes of use

The Council will only grant planning permission for the change of use of essential local shops within neighbourhood centres or individual essential local shops to other uses when:

- i. There are other essential local shops within 10 minutes walking time (half a mile) providing a similar service; and
- ii. The applicant can demonstrate to the satisfaction of the Council that the current (or last) use is no longer economically viable (including in appropriate circumstances financial information); this can best be demonstrated by providing evidence that the property has been actively marketed; and
- iii. The use would avoid the concentration of similar uses whose cumulative impact would be to the detriment of environmental quality, amenity or parking, or would increase the risk of anti-social behaviour.

Essential local shops are: food shops, such as: small supermarkets, butchers, greengrocers; newsagents and confectionery shops, pharmacies and dispensing chemists; cafes, restaurants, hot food takeaways and public houses.

General considerations

11.59 Whilst the emphasis of local shopping policy is on protecting essential local shopping facilities which meet day-to-day needs, non-essential shops also have a value. Apart from the service they provide, they could potentially be occupied in the future by an essential shop. Without any protection of the physical unit, it might be converted to a residential or other non-retail use making it less likely to revert to retail. This does not mean that all non-essential shops should always be preserved. The value of such shop units, in terms of the opportunity to improve the sustainability of our communities, largely depends on their being located where there is a need for further

essential local shops. This could be in any village or part of the urban area where there is an under-provision of local shopping facilities or where a centre is small relative to the area it serves. The potential of such premises to fulfil such a role can be assessed using Policy 84.

Policy 84 – All shop units

The Council will only grant planning permission for the change of use of a shop unit within Classes A1 to A5 to a use outside of these classes when there is evidence that there is no under-provision of shopping facilities in that area, taking account of the potential role and function of the shop unit or centre in the retail hierarchy.

11.60 In order to avoid any over concentration of unneighbourly facilities, for example restaurants and hot food takeaways, and to maintain residential amenity close to residential areas, it may be necessary to restrict the opening times of town centre uses.

Policy 85 - Impact of town centre uses

Town centre uses¹ will be supported where they will not give rise to a detrimental effect (either individually or cumulatively) on adjacent uses or the character and amenity of the area through noise, smell, litter, traffic problems or other side effects. The Council will consider restricting the opening hours of premises where necessary.

This policy applies to town centres, neighbourhood centres and individual shops throughout the borough.

¹ Town centre uses: Defined in the National Planning Policy Framework as retail, office, leisure and entertainment facilities (including cinemas, restaurants, drive-through restaurants, bars and pubs, nightclubs, casinos, health and fitness centres, indoor bowling centres, bingo halls), and arts, culture and visitor economy development (including theatres, museums, art galleries, concert halls, events, hotels and conference facilities).

12. Plan implementation and infrastructure delivery

Introduction

12.1 The National Planning Policy Framework (NPPF) requires the Council to identify, plan for and, where possible, help deliver the necessary infrastructure to support new development over the Plan period. A key aim of the local plan is therefore for new development to deliver the infrastructure it requires, taking into account the capacity and quality of existing provision. Infrastructure planning to support the Plan has considered the funding; co-ordination and phasing of infrastructure delivery. Future development in the borough will put pressure on existing infrastructure, such as schools, green spaces and transport facilities, much of which may already be at, or nearing, capacity. This infrastructure may require improvement in order to cope with the additional demand.

Implementation

- The Council as Local Planning Authority has a number of powers at its disposal which allows it to seek to ensure that new development provides the infrastructure it has identified and which the community expects to see supporting growth. These include:
 - placing conditions on the grant of planning permission requiring certain works to be carried out within certain timeframes
 - requiring developers and landowners to enter into legal contracts ("Section 106 agreements") which set out the works to be undertaken and the agreed "triggers" that signal when these needs are due to be met
 - the payment of contributions towards the provision of necessary infrastructure including in some cases its maintenance over time, including payment of the Community Infrastructure Levy, whilst appreciating that larger developments need to spread costs over the entire construction period, which may include several phases, to remain viable.
 - seeking infrastructure contributions from central government to strategic regeneration projects such as the Oxford-Cambridge corridor, often through bidding regimes with partner authorities and other local stakeholders particularly SEMLEP.
- 12.3 The Council has approached the development of this Local Plan pragmatically and realistically in respect of its ability to ensure delivery of the infrastructure required to support the development proposals the Plan contains, as required by paragraph 173 of the NPPF. In particular it has undertaken the following measures to ensure that viability considerations have been fully considered in the preparation of the Plan:
 - sought through the Call for Sites procedure to ensure that promoters of site proposals have carried out due diligence and appropriate site investigations to adequately support their proposals and the extent of development they are seeking

- undertaken initial sustainability appraisal and site selection analysis of promoted sites to ensure that the most achievable and deliverable sites have been supported, including encouraging developers to combine sites to share infrastructure costs and achieve economies of scale where appropriate
- commissioned viability consultants to appraise the Plan on a whole plan approach, including in depth analysis of key areas including new settlement proposals. This viability work undertakes an analysis of all policies in the Plan with cost implications for development and considers whether the Plan's infrastructure demands are acceptable and achievable.

Planning for new infrastructure

- 12.4 The Council has prepared, in consultation with service providers, an Infrastructure Delivery Plan setting out strategic and local infrastructure needs arising either directly or indirectly from the local plan. This identifies programmed infrastructure provision from both the public and private sector, in addition to that intended to be delivered through the development process. It identifies (where known) how and when this infrastructure might be delivered and a broad indication of phasing, costs and funding mechanisms at the local level. Some but not all of the infrastructure schemes in the Infrastructure Delivery Plan will be identified in the Plan through policies or in the key principles of site allocations. The Council will continue to work in partnership with infrastructure providers, stakeholders and cross border partners to identify and deliver the requirements for strategic infrastructure in the borough to meet forecast demands including any identified infrastructure deficits.
- 12.5 The information in the Infrastructure Delivery Plan can never be comprehensive because infrastructure requirements will change over the Plan period and utility providers cannot offer capacity advice until firm proposals for a site come forward. Developers will need to demonstrate that existing, planned and/or committed infrastructure is sufficient to accommodate new development proposals. This includes all infrastructure types (physical, social, environmental and digital). For example, that there is adequate electricity; water supply; surface water drainage; foul drainage and sewage treatment capacity both on and off site to service the development. In some circumstances this may make it necessary for developers to arrange for appropriate studies to ascertain whether the proposed development will lead to the overloading of existing local infrastructure. Where this work identifies a potential capacity problem in the local network developers will be expected to ensure the required local infrastructure improvements are secured.
- 12.6 Following the introduction of the Community Infrastructure Levy Regulations in 2010 local authorities are empowered to charge a levy on most types of new development. A charging schedule setting out Community Infrastructure Levy rates was introduced in 2014 and is used alongside the Planning Obligations Supplementary Planning Document to help fund the provision of infrastructure needed to support development in the borough and make it acceptable and sustainable. The funding raised is however never likely to provide more than a small proportion of the overall infrastructure funding required. Contributions secured through the Community Infrastructure Levy from development across the borough may be pooled with those secured from other sources in order to fund major sub-regional infrastructure.

12.7 The Council is required to pass a prescribed proportion of Community Infrastructure Levy receipts to parish councils where development takes place in their area. This is 15% unless there is an adopted neighbourhood plan in place prior to planning permission for the development being granted in which case the proportion is 25%. In preparing Neighbourhood Plans parish councils and neighbourhood forums should work closely with local authorities, infrastructure providers and other parish councils to identify infrastructure needed to support development proposed in their plan. This should include how it might be delivered and the impact on viability from infrastructure requirements. Prioritised infrastructure requirements should be set out in the draft neighbourhood plan for consultation and the prioritised list in the adopted plan can then appropriately guide use of the parish proportion of Community Infrastructure Levy receipts which is for local infrastructure priorities. Parish councils always have the option to allow the Council to retain their proportion in order to help deliver a project that benefits the parish council e.g. a school extension in the local area.

Planning obligations

- 12.8 Major developments have for many years been delivered by Section 106 planning agreements, which have included local measures relating to the impact of each particular site, seeking to ensure that these developments made a reasonable and realistic contribution to offset their impact on local communities. This system has now largely been replaced by a combination of the Community Infrastructure Levy and Section 106 Agreement funding for major sites and predominately the Community Infrastructure Levy for smaller sites. One of the main benefits sought through Section 106 agreements, however, is affordable housing which remains outside the Community Infrastructure Levy. Development should not take place without adequate infrastructure (physical, social, environmental and digital) or measures being in place to address capacity issues otherwise the proposed level of development will be neither sustainable nor acceptable. Developments may be phased to reflect the timing of infrastructure provision.
- 12.9 Guidance on general thresholds for the provision of developer contributions is included in this plan, the Allocations and Designations Local Plan 2013 and in adopted Supplementary Planning Guidance. Planning Obligations will continue to be sought to secure the provision of affordable housing in development schemes and to ensure that development proposals provide or fund local improvements to mitigate the site specific impact of development and/or additional facilities made necessary by the proposal, subject to the three "necessity" tests and the "pooling" restrictions set out in the Community Infrastructure Levy Regulations and the principles set out in the Council's Planning Obligations Supplementary Planning Document.
- 12.10 The Council will continue to collect the Community Infrastructure Levy or any successor tariff scheme which replaces or modifies it, in order to collectively fund the larger infrastructure requirements needed to support growth across the borough in accordance with a regularly reviewed Regulation 123 list (or successor mechanism) compiled and publicised in accordance with the regulations. The Community Infrastructure Levy Charging schedule may be reviewed and modified to support specific proposals contained in the Plan in order to ensure that whilst development viability remains achievable, necessary Community Infrastructure Levy funded supporting infrastructure measures may be implemented.

- 12.11 The infrastructure, facilities and services to which development may contribute through site-specific conditions on permissions, planning obligations and/or through the Levy include:
 - Affordable housing
 - Education facilities
 - Community/library facilities
 - Healthcare and social care facilities
 - Transport infrastructure, improvements and management
 - Sustainable transport improvements including footways, cycleways and public transport services
 - Parks and green spaces improvements (including children's play) changing pavilions, allotments etc.
 - Indoor sport and leisure facilities
 - Enhancement of green infrastructure assets, landscape improvements including area of Forest of Marston Vale.
 - Flood risk management measures
 - Waste facilities
 - Public realm provision
 - Commuted payments for maintenance of green spaces and community facilities provided
 - Communications infrastructure, CCTV/broadband
 - Cemetery provision
 - Other contributions may be sought depending upon the individual characteristics of a development proposal.
 - Measures to support the historic environment
 - Fire related infrastructure such as fire hydrants.

The economic viability of development

12.12 This Plan is based on a whole plan viability approach which examines whether it is realistically able to be delivered. The starting point for this Plan approach is that development of the proposed land allocations in the development strategy can meet all plan policy and infrastructure requirements in full and be delivered within the Plan period. However, the wider economy and the property market are likely to vary through the lifetime of the Local Plan. Changes in land values, sale costs and build costs will all have an effect, as will government policy including the size and nature of support available to fund and secure development in general and infrastructure in particular. Individual sites may incur unforeseen or abnormal costs in their redevelopment or require additional specific infrastructure requirements that mean that, on occasion, additional costs arise unexpectedly.

- 12.13 The Council has in the past experienced instances where outline planning permissions have been granted on the basis proposals were policy compliant, only to find that developers have returned seeking to lower affordable housing provision or reduce other financial or non-financial contributions on the basis of viability. In the light of government advice, the Council has had to adopt a flexible approach in relation to affordable housing and the provision of other infrastructure contributions, as viability has become recognised as a material consideration in determining proposals. Given that this Plan has been subject to much more stringent viability testing than any previously, the Council wishes to move to a position where decisions are taken at outline or full planning permission stage in the knowledge of whether or not full policy compliance can be achieved. Applications seeking development permissions which are not able to achieve full policy compliance will need to be accompanied by a viability appraisal from the outset. Exceptional circumstances may be recognised under which the benefits of development outweigh the harm of not providing for infrastructure contributions in full e.g. bringing buildings back into use, key regeneration schemes and restoring important listed buildings. Guidance will be made available to applicants to set out the requirements of the viability study, including an agreed format or recognised development industry model clearly setting out evidenced assumptions which need prior agreement and that the applicant will normally be expected to pay for the Council's costs in appointing independent assessors to appraise the viability appraisal.
- 12.14 The viability evidence that is provided will be rigorously tested by the independent advisors on the basis that all development proposals shall seek to achieve all of the policy and infrastructure requirements set out in this local plan in a way that ensures provision comes forward when it is required to support the needs generated by the development. For larger schemes where a proposal is to be phased over time, or where the opportunity exists to do so the applicant will be asked to agree with the Council a programme or method for reevaluating the viability of the scheme to capture changes in circumstances. The Council will require the applicant to agree a deferred contributions or "claw back" approach to reduce any deficit where improved market conditions allow. This will discourage any concerns over potential 'banking' of consents based on current day viability assumptions with delayed implementation until the market context improves and encourage earlier build out of permitted schemes.
- 12.15 The latest information on infrastructure needs is set out in the Infrastructure Delivery Plan.

Policy 86S - Delivering infrastructure

New development will be required to provide, or contribute towards the provision of, measures to directly mitigate its impact on existing infrastructure, which will be normally secured through the use of site specific planning obligations and/or Community Infrastructure Levy payments as permitted by regulations.

Development proposals will need to clearly demonstrate that the infrastructure needed in accordance with the Council's standards, included in this plan and with reference to Supplementary Planning Documents, can be provided and phased to support the requirements of the proposed development. The Council will work with developers to seek to ensure that the most appropriate and beneficial solution is achieved.

Transport

- 12.16 Transport is a means to an end. It is the way in which people move between locations either for work, education, leisure or business. Very few journeys are made for no purpose, and most people want to travel efficiently and safely to their destination. Starting from the premise that sustainable growth cannot be fully realised without a range of supporting infrastructure, the following policies and text set out the context for delivering transport infrastructure.
- 12.17 Transport and accessibility are fundamental to the delivery of the local plan's spatial strategy. It is important that new development is located in the most sustainable locations and accessible by a choice of travel modes, including walking, cycling and public transport. This will help to reduce the need for people to travel by car, minimise congestion, improve road safety and meet climate change reduction targets. This also links with the need to improve people's health by creating more opportunities for people to walk or cycle rather than using a car.
- 12.18 The following transport policies have been developed to:
 - make Bedford accessible to all;
 - achieve a shift to more sustainable modes of travel including promoting alternative travel choices particularly along congested travel corridors;
 - reduce carbon emissions from transport;
 - protect and enhance and the transport network to facilitate economic growth;
 - set expectations for development and how it will plan for the transport needs generated; and
 - improve the efficiency of our transport networks to manage demand, address capacity issues and get more from our existing infrastructure.

Active travel and accessibility

- 12.19 Active Travel (walking and cycling) has the potential to achieve major population-wide health benefits and is an ideal form of physical activity. It is one of the most cost-effective ways of embedding physical activity in people's lives, to achieve health benefits but can also produce added benefits such as reduced congestion and improvements to air quality. The evidence is that with the right urban planning and transport policies, active travel can become a natural choice for much of the population. To ensure that active travel is accessible to as many people as possible, the form of pedestrian and cycle facilities should reflect the changing demographic structure. Surface treatments and the design of facilities should reflect the local context and user needs (such as those who are visually impaired) as well as the journey purpose.
- 12.20 Policy AD36 (Pedestrian Routes) and Policy AD39 (Cycling) in the Allocations and Designations Local Plan 2013 address the protection, enhancement and provision of pedestrian and cycle routes.

Public transport

- 12.21 Public transport is part of the 'transport package' for many households, even those where a car is available. People may travel to work on the train and use their car in the evening or weekends, or use the bus to travel to work in the town centre. According to the 2011 Census, almost 21% of households in Bedford borough do not have access to a car or van. This may be through choice, or be influenced by demographic and socio-economic factors. Either way, people still need to move around to access services and public transport, including bus services, community transport, taxi and rail can provide alternatives to private car use. Public transport services therefore have a dual role for new and existing communities, to provide fast and direct journeys to key destinations and also to link communities and improve accessibility.
- 12.22 Planned population and household growth will require consideration of how road space is managed and used, particularly within the town centre and around the major arterial routes approaching the built up area. The provision of public transport interchange facilities is addressed in Policy 87 (Public Transport) below. The potential for small public transport interchanges with associated infrastructure, including new rail stations to link with public transport routes and facilities shall be addressed in development proposals. New and existing public transport facilities will need to reflect future technological developments particularly in relation to the provision of information. Where appropriate, new developments shall provide new public transport routes and infrastructure, or support to existing services so that people can make informed travel choices.

Policy 87 - Public transport

The Council will require that new developments provide the following:

- i. Where appropriate, for new developments which are not currently connected to the public transport network, highway and public transport infrastructure suitable for including dedicated facilities will be provided from an early stage of occupation of the development, and
- ii. Where there is an existing bus service with hourly or more frequent service levels, or there is potential to improve current services to such levels, then every dwelling and work place should usually be within 400 metres walking distance of a bus stop, and
- iii. Deliver facilities which are capable of reflecting technological requirements (such as real time information or a similar future technology) in conjunction with the public transport and infrastructure, and
- iv. Contribute to the development of off-site interchange facilities directly related to the proposed development.

Sustainability and environmental protection

- 12.23 Sustainability in transport terms is not only about making development accessible by walking, cycling and public transport, but can take into account the wider environment and how infrastructure and public spaces are used. It is also about how safe people feel moving from one place to another and how new innovations such as electric vehicle charging can be incorporated into new and existing development. The Council is preparing a policy to guide the provision of low emission vehicle infrastructure. Transport and associated facilities within new developments have to be safe for all users but should also enhance both the built and natural environment.
- 12.24 The link between transport and emissions is well established, and is documented in the Bedford Borough Joint Strategic Needs Assessment. As part of the assessment for planning applications, the Council will assess the impact of transport on the wider environment, particularly in terms of air pollution (through the Air Quality Management Area), noise and disturbance. The Air Quality Management Area can be found on the Council's website.
- 12.25 Similarly, carbon emissions, although not directly related to ill health, have an adverse impact on climate change which may contribute to extreme weather events. This can have an impact on highway network resilience, for example from flash flooding or extremes of temperature.
- 12.26 We expect the way that people travel in the future will change and development will need to cater for new technologies and travel patterns. Therefore facilities for ultra-low emission vehicles and car clubs should be designed into new development, both for residential and non-residential developments. This is particularly relevant in high density town centre developments, where land values may prohibit traditional style housing layouts. Similarly, all developments are to demonstrate conformity with the Bedford Borough Highways Design

Guide and the Parking Standards for Sustainable Communities Supplementary Planning Document to ensure the impact on the new and external highway network is minimised.

12.27 Freight movements in particular can have a significant effect on communities and the environment. Wherever possible opportunities should be explored to enable the transportation of bulky materials, such as minerals and waste, by alternative methods so as to reduce the number of heavy goods vehicles on roads. It is recognised that this is only likely to be economically viable for long distance transportation.

Policy 88 - Impact of transport on people, places and environment

Planning applications shall demonstrate that the social and environmental impact of traffic from their proposals has been considered, in terms of all of the following:

- i. The impact on the Air Quality Management Area
- ii. The impact on resilience of the railway and highway networks
- iii. The impact on air quality generally and the control of noise and pollutants
- iv. Developing opportunities to enhance sustainable transport facilities
- v. The impact of freight movements on the local highway network
- vi. The impact of safety, in terms of site access arrangements and general road safety.

Policy 89 - Electric vehicle infrastructure

The Council will maximise the use of sustainable transport in developments, and support low carbon public and personal transport such as electric cars, bikes and buses.

The Council will require new facilities for low emission vehicles to be integrated into new major development schemes where local centres or communal facilities are proposed.

Rapid and fast charging points will be located throughout Bedford Borough as well as at key locations in the Bedford and Kempston urban areas, employment sites, railway stations, major retail and visitor destinations, outside schools, local centres and car parks.

To maximise the use of sustainable modes of transport, new residential developments should be designed to enable charging of plug-in and other ultra-low emission vehicles in safe, accessible and convenient locations and, where appropriate, provide electric charging points at a rate of one per dwelling.

Transport and growth - new infrastructure

- 12.28 New development provides the opportunity to deliver sustainable transport opportunities. The development of sustainable measures is not always sufficient to mitigate the impact of large scale development, and new infrastructure has a role to play in increasing access to economic activity. New infrastructure does not necessarily have to be located adjacent to an area of development and to deliver the measures required, the Council has an approved Community Infrastructure Levy Regulation 123 List to help fund future infrastructure projects.
- 12.29 The local plan is set within the context of sustainable growth which will be achieved by a mix of development types, all of which have specific infrastructure requirements. Running concurrently with the local plan are some strategic infrastructure projects which have implications for transport and the highway network within the borough. While the Council is not necessarily leading on all these major projects, it is a key partner either at the delivery or implementation stages, and will be instrumental in integrating these projects into the existing urban fabric, while at the same time, aiming to reduce congestion. These projects are as follows:
 - Re-development of Bedford Rail station and additional car parking provision
 - Development opportunities around Ford End Road and Prebend Street
 - Wixams railway station
 - East-West rail scheme (Oxford/Bedford/Cambridge)
 - Schemes identified in the Bedford Town Centre Strategy (Transporting Bedford 2020)
 - Marsh Leys Junction improvements
 - A6/A421 junction improvements
 - Dualling of the Bedford Western Bypass
 - Improvements on Highway England's strategic road network e.g. improvements to the Black Cat roundabout junction.
- 12.30 The One Public Estate programme is focussed on public organisations working together to make best use of land held within its ownership, A number of sites are being progressed around the town centre. These sites include land around the railway station, the land to the west of the town centred on Ford End Road, and land to the south of the town centre (centred round Kingsway). The One Public Estate programme is an opportunity to develop a coordinated delivery of development in these locations.
- 12.31 The East-West Rail scheme involves a new strategic railway link connecting East Anglia to Oxford, southern and western England. Part of the western section from Oxford to Bicester Village has been completed and is in operation. Work on the second phase of the western section from Bicester Village to Bedford has started and the design work has been refined and a Transport and Works Act Order

application was submitted in 2018. Trains are expected to operate between Oxford and Bedford Midland in 2022 and Milton Keynes to Aylesbury in 2024. The central section between Bedford to Cambridge is more difficult as the original Varsity railway line has now been built over and a new corridor needs to be determined. The Council's preferred option is for East-West Rail to be routed through Bedford Midland Station. Network Rail has determined that the route will be via Sandy with a preferred route to be announced during 2018.

- 12.32 The Council has received significant funding from the Department of Transport and SEMLEP to address the congestion in and on the approaches to Bedford Town Centre. The Transporting Bedford 2020 project has been developed to include public realm improvements in the High Street, and improvements to roads and junctions in the town centre and into the town centre in order to help reduce congestion and to improve the environment for pedestrians and cyclists. In addition, improving journey time reliability by the use of technology to link and integrate signals is a key strand of the strategy. The scheme has a 3 year delivery timeframe and works will be carried out across the town centre and at key road junctions.
- 12.33 Policy AD35 (Road Schemes) of the Allocations and Designations Local Plan outlines the improvements to the highway network. This policy includes the Dallas Road link which is no longer required so the policy is proposed to be replaced by Policy 90S. The improvements to the St Johns Area Relief Scheme and Ford End Road link are still relevant and the routes are to be safeguarded and incorporated into the policy below. The safeguarded routes are shown on the Policies Map.
- 12.34 In addition to these major projects, increased demand for development and movement is expected to lead to pressures elsewhere on the highway network and the Council will be seeking improvements to the locations listed below.
- 12.35 A key consideration in transport infrastructure projects will be the need to conserve or where opportunities arise to enhance heritage assets and their settings, and to consider measures to avoid, reduce or mitigate impacts on the historic environment. An assessment of the significance of heritage assets directly or indirectly affected and the potential impacts upon this significance is likely to be required to inform proposals.

Policy 90S - Transport infrastructure and network improvements

The Council will work with its partners, agencies and developers to deliver reduced congestion around the town centre and key strategic routes while promoting sustainable transport modes, through the consideration and the early provision of:

- i. Re-development of Bedford Rail station and additional car parking provision
- ii. Development opportunities around Ford End Road and Prebend Street
- iii. Wixams railway station
- iv. East-West rail scheme (Oxford/Bedford/Cambridge)
- v. Schemes identified in the Bedford Town Centre Strategy (Transporting Bedford 2020)

- vi. Marsh Leys Junction improvements
- vii. A6/A421 junction improvements
- viii. Dualling of the Bedford Western Bypass
- ix. Improvements on Highway England's strategic road network e.g. improvements to the Black Cat roundabout junction.

The Council will support the improvements to the St Johns Area and Ford End Road link and the safeguarded routes are shown on the Policies Map.

Access to the countryside

- 12.36 Public rights of way include footpaths, bridleways and byways open to all traffic which allow access by foot, cycle and horse riders to access the countryside. The public rights of way are shown on the Council's definitive map which is available on the Council's website. The borough has 600km of public footpaths, 350km of Public Bridleways and 34 km of Byways Open to All Traffic. The Public Rights of Way Network complements existing pedestrian and cycle ways in the urban areas and villages. As mentioned in 12.19 above, the provision, enhancement and protection of existing pedestrian and cycle routes is also addressed by Policies AD36 Pedestrian Routes and AD39 Cycling in the adopted Allocations and Designations Local Plan 2013.
- 12.37 The Bedford Borough Rights of Way Improvement Plan sets out the proposed aims, objectives and actions for the use of the borough's public rights of way network for the next five years. New developments should provide opportunities for increased health benefits, community use and enjoyment of the public rights of way network.
- 12.38 In addition to the public rights of way network, there are permissive paths, which can help to fill in gaps in the network. These can range from informal paths that have been locally agreed through to a permissive path legal agreement. In the case of a legal agreement, this is made between the landowner and the local authority and can include clauses such as the time limit of the specific path and who is responsible for the maintenance of the path. The legal agreement can then lead onto the formal dedication of a public right of way following the expiration of the initial legal permissive path agreement.

Policy 91 - Access to the countryside

In considering proposals for development all of the following criteria will apply:

i. Safeguarding of existing public rights of way and ensuring the existing routes are incorporated into the proposed development or an appropriate diversion is provided.

- ii. Where diversions to the existing public rights of way are proposed, it should be demonstrated that there are no other alternatives and that the benefits of the development outweigh the harm resulting from the proposed diversion.
- iii. Development should where possible, provide improvements to the public rights of way network including more river crossings linked to the current Borough of Bedford Rights of Way Improvement Plan.
- iv. All new routes should be multiuser routes and dedicated as bridleways with a minimum width of 4 metres.
- v. All new rights of way and gates must be designed to be in compliance with the Disability Discrimination Act or relevant act as amended.
- vi. Incorporate new routes to extend the existing public rights of way network which are not fragmented by roads, railways and other infrastructure.
- vii. Ensure that all developments are designed to enable safe crossing of roads, railways and other infrastructure from new and existing public rights of way.
- viii. Public rights of way should retain their existing surface or an improved surface suitable for all users of the rights of way.
- ix. There should be no net loss of public rights of way as a result of any particular development.

New permissive paths are encouraged as they can help to fill in gaps in the public rights of way network.

Flood risk and sustainable drainage

- 12.39 The risk of flooding can come from various sources which include rivers (fluvial flooding) overloaded sewers (sewer flooding), rainfall or extreme weather events which can cause ground water flooding (where the water table rises) and surface water flooding (where excess water is unable to soak into the ground or water drainage infrastructure).
- 12.40 The Council has completed a strategic flood risk assessment (SFRA) level 1, which considers the above sources of flooding and establishes the flood zones in the borough. Flood zones are categorised by the likelihood of flooding, with flood zone 1 being the least likely, then flood zone 2 and 3a and finally flood zone 3b, which is known as the functional flood plain those areas of land in the borough that are most likely to flood when excessive water cannot be contained by rivers or streams. National guidance sets out what types of development would be appropriate in each flood zone. It is important to protect the functional flood plain and ensure its capacity to attenuate periodic flood events is not compromised.
- 12.41 Areas identified at risk of flooding from other sources will be treated with equal weighting. Development must not increase the risk of flooding within the development site or in the surrounding area, and should look to manage the risk of flooding responsibly, and explore the opportunity to reduce overall flood risks, on and off site.

- 12.42 Where development is proposed in areas of flood risk, it will need to be demonstrated that it will be resilient and resistant to flooding for the entire lifetime of the development through appropriate mitigation measures.
- 12.43 In areas of flood risk the Flood Risk Assessment must demonstrate the occupants of any new dwellings will have access to an area of safe refuge. Where prior evacuation is the safest option, the refuge should be an area outside of 1% annual exceedance probability flood event from all sources. Where prior evacuation is not preferred, internal safe refuge must be provided. The Flood Risk Assessment should provide an evidence base for the Local Authority to determine which option is the safest for that particular proposal. An assessment of the safety of access and egress routes can be completed with reference to section 13 of the Defra / Environment Agency's guidance FD2320/TR2.
- 12.44 Development proposals will be required to incorporate Sustainable Drainage Systems (SuDS) into the site. These should be considered at an early stage in the design process and be reflected in the site layout. SuDS can help reduce the burden on traditional water management systems such as sewers and provide a more natural way for the management of surface water. Specific planning guidance requirements can be found in the SuDS supplementary planning document.
- 12.45 The likelihood of flooding is expected to increase in the future due to the increasing effects of climate change. All new development must take this into account by using the latest on climate change allowances (www.gov.uk).
- 12.46 The Council will consider whether suitable infrastructure capacity, including sewerage and sewage treatment infrastructure, is present or can be provided by statutory undertakers to serve the development.
- 12.47 The Council has worked in partnership with The Environment Agency, Internal Drainage Board, Forest of Marston Vale and the former Mid Bedfordshire District and Bedfordshire County Councils to put in place the 2002 Marston Vale Surface Waters Plan; a non-statutory document prepared to respond to the growth agenda by identifying positive strategic solutions for dealing with the potentially adverse impact of development pressure on water courses and other open water bodies in the Marston Vale. The Plan continues to provide guidance to land owners and developers on approaches to surface water management where appropriate.
- 12.48 The Council will consult with the Environment Agency, the Internal Drainage Board and any other suitable consultees as appropriate where development proposals appear in areas liable to flooding.

Policy 92 - Flood risk

In considering new development water management and flood risk must be addressed by:

- i. Directing development to areas at lowest risk of flooding by applying the sequential test and, where necessary, the exception test, in line with national policy. Development will not be permitted in flood zone 3b unless defined as 'water compatible' in table 2 of the Planning Practice Guidance. Development will not be permitted in flood zone 3a unless defined as 'less vulnerable' or 'water compatible' in table 2 of the Planning Practice Guidance.
- ii. Considering all sources of flooding including fluvial, groundwater, surface water, reservoir overspill, infrastructure/sewer failure.

 Allowances for climate change must be included in the assessment of flood risk in accordance with latest national guidance.
- iii. Demonstrating that suitable infrastructure capacity is present or can be provided to serve the development.
- iv. Ensuring proposed development assesses and mitigates its impact on flood risk on and off site and includes measures to reduce overall flood risk.
- v. Where the assessment has identified that the proposed development is at flood risk (from any source) it must be demonstrated that the development will be safe for its lifetime through appropriate flood resilient and resistant design and include the provision of safe access and egress to an area of safe refuge.
- vi. Demonstrating how the cumulative impact of development on flooding to the immediate and surrounding area, and the Natura 2000 sites Portholme (SAC) and the Ouse Washes (SAC/SPA/Ramsar) downstream, has been addressed and reduced through the proposed development.

Site specific flood risk assessments will need to be submitted in support of development where:

- vii. Development proposals in flood zone 1 exceed 1ha, in accordance with national policy; or
- viii. Development proposals are in flood zones 2, 3a or 3b; or
- ix. Evidence exists (e.g. in the Strategic Flood Risk Assessment or areas identified by the Lead Local Flood Authority) of areas with a high risk of flooding or known to be at risk of flooding from other sources, such as surface water.

Where an increase in built footprint is proposed in undefended flood zone 3a or flood zone 3b, a site specific flood risk assessment should demonstrate that level-for- level and volume-for-volume floodplain compensation can be provided to ensure there is no increase in flood risk elsewhere.

Policy 93 - Sustainable drainage systems (SuDS)

All development proposals must incorporate suitable surface water drainage systems appropriate to the nature of the site. Post-

development run off rates should aim to achieve greenfield equivalents. The fact that a site is previously developed and has an existing high run-off rate will not constitute justification. Development proposals will need to demonstrate:

- i. The discharge location has sufficient capacity to receive the post development flows.
- ii. The proposed surface water drainage system has been designed to prevent flooding of internal property and neighbouring for all rainfall events up to the 1% annual exceedance probability event including the appropriate allowance for climate change.
- iii. Sufficient treatment stages have been incorporated to adequately remove pollutants and protect the local water environment, following the principles of the latest national guidance.
- iv. Provisions for safe conveyance and storage of flood waters should the capacity of the proposed drainage system become exceeded.
- v. Adequate arrangements for the management and maintenance of the proposed drainage system for its lifetime have been provided.
- vi. Compliance with national guidance, and that regard has been given to Bedford Borough Council's SuDS Supplementary Planning Document, and industry best practice.
- vii. Opportunities to improve water quality, amenity and biodiversity benefits have been realised.

Priority should be given to the following order of discharge locations:

To ground via infiltration techniques;

To an above ground water body;

To a surface water sewer.

Broadband

- 12.49 In March 2015 the government announced its intention to deliver ultrafast broadband (100Mbps) to nearly all UK premises, following its target of superfast coverage (24Mpbs) to 95% of the UK by the end of 2017.
- 12.50 There are several distinct advantages to the provision of reliable broadband to properties as noted in national policy, government papers and studies. A suitable communication infrastructure is essential for sustainable and more equitable economic growth, better connectivity in rural areas, enhancing the provision of local community facilities and services and allows for the consumption of media and shopping online.
- 12.51 The National Planning Policy Framework states "[in] preparing Local Plans, local planning authorities should support the expansion of electronic communications networks, including telecommunications and high speed broadband" (paragraph 43).

- 12.52 As part of a joint project with Central Bedfordshire, Luton Borough and Milton Keynes Councils, Bedford Borough Council has committed to providing superfast broadband in the borough, with a goal of 90% coverage by mid-2016, increasing to 97% coverage between 2016-2018 and 100% by 2020.
- 12.53 To facilitate these national and local aspirations, new development will be expected to provide the required industry standard infrastructure to allow for the installation and maintenance of superfast fibre optic broadband.
- 12.54 With broadband technology constantly improving and the continued goals of increasing speed, there is also a requirement to allow for the upgrade of current broadband with minimal disruption to customers.
- 12.55 The Council also wishes to minimise the risk of a 'digital divide' and facilitate the provision of superfast (and future iterations) broadband to rural areas.

Policy 94 - Broadband

The Council will seek on site infrastructure to support the installation of, and allow the future upgrade and maintenance of, fibre optic broadband technology.

- i. On sites of 10 dwellings and over and on all non-residential sites, all new properties must be served with an appropriate open access fibre optic infrastructure to enable high speed and reliable broadband connection in accordance with national and local objectives to increase coverage.
- ii. On sites of under 10 dwellings all new properties should be served with an appropriate open access fibre optic infrastructure to enable high speed and reliable broadband connection unless there is evidence which demonstrates that providing the required infrastructure is not feasible or economically viable.
- iii. Installed infrastructure should allow all premises that form part of the permitted development to access high speed broadband from day one of occupancy.

Utilities policies

12.56 The development of telecommunications infrastructure is mostly covered under permitted development. National guidance states local planning authorities should support the expansion of electronic communications infrastructure. Any proposed development will need to provide evidence it will not cause significant and irremediable interference with other electrical equipment. Radio and telecommunication masts and sites should be kept to a minimum, and the development of a new site will need to be justified.

Policy 95 - Domestic equipment

Where planning permission is required, the Council will require antennae and associated physical equipment for domestic use to be erected in positions that minimise visual impact. Where possible, the Council will seek the provision of communal facilities on larger developments to reduce the visual impact and require the removal of redundant equipment.

Policy 96 - Communications infrastructure

Where planning permission is necessary, the Council will grant planning permission for telecommunication masts and aerials, in line with national policy, provided that:

- i. There is no existing mast, structure or building that can be satisfactorily used for the purpose;
- ii. The proposal will replace existing masts or structures, or will facilitate future network development by reducing the need for additional masts or structures;
- iii. If the site is located in a conservation area or within the setting of a listed building, there is no suitable alternative site outside such areas and the public benefits of the proposal have been demonstrated to outweigh harm to the heritage asset;
- iv. Any reasonable fear of a health risk to members of the public has been addressed by the applicant confirming that the apparatus complies fully with the ICNIRP (International Commission on Non-ionising Radiation Protection) guidelines for limiting exposure to electromagnetic fields; and
- v. The proposal is designed, landscaped and screened to minimise any adverse impact on the appearance and amenity of its surroundings.

New sports and leisure facilities

- 12.57 Bedford has a diverse range of sports and leisure facilities. These include indoor and outdoor sports facilities such as football and rugby club venues, swimming pools, gyms and lawn bowling centres. There are also unique leisure facilities such as motor sports venues and indoor surfing and skydiving sites. The provision of open space in association with new development is addressed in Policy AD28 of the Allocations and Designations Local Plan 2013.
- 12.58 The most appropriate location for new sports and leisure facilities will differ depending on the type of facility proposed. For example, an equestrian centre is generally located outside of the urban area, whereas a children's play centre or indoor lawn bowling centre may be well suited within an urban area where it is most accessible.

12.59 Development such as landscaping, car parking and noise is addressed in other policies in the Local Plan.

Policy 97 - New sports and leisure facilities

Planning permission for new sports/leisure facilities (including indoor and outdoor facilities) will be granted where:

- i. It is demonstrated that the location is suitable for the proposed facility and
- ii. Provision is made for access for users travelling by foot, cycle and public transport and
- iii. There is no adverse effect on the highway network or the amenity of local residents and
- iv. Any outdoor lighting is positioned to illuminate the area required and not to cause light spill beyond the site and/or the sports pitch or leisure facility and
- v. It is demonstrated through a robust assessment of existing and future need for indoor/outdoor sports facilities, that the proposed facility or facilities are meeting an identified need for such facilities and
- vi. Any new facilities are constructed to have regard to Sport England/NGB technical design guidance, to ensure new facilities are fit for purpose.

New community facilities and extensions to community facilities

- 12.60 Community facilities such as meeting places, village halls, social club venues, sports venues, cultural buildings and places of worship are an important feature in settlements, particularly rural communities where they are a focal point for meetings and social events.
- 12.61 It is important that the facilities are located where they are easily accessible by foot from the particular village or community and are close to public transport routes (where applicable).
- 12.62 In order to ensure the provision of the most appropriate facility, evidence of need should be provided at the planning application stage which should involve consultation with the local community. It is acknowledged that some community facilities will serve a wider catchment than the immediate local area and some needs could be specific to particular users such as faith groups. Where appropriate, the facility should be designed to facilitate multiple uses. This could include space to deliver community health surgeries, a community library or café in addition to the traditional uses of a village hall such as meeting and function rooms.
- 12.63 While some community facilities are provided by developers as part of a legal agreement in association with a new housing development, the future management and maintenance of the facility needs to be established from the outset to ensure that the facility is viable and will not rely on public funding for its future operation. The ownership could be through a parish council, trust or non-profit organisation and

details would need to be provided to show how the future maintenance of the facilities will be provided, for example through hire charges or a commuted sum from a developer.

Policy 98 - New community facilities

New community facilities and extensions to existing facilities will be supported where all of the following requirements are met:

- i. The need for the facility or extension has been identified via research and consultation with the local community.
- ii. Where appropriate the facility has been designed to facilitate multiple uses.
- iii. The site is accessible by pedestrians as well as those traveling by vehicle or public transport (where applicable).
- iv. The ownership and future management of the facility is established.
- v. It is demonstrated that the future maintenance of the facility is financially secured which does not rely on local authority funding or developers contributions.

Loss of existing sports and community facilities

- 12.64 Safeguarding existing leisure and sports facilities is important to ensure that facilities are not lost to other types of development and that appropriate provision is made for the community to access these facilities. This applies to the loss of indoor and outdoor built facilities and includes private as well as publicly owned facilities.
- 12.65 Community facilities include meeting places, village halls, social club venues, sports venues, cultural buildings and places of worship. The loss of public houses is addressed by the shopping policies in chapter 11.
- 12.66 Some sports and recreation facilities are covered by the designation of a Village Open Space or an Urban Open Space in the Allocations and Designations Local Plan. Policy AD40 (Village Open Spaces and Views) and Policy AD43 (Urban Open Spaces and Gaps) outline that development will not be permitted on such land with this designation unless the reasons for designation would not be compromised or that there are other reasons that outweigh the need for the site to remain undeveloped.

Policy 99 – Loss of existing sports and community facilities

The loss of existing sports and community facilities will be permitted where either of the following can be demonstrated:

- i. Up to date evidence has been provided that demonstrates the facility is surplus to existing and future needs; or
- ii. The facility is to be relocated and is of a similar scale to the current facility (i.e. no net loss in floor area), is of an equivalent standard and able to serve the same community.

In the case of sports facilities, alternative sports facilities may be considered as a replacement if this can be justified with appropriate evidence of need.

13. Monitoring

- 13.1 The Local Plan 2030 will influence the way the borough is developed in the coming years. To assess how effective the Plan is in achieving the vision and objectives, the Council will fulfil its requirement to monitor the policies along with any other saved policies from other planning documents. It will do this through its monitoring reports, which the Council publishes on its website at reasonable, practicable intervals, in accordance with regulations.
- The monitoring reports will assess the success of the Plan in meeting its aims and objectives by looking at how the policies are implemented. Targets and indicators to measure the effects of policies will be completed at regular intervals.
- 13.3 The collection of data will be from a range of sources. These will include surveys carried out by the Council, for example housing, employment and retail completion surveys as well as the Strategic Housing Land Availability Assessment. Internal stakeholders will be consulted on areas the Council has direct knowledge of (such as cycleway improvements, tree preservation orders, historic environment assets). External and partner stakeholders will be consulted to provide further information on areas that affect development in the borough but is governed by other agencies (such as progress on the Forest of Marston Vale and town centre footfall figures).
- 13.4 If monitoring indicates that targets are not being met, consideration will be given on why that might be the case and whether the Local Plan requires reviewing as a result.

Appendix 1

Status of development plan policies

| Saved Policies from the 2002 Local Plan | Status – Delete, replace or save | To be superseded by policy in Local Plan 2030 |
|--|-------------------------------------|--|
| BOROUGH STRATEGY | | |
| S2 – Opportunity Sites | Replace | Policy 3S – Spatial Strategy |
| NATURAL ENVIRONMENT | | |
| NE3 – Sites of Local importance | Replace | Policy 42S – Protecting biodiversity and geodiversity |
| NE4 – Trees and Hedges | Replace | Policy 39 - Retention of Trees and Policy 40 – Hedgerows |
| NE6 – Woodland | Replace | Policy 38 - Landscaping in new development and Policy 39 - Retention of Trees |
| NE8 – Replacement provision | Replace | Policy 42S – Protecting biodiversity and geodiversity |
| NE9 – Conservation Management | Replace | Policy 42S – Protecting biodiversity and geodiversity and Policy 43 – Enhancing biodiversity |
| NE10 – Contributions to nature conservation | Replace | Policy 42S – Protecting biodiversity and geodiversity and Policy 43 – Enhancing biodiversity |
| NE11 – Access to the countryside and interpretation facilities | Replace | Policy 91 – Access to the Countryside |
| NE12 – Landscaping in association with development | Replace | Policy 38 - Landscaping in new development |
| NE13 – Landscape management and protection | Replace | Policy 37 – Landscape Character and Policy 38 - Landscaping in new development |

| Saved Policies from the 2002 Local Plan | Status – Delete, replace or save | To be superseded by policy in Local Plan 2030 |
|--|-------------------------------------|---|
| NE16 – Flooding | Replace | Policy 92 – Flood Risk |
| NE18 – Character of built areas | Replace | Policy 29 – Design quality and principles and Policy 35S – Green Infrastructure |
| NE20 – Landscape and environment improvement | Replace | Policy 37 – Landscape Character and Policy 38 - Landscaping in new development |
| NE24 – protection and enhancement of water resources | Replace | Policy 50S – Water resources |
| BUILT ENVIRONMENT | | |
| BE1 – Mixed uses | Replace | Policy 29 – Design quality and principles Policy 79 – Kempston district centre – new retail development, Policy 82 – Local centres (including rural key service centres) – changes of use, Policy 85 – Impact of town centre uses and |
| BE2 – Mixed use in opportunity sites | Delete | Delete as relates to 2002 Opportunity sites |
| BE3 – Uses and infrastructure to promote self-sustaining communities | Replace | Policy 28S – Place making, Policy 58S – Affordable Housing, Policy 59S – Housing Mix, Policy 86S – Delivering Infrastructure |
| BE4 – Mixed uses in residential areas | Replace | Policy 30 – The impact of development – design impacts and Policy 31 – The impact of development – access impacts |
| BE7 – Renewable energy – criteria | Replace | Policy 55 – Renewable energy – district heating Policy 56 – Renewable energy – broad locations suitable for renewable energy development and Policy 57 – Renewable energy – general impact |

| Saved Policies from the 2002 Local | Status – Delete, | To be superseded by policy in Local Plan 2030 |
|---|------------------|--|
| Plan | replace or save | |
| BE8 – Energy efficiency layouts | Replace | Policy 54 – Energy efficiency |
| BE9 – Protecting the character of Conservation Areas | Replace | Policy 41S – Historic environment and heritage assets |
| BE11 – Setting of conservation areas | Replace | Policy 41S – Historic environment and heritage assets |
| BE13 – Demolition of conservation areas | Replace | Policy 41S – Historic environment and heritage assets |
| BE15 – Protecting views and open spaces | Replace | Policy 28S – Place making and Policy 41S – Historic environment and heritage assets |
| BE16 – new advertisements/shop fronts in Conservation Areas | Replace | Policy 34 – Advertisements and Policy 41S – Historic environment and heritage assets |
| BE18 – Demolition of listed buildings | Replace | Policy 41S – Historic environment and heritage assets |
| BE19 – Alterations to listed buildings | Replace | Policy 41S – Historic environment and heritage assets |
| BE20 – change of use of listed buildings | Replace | Policy 41S – Historic environment and heritage assets |
| BE21 – Setting of listed buildings | Replace | Policy 41S – Historic environment and heritage assets |
| BE22 – Recording of listed buildings | Replace | Policy 41S – Historic environment and heritage assets |
| BE23 – Archaeology | Replace | Policy 41S – Historic environment and heritage assets |
| BE24 – Archaeology | Replace | Policy 41S – Historic environment and heritage assets |

| Saved Policies from the 2002 Local Plan | Status – Delete, replace or save | To be superseded by policy in Local Plan 2030 |
|--|----------------------------------|---|
| BE25 – Archaeology | Replace | Policy 41S – Historic environment and heritage assets |
| BE26 – Historic Parks and Gardens | Replace | Policy 41S – Historic environment and heritage assets |
| BE27 – Barn Conversions | Replace | Policy 65 – Reuse of rural buildings in the countryside |
| BE28 – New Agricultural Buildings | Replace | Policy 65 – Reuse of rural buildings in the countryside |
| BE29 – High Standard of Design | Replace | Policy 28S – Place making and |
| | | Policy 29 – Design quality and principles |
| BE30 – Material considerations in the control of new development | Replace | Policy 29 – Design quality and principles |
| BE31 – Statement of design principles | Replace | Policy 29 – Design quality and principles |
| BE32 – Development on the edge of urban areas and villages | Replace | Policy 3S – Spatial Strategy |
| BE34 – Development adjoining main road and rail routes | Replace | Policy 38 - Landscaping in new development |
| BE35 – Achieving quality in residential layouts | Replace | Policy 29 – Design quality and principles |
| BE36 – Space about buildings | Replace | Policy 30 – The impact of development – design impacts |
| BE37 – Overdevelopment | Replace | Policy 30 – The impact of development – design impacts |
| BE38 – Landscaping | Replace | Policy 38 – Landscaping in new development |

| Saved Policies from the 2002 Local Plan | Status – Delete, replace or save | To be superseded by policy in Local Plan 2030 |
|---|-------------------------------------|--|
| BE39 – Landscaping | Replace | Policy 38 – Landscaping in new development |
| BE40 – Landscaping | Replace | Policy 38 – Landscaping in new development |
| BE41 – Control of advertisements | Replace | Policy 34 - Advertisements |
| BE42 – Lighting | Replace | Policy 32 – The impact of development – disturbance and pollution impacts |
| BE43 – Public Spaces | Replace | Policy 28S – Place Making |
| BE44 – Public Art | Replace | Policy 28S – Place Making |
| BE45 – Community safety and crime prevention | Replace | Policy 32 – The impact of development – disturbance and pollution impacts |
| BE46 – Security shutters | Replace | Policy 29 – Design quality and principles and Policy 30 – The impact of development – design impacts |
| BE47 – Overhead power lines and electro-magnetic fields | Replace | Policy 57 - Renewable energy – general impact and Policy 96 – Communications Infrastructure |
| BE48 – Accessible environments | Replace | Policy 31 – The impact of development - access impacts |
| BE49 – Accessible environments | Replace | Policy 31 – The impact of development - access impacts |
| HOUSING | | |
| H2 – Britannia Iron Works | Save | Development under construction |
| H3 – Austin Cannons | Delete | Development completed |

| Saved Policies from the 2002 Local Plan | Status – Delete, replace or save | To be superseded by policy in Local Plan 2030 |
|---|-------------------------------------|---|
| H5 - College Street Kempston | Delete | Development completed |
| H6 – Biddenham Loop | Save | Development under construction |
| H7 – Land west of Kempston | Save | Development under construction |
| H8 – Land north of Bromham Road, Biddenham | Save | Development under construction |
| H9 – Land at Shortstown | Save | Development under construction |
| H10A – land north of Brickhill | Delete | Development completed |
| H10b – Land north of Norse Road | Delete | Development completed |
| H11 – Land south of Fields Road, Wootton | Save | Development under construction |
| H12 – Land north of Fields Road, Wootton | Save | Development under construction |
| H13 – Land off Rousebury Road, Stewartby | Save | Development under construction |
| H14 – Elstow Storage Depot | Save | Development under construction |
| H18 – New Road, Great Barford | Delete | Development completed. |
| H23 – Housing in second order villages | Save | |

| Saved Policies from the 2002 Local Plan | Status – Delete, replace or save | To be superseded by policy in Local Plan 2030 |
|--|-------------------------------------|--|
| H24 – Residential development in SPA villages | Replace | Policy 5S – Development in villages with a Settlement Policy Area |
| H26 – Housing in the Open Countryside | Replace | Policy 7S – Development in the countryside |
| H27 – Agricultural Workers Dwellings | Replace | Policy 68 – Accommodation for rural workers |
| H28 – Replacement dwellings in the open countryside | Replace | Policy 66 – The replacement and extension of dwellings in the countryside |
| H29 – Extensions to dwellings in the open countryside | Replace | Policy 30 – The impact of development – design impacts and Policy 66 – The replacement and extension of dwellings in the countryside |
| H34 – Mobility housing | Replace | Policy 59S – Housing mix |
| H37 – Mobile homes | Replace | Policy 59S – Housing mix |
| H38 – changes to existing dwellings and the development of garden land | Replace | Policy 30 - The impact of development – design impacts, Policy 31 - The impact of development – access impacts, Policy 32 - The impact of development – disturbance and pollution impacts, and Policy 33 - The impact of development – infrastructure impacts. |
| H39 – loss of residential stock | Delete | No longer needed. |
| EMPLOYMENT AND TOURISM | | |
| E2 – Land south of Cambridge Road | Save | Part of site remains to be developed |
| E5 – Land east of B530 | Delete | Development completed |
| E9 – Coronation Brickworks | Delete | Development completed |

| Saved Policies from the 2002 Local Plan | Status – Delete, replace or save | To be superseded by policy in Local Plan 2030 |
|---|-------------------------------------|---|
| E10 – Elstow Brickworks | Save | Wixams development under construction |
| E11 – Thurleigh Airfield | Delete | Policy 70 – Key Employment Sites |
| E13 – Redevelopment of employment sites | Replace | Policy 70 – Key employment sites Policy 71 – Other employment sites |
| E14 – Working from home | Delete | No longer needed |
| E15 – Business uses in residential areas | Delete | No longer needed |
| E16 – Premises for small businesses | Delete | No longer needed |
| E17 – Business use within SPAs | Replace | Policy 5S - Development in villages with a Settlement Policy Area |
| E18 – Re-use of rural buildings | Replace | Policy 65 – Reuse of rural buildings in the countryside |
| E19 – Loss of employment sites in the countryside/rural settlements | Replace | Policy 70 Key employment sites Policy 71 – Other employment sites |
| E20 – Intensification on existing employment sites | Replace | Policy 29 - Development quality and principles |
| E21 – Farm diversification | Delete | No longer needed |
| E22 – Equestrian development | Replace | Policy 30 –The impacts of development –design impacts Policy 31 –The impacts of development – access impacts Policy 32 – The impacts of development – disturbance and pollution impacts |

| Saved Policies from the 2002 Local Plan | Status – Delete, replace or save | To be superseded by policy in Local Plan 2030 |
|--|-------------------------------------|--|
| | | Policy 33 - The impacts of development – infrastructure impacts |
| E23 – Encouraging tourism | Replace | Policy 76 – Improvement and provision of new visitor facilities |
| E24 – Provision of signposting | Delete | No longer needed |
| E25 – Tourist accommodation | Replace | Policy 76 – Improvement and provision of new visitor accommodation |
| E26 – Touring caravans | Replace | Policy 76 – Improvement and provision of new visitor accommodation |
| E27 – Static caravans/chalets | Replace | Policy 76 – Improvement and provision of new visitor accommodation |
| SHOPPING | | |
| SH7 – New local shopping facilities | Replace | Policy 81 – New shops in local centres |
| SH11 – Farm shops | Delete | No longer needed |
| SH12 – Comparison retail outside primary and district centre areas | Replace | Reference in paragraph 11.47 |
| SH13 – Comparison retail – type of goods and sub-division | Replace | Reference in paragraph 11.47 |
| SH16 – New convenience retail development | Replace | Reference in paragraph 11.47 |
| SH17 – New convenience retail development | Replace | Reference in paragraph 11.47 |
| SH19 – Restaurants and take-aways | Replace | Policy 81 – New shops in local centres |

| Saved Policies from the 2002 Local Plan | Status – Delete, replace or save | To be superseded by policy in Local Plan 2030 |
|--|----------------------------------|--|
| SH20 – Amusement centres | Replace | Policy 85 – Impact of town centre uses |
| BEDFORD TOWN CENTRE | | |
| TC8 – Town centre residential use | Replace | Policy 15 – Town centre uses |
| TRANSPORT | | |
| T3 – Strategic routes in the rural area | Delete | Policy related to the A421 which has been completed. |
| T4 – Reducing highway impact | Replace | Policy 32 – The impact of development – disturbance and pollution impacts |
| T6 – Public transport infrastructure | Replace | Policy 87– Public transport Policy 90S – Transport Infrastructure and network improvements |
| T7 – Developer contributions for public transport measures | Replace | Policy 86S - Delivering Infrastructure Policy 87 – Public transport |
| T8 – Rail network | Replace | Policy 90S – Transport infrastructure and network improvements |
| T9 – Rail services | Replace | Policy 90S Transport infrastructure and network improvements |
| T10 – Access to rail stations and services | Replace | Policy 90S - Transport infrastructure and network improvements |
| T11 – Rail freight links | Delete | No longer needed |
| T12 – River boat services | Delete | No longer needed |
| T15 – Parking | Replace | Policy 31 – The impact of development – access impacts |
| T19 – Coach parking | Delete | No longer needed |

| Saved Policies from the 2002 Local Plan | Status – Delete, replace or save | To be superseded by policy in Local Plan 2030 |
|--|-------------------------------------|---|
| T20 – Safety and traffic calming | Replace | Policy 31 – The Impact of development – access impacts |
| T21 – Accessibility for less mobile people | Replace | Policy 31 – The impact of development – access impacts |
| LEISURE AND RECREATION | | |
| LR1 - New sports and leisure facilities | Replace | Policy 97 – New sports and leisure facilities |
| LR2 – Adverse effects of development | Replace | Policy 32 – The impact of development – disturbance and pollution impacts |
| LR3 – Golf | Replace | Policy 97 – New sports and leisure facilities |
| LR4 – Rowing course | Save | Development started. |
| LR5 – Radwell Lakes | Delete | No longer needed |
| LR6 – Arts venue | Replace | Policy 85 – Impact of Town Centre Uses |
| LR7 – Use of River Great Ouse | Replace | Policy 44 – River Great Ouse |
| LR8 – Riverside Close amenity space | Delete | Replaced by Policy AD43 |
| LR9 – Moorings | Replace | Policy – River Great Ouse |
| LR10 – Access to countryside | Replace | Policy 91 – Access to the countryside |
| LR11 – Noise generation | Replace | Policy 97 – New sports and leisure facilities |
| LR12 – Santa Pod Raceway | Replace | Policy 97 – New sports and leisure facilities |

| Saved Policies from the 2002 Local Plan | Status – Delete, replace or save | To be superseded by policy in Local Plan 2030 |
|--|-------------------------------------|--|
| 1 | l opiuoo oi outo | |
| LR13 – Loss of leisure facilities | Replace | Policy 99 – Loss of existing sports and community facilities |
| LR14 – Playing fields and allotments | Replace | Policy 99 – Loss of existing sports and community facilities |
| LR18 – Recreation/community uses | Replace | Policy 99 – Loss of existing sports and community facilities |
| LR19 – Provision of new community facilities | Replace | Policy 98 – New community facilities |
| UTILITIES AND TELECOMS | | |
| U2 – Floodplain | Replace | Policy 92 – Flood risk and |
| | | Policy 93 – Sustainable drainage systems |
| U3 – Waste water management | Replace | Policy 86S – Delivering infrastructure |
| U4 – Satellite dishes etc | Replace | Policy 95 – Domestic equipment |
| U5 – Telecommunications equipment | Replace | Policy 94 – Broadband and |
| | | Policy 96 – Communications Infrastructure |
| | | |

| Core Strategy and Rural Issues Plan Policies (2008) | Status – Delete, replace or save | To be superseded by policy in Local Plan 2030 |
|---|----------------------------------|---|
| CP1 – Spatial strategy | Replace of save | Policy 3S – Spatial strategy |
| CP2 – Sustainable development principles | Replace | Policy 37 – Landscape character Policy 41S - Historic environment and heritage assets Policy 42S - Protecting biodiversity and geodiversity Policy 46S - Use of previously developed land and use of undeveloped land Policy 51S – Climate change strategic approach Policy 87 – Public transport |
| | | Policy 97 - New sports and leisure facilities |
| CP3 – The location of development in the Growth Area | Replace | Policy 3S – Spatial Strategy |
| CP4 – Key service centres in the Growth Area | Replace | Policy 4S – Amount and distribution of housing development |
| CP5 – Sequential approach to the allocation of land for residential and employment Development in the Growth Area | Replace | Policy 3S – Spatial Strategy and Policy 4S – Amount and distribution of housing development |
| CP6 – The scale and pace of housing development in the Growth Area | Replace | Policy 4S – Amount and distribution of housing development |
| CP7 – Meeting housing needs | Replace | Policy 4S – Amount and distribution of housing development |

| Core Strategy and Rural Issues Plan Policies (2008) | Status – Delete, replace or save | To be superseded by policy in Local Plan 2030 |
|--|----------------------------------|---|
| CP8 – Affordable housing in the borough | Replace | Policy 58S – Affordable Housing |
| CP9 – Accommodation for Gypsies, Travellers and Travelling Showpeople | Replace | Policy 61 – Provision of Gypsies and Traveller pitches and Travelling Showpeople plots |
| | | Policy 62 - Kempston Hardwick Gypsy and Traveller Site |
| CP10 – The creation of jobs | Replace | Policy 69S - Amount and distribution of employment development |
| CP11 – Employment land | Replace | Policy 69S - Amount and distribution of employment development Policy 70 – Key employment sites Policy 71 – Other employment sites Policy 72S – Additional strategic employment development |
| CP12 – Settlement policy areas | Delete | Definition transferred to Local Plan 2030 |
| CP13 – The countryside and development within it | Replace | Policy 7S – Development in the countryside |
| CP14 – Location of development in the Rural Policy Area | Replace | Policy 5S – Development in villages with a Settlement Policy Area Policy 6 – Development in Small Settlements Policy 7S – Development in the Countryside |
| CP15 – Rural key service centres | Replace | Policy 4S – Amount and distribution of housing development |
| CP16 – Housing in the Rural Policy Area | Replace | Policy 4S – Amount and distribution of housing development |

| Replace | Policy 67 – Affordable housing to meet local needs in the rural area |
|---------|---|
| | Folicy of – Anordable housing to meet local needs in the rural area |
| Replace | Policy 75 – New employment development in the countryside Policy 82 – Local centres (including rural key service centres) – changes of use Policy 83 – Neighbourhood centres and individual shops – changes of use Policy 98 – New community facilities |
| Replace | Policy 77S – Hierarchy of town centres |
| Replace | Policy 77S – Hierarchy of town centres |
| Replace | Policy 29 – Design quality and principles |
| Replace | Policy 35S – Green Infrastructure |
| Replace | Policy 41S – Historic Environment & Heritage Assets |
| Replace | Policy 37 – Landscape character |
| Replace | Policy 42S – Protecting biodiversity and geodiversity and Policy 43 – Enhancing biodiversity |
| Replace | Policy 51S – Climate change strategic approach |
| | Replace Replace Replace Replace Replace Replace Replace |

| Core Strategy and Rural Issues Plan Policies (2008) | Status – Delete, replace or save | To be superseded by policy in Local Plan 2030 |
|---|----------------------------------|--|
| CP27 – Strategic transport infrastructure | Replace | Policy 90S – Transport infrastructure and network improvements |
| CP28 – Local Transport Plan | Replace | Policy 90S – Transport infrastructure and network improvements |
| CP29 – Accessibility | Replace | Policy 90S – Transport infrastructure and network improvements |
| CP30 – Developer contributions | Replace | Policy 86S - Delivering infrastructure |
| CP31 – Plan monitor and manage | Delete | No longer needed |

| Town Centre Area Action Plan Policies (2008) | Status – Delete, replace or save | To be superseded by policy in Local Plan 2030 |
|--|-------------------------------------|---|
| TC1 Definition of the town centre | Replace | Policy 15 – Town Centre Areas |
| TC2 Improving the retail offer | Replace | Policy 15 – Town centre uses |
| TC3 Primary shopping area and primary shopping frontages | Replace | Policy 15 – Town centre uses |
| TC4 Secondary shopping frontages | Replace | Policy 15 – Town centre uses |
| TC5 Office development | Replace | Policy 15 – Town centre uses |

| Town Centre Area Action Plan Policies (2008) | Status - Delete, replace or save | To be superseded by policy in Local Plan 2030 |
|---|-------------------------------------|---|
| TC6 Office development sites | Replace | Policy 85 – Impact of town centre uses |
| TC7 New retail quarter Bedford Town Centre West | Replace | Delete as completed |
| TC8 New retail quarter ~ retail reinvestment and the High Street | Replace | Policy 15 – Town centre uses and Policy 16 – Bedford High Street |
| TC9 Cultural quarter ~ Castle Lane | Delete | Development completed |
| TC10 Cultural quarter ~ Cecil Higgins Art Gallery & Bedford Museum | Delete | Development completed |
| TC11 Riverside quarter Riverside Square | Delete | Development completed |
| TC12 Riverside quarter Shire Hall and the Bank building site | Replace | Policy 16 – Bedford High Street and Policy 17 – Riverside development |
| TC13 Station quarter Bedford Station | Replace | Policy 10 – The station area, Ashburnham Rd, Bedford |
| TC14 St Mary's quarter | Replace | Policy 17 – Riverside development |
| TC15 Kingsway quarter | Replace | Policy 14 – Land south of the river, Bedford |
| TC16 Land at Lime Street | Delete | No longer needed |

| Town Centre Area Action Plan | Status – Delete, | To be superseded by policy in Local Plan 2030 |
|---|------------------|--|
| Policies (2008) | replace or save | |
| TC17 Progress Ford The Broadway | Delete | No longer needed |
| TC18 Junction/ network improvements 2006-2011 | Replace | Policy 90S – Transport infrastructure and network improvements |
| TC19 Network improvements post 2011 | Replace | Policy 90S – Transport infrastructure and network improvements |
| TC20 Development related network improvements | Replace | Policy 90S – Transport infrastructure and network improvements |
| TC21 Walking and cycle routes | Replace | Policy 17 – Riverside development |
| | | Policy 31 – The impact of development- access impacts |
| TC22 Pedestrian connections | Replace | Policy 17 – Riverside development |
| | | Policy 31 – The impact of development- access impacts |
| TC23 Public transport interchange/services | Replace | Policy 87 – Public transport |
| TC24 Parking | Replace | Policy 31 – The impact of development- access impacts |
| TC25 Housing mix | Replace | Policy 59S – Housing mix |
| TC26 Living over the shop | Replace | Policy 15 –Town centre uses |
| TC27 Heritage | Replace | Policy 41S – Historic environment and heritage assets |
| TC28 Tourism | Replace | Policy 79 – Improvement and provision of new visitor accommodation |

| Status - Delete, replace or save | To be superseded by policy in Local Plan 2030 |
|----------------------------------|---|
| Replace | Policy 17 - Riverside development |
| Replace | Policy 17 - Riverside development |
| Replace | Policy 42S – Protecting biodiversity and geodiversity and Policy 43 – Enhancing biodiversity |
| Replace | Policy 15 – Town Centre uses |
| Replace | Policy 29 – Design quality and principles and Policy 34 – Advertisements |
| Delete | No longer needed |
| Replace | Policy 30 –The impacts of development –design impacts Policy 31 –The impacts of development – access impacts Policy 32 – The impacts of development – disturbance and pollution impacts Policy 33 - The impacts of development – infrastructure impacts |
| Replace | Policy 8 – Key development sites in St Paul's Square, Bedford |
| Replace | Policy 15 – Town centre uses |
| Delete | No longer needed |
| Replace | Policy 29 – Design quality and principles |
| | Replace Replace Replace Replace Replace Replace Replace Replace Delete Replace Replace Delete Replace Replace |

| Town Centre Area Action Plan | Status - Delete, | To be superseded by policy in Local Plan 2030 |
|------------------------------|------------------|---|
| Policies (2008) | replace or save | |
| TC40 Developer contributions | Replace | Policy 86S – Delivering infrastructure |
| TC41 Submission requirements | Delete | No longer needed |

| Allocations and Designations Local | Status - Delete, | Proposed policy in Local Plan 2030 |
|------------------------------------|------------------|--|
| Plan Policies (2013) | replace or save | |
| AD1 Sustainable Development Policy | Save | |
| AD2 Sustainable Design and | Replace | Policy 54 – Energy efficiency |
| Construction | | |
| AD3 Land at Hall End Road, Wootton | Save | |
| AD4 Land at Old Ford End Road, | Save | |
| Queens Park, Bedford | | |
| AD5 Wixams Northern Expansion | Delete | No longer needed (de-allocated, permission granted for employment use) |
| AD6 Land South of Ford End Road, | Replace | Policy 12 – Land at Ford End Road, Bedford |
| Bedford | | |
| AD7 Land East of Eastcotts Road, | Save | |
| Bedford | | |

| Allocations and Designations Local | Status - Delete, | Proposed policy in Local Plan 2030 |
|---|------------------|------------------------------------|
| Plan Policies (2013) | replace or save | |
| AD8 Dallas Road, Kempston | Delete | No longer needed (de-allocated) |
| AD9 St Bede's School, Bedford | Delete | Development completed |
| AD10 Lansdowne Road, Warwick | Save | |
| Avenue and Dynevor Road, Bedford | | |
| AD11 Land at Medbury Farm, Elstow | Save | |
| AD12 Land at Bell Farm, Kempston | Save | |
| AD13 Marston Vale Innovation Park | Save | |
| Phase 2, Wootton | | |
| AD14 Land at Cardington Cross, Bedford | Delete | Development completed |
| AD15 Manton Lane Reservoir Site, | Save | |
| Bedford | | |
| AD16 Land West of Manton Lane, Bedford | Save | |
| AD17 Land West of the B530, Kempston | Save | |
| AD18 Land North of the A6-A428 Link | Save | |
| Road, Bedford | | |

| Allocations and Designations Local Plan Policies (2013) | Status - Delete, replace or save | Proposed policy in Local Plan 2030 |
|---|----------------------------------|-------------------------------------|
| | | |
| AD19 Land at Manton Lane, Bedford | Save | |
| AD20 Land at Bedford Road, Great Barford | Save | Under construction |
| AD21 Land at Chawston Lake, Roxton Road, Wyboston | Save | |
| AD22 Land North of Ravensden Road, Salph End, Renhold | Save | |
| AD23 Bedford River Valley Park Enabling Development | Save | |
| AD24 Green Infrastructure Opportunity Zones | Save | |
| AD25 Forest of Marston Vale | Replace | Policy 36S – Forest of Marston Vale |
| AD26 Bedford River Valley Park | Save | |
| AD27 Bedford to Milton Keynes Waterway Park | Save | |
| AD28 Provision of Open Space and Built Facilities in Association with New | Save | |

| Allocations and Designations Local | Status - Delete, | Proposed policy in Local Plan 2030 |
|--|------------------|--|
| Plan Policies (2013) | replace or save | |
| Development | | |
| AD29 Kempston District Centre – new retail facilities | Replace | Policy 79 – Kempston district centre – new retail development |
| AD30 Kempston District Centre – changes of use | Replace | Policy 80 - Kempston District Centre – changes of use |
| AD31 Local Centres – new retail facilities | Replace | Policy 84 – All shop units |
| AD32 Local Centres and Other Defined Retail Centres | Replace | Policy 82 – Local Centres (including rural key service centres) – changes of use |
| AD33 Individual Shops and Undefined Retail Centres | Replace | Policy 84 – All shop units |
| AD34 All Shop Units | Replace | Policy 84 – All shop units |
| AD35 Road Schemes | Replace | Policy 90S – Transport infrastructure and network improvements |
| AD36 Pedestrian Routes | Save | |
| AD37 Park and Ride Facilities | Delete | |
| AD38 Commercial Vehicle Parking and Motorists Facilities | Save | |

| Allocations and Designations Local | Status - Delete, | Proposed policy in Local Plan 2030 |
|---|------------------|------------------------------------|
| Plan Policies (2013) | replace or save | |
| AD39 Cycling | Save | |
| AD40 Village Open Spaces and Views | Save | |
| AD41 Urban Area Boundary | Save | |
| AD42 Local Gaps | Save | |
| AD43 Urban Open Spaces and Gaps | Save | |
| AD44 Former Land Settlement Association Area | Save | |

| Bedfordshire and Luton Minerals and Waste Local Plan Policies (2005) | Status - Delete, replace or save | To be superseded by policy in Local Plan 2030 |
|--|----------------------------------|---|
| W4 – Waste minimisation | Replace | Policy 49 - Waste |
| W5 – Management of wastes at source: waste audits | Replace | Policy 49 - Waste |
| W16 – Landfill gas | Delete | All landfill sites in Bedfordshire which produce landfill gas, now extract landfill gas and produce energy from it. This is also a requirement of the environmental permitting process. WSP9 of the 2014 M&W Local Plan also deals with landfill gas proposals. |

| Bedfordshire and Luton Minerals and Waste Local Plan Policies (2005) | Status – Delete, replace or save | To be superseded by policy in Local Plan 2030 |
|--|-------------------------------------|---|
| W17 – Land raising | Save | Also relevant is Policy 48 – Minerals and waste restoration policy |
| W22 – Safeguarding existing sites | Save | |
| GE1 – Matters to be addressed in planning applications | Delete | |
| GE2 – Restoration/improvement of Marston Vale | Replace | Policy 36S – Forest of Marston Vale |
| GE3 – Environmental Improvement of the Greensand Trust area | | Not relevant to Bedford borough |
| GE4 – Environmental Improvement of Ivel and Ouse Valleys (The Ivel and Ouse Countryside Project) | | Not relevant to Bedford borough |
| GE5 – Protection of Green Belt Land | | Nor relevant to Bedford borough |
| GE6 – Protection of Best and Most Versatile agricultural land | Replace | Policy 46S – Use of previously developed land and use of undeveloped land |
| GE7 – Protection of the Chilterns Area of Outstanding Natural Beauty (AONB) | | Nor relevant to Bedford borough |
| GE8 – Protection of AGLV | Delete | No longer needed |

| Bedfordshire and Luton Minerals and Waste Local Plan Policies (2005) | Status – Delete, replace or save | To be superseded by policy in Local Plan 2030 |
|--|-------------------------------------|---|
| GE9 – Landscape protection and landscaping | Replace | Policy 38 – Landscaping in new development |
| GE10 – Protection/enhancement of trees and woodland | Replace | Policy 39 – Retention of trees |
| GE11 – Protection of sites of national nature conservation importance | Replace | Policy 42S – Protecting biodiversity and geodiversity |
| GE12 – Protection of locally designated nature conservation sites, regionally important geological/geomorphological sites (RIGS) and undesignated sites of significant conservation interest | Replace | Policy 42S – Protecting biodiversity and geodiversity |
| GE13 – Species of Habitat Protection and Enhancement | Replace | Policy 43 – Enhancing biodiversity |
| GE14 – Archaeology | Replace | Policy 41S – Historic environment and heritage assets |
| GE15 – Statutorily designated Historic Buildings and Sites | Replace | Policy 41S – Historic environment and heritage assets |
| GE16 – Local Historic Buildings, Conservation Areas and Historic | Replace | Policy 41S – Historic environment and heritage assets |

| Bedfordshire and Luton Minerals and Waste Local Plan Policies (2005) | Status - Delete, replace or save | To be superseded by policy in Local Plan 2030 |
|--|----------------------------------|---|
| Environment Sites | • | |
| GE17 – Pollution control | Replace | Policy 47S – Pollution, disturbance and contaminated land |
| GE18 – Disturbance | Replace | Policy 47S – Pollution, disturbance and contaminated land |
| GE19 – Flooding | Replace | Policy 92 – Flood Risk |
| GE20 – Water resources | Replace | Policy 50S – Water resources |
| GE21 – Public Rights of Way | Replace | Policy 91 – Access to the countryside |
| GE22 – Transport: alternative means | Replace | Policy 30 –The impacts of development –design impacts Policy 31 –The impacts of development – access impacts Policy 32 – The impacts of development – disturbance and pollution impacts Policy 33 - The impacts of development – infrastructure impacts |
| GE23 – Transport: suitability of local road network | Replace | Policy 88 – Impact of transport on people, places and environment |
| GE24 – Ancillary minerals and waste developments | Replace | Policy 48 – Minerals and waste restoration policy |
| GE25 – Buffer zones | Replace | Policy 47S – Pollution, disturbance and contaminated land |
| GE26 – Restoration | Replace | Policy 48 – Minerals and waste restoration policy |

| Bedfordshire and Luton Minerals and Waste Local Plan Policies (2005) | Status – Delete, replace or save | To be superseded by policy in Local Plan 2030 |
|--|-------------------------------------|---|
| GE27 – Aftercare | Replace | Policy 48 – Minerals and waste restoration policy |

Strategic Policies

The strategic policies of the local plan are distributed throughout this document and can be found within the relevant chapters. In order to distinguish them, they are given an "S" suffix after the policy number. The following table lists the strategic policies.

| Policy | Strategic policy name | Chapter |
|--------|--|---|
| 2S | Healthy communities | Health |
| 3S | Spatial strategy | Strategy |
| 4S | Amount and distribution of housing development | Strategy |
| 5S | Development in villages with a Settlement Policy Area | Strategy |
| 7S | Development in the countryside | Strategy |
| 28S | Place making | Place making |
| 35S | Green infrastructure | Place making |
| 36S | Forest of Marston Vale | Place making |
| 41S | Historic environment and heritage assets | Place making |
| 42S | Protecting biodiversity and geodiversity | Place making |
| 46S | Use of previously developed land and use of undeveloped land | Resources and climate change |
| 47S | Pollution, disturbance and contaminated land | Resources and climate change |
| 50S | Water resources | Resources and climate change |
| 51S | Climate change strategic approach | Resources and climate change |
| 58S | Affordable housing | Places and allocations |
| 59S | Housing mix | Places and allocations |
| 69S | Amount and distribution of employment development | Economy |
| 72S | Additional strategic employment development | Economy |
| 77S | Hierarchy of town centres | Economy |
| 86S | Delivering Infrastructure | Plan Implementation and Infrastructure Delivery |
| 90S | Transport infrastructure and network improvements | Plan Implementation and Infrastructure Delivery |

All local plan policies

| Policy number | Policy name |
|---------------|---|
| 1S | Reviewing the Local Plan 2030 |
| 2S | Healthy communities |
| 3S | Spatial strategy |
| 4S | Amount and distribution of housing development |
| 5S | Development in villages with a Settlement Policy Area |
| 6 | Development in Small Settlements |
| 7S | Development in the countryside |
| 8 | Key development sites in St Paul's Square |
| 9 | Land at Duckmill Lane / Bedesman Lane, Bedford |
| 10 | The station area, Ashburnham Rd, Bedford |
| 11 | Greyfriars, Bedford |
| 12 | Land at Ford End Road, Bedford |
| 13 | Land at Borough Hall, Bedford |
| 14 | Land south of the river, Bedford |
| 15 | Town centre uses |
| 16 | Bedford High Street |
| 17 | Riverside development |
| 18 | Land at Gold Lane, Biddenham |
| 19 | Land at 329 Bedford Road, Kempston |
| 20 | Land at Mowbray Road, Bedford |
| 21 | Land north of Beverley Crescent, Bedford |
| 22 | Land at Lodge Hill, Bedford |
| 23 | Land to the rear of Bromham Road, Biddenham |
| 24 | Land at Grazehill, Bedford |
| 25 | Former Stewartby Brickworks |
| 26 | Opportunity Sites |
| 27 | Land north of School Lane, Roxton |
| 28S | Place making |
| 29 | Design quality and principles |
| 30 | The impact of development – design impacts |
| 31 | The impact of development – access impacts |

| Policy number | Policy name |
|---------------|--|
| 32 | The impact of development – disturbance and pollution impacts |
| 33 | The impact of development – infrastructure impacts |
| 34 | Advertisements |
| 35S | Green infrastructure |
| 36S | Forest of Marston Vale |
| 37 | Landscape character |
| 38 | Landscaping in new development |
| 39 | Retention of trees |
| 40 | Hedgerows |
| 41S | Historic environment and heritage assets |
| 42S | Protecting biodiversity and geodiversity |
| 43 | Enhancing biodiversity |
| 44 | River Great Ouse |
| 45 | Local Green Space |
| 46S | Use of previously developed land and use of undeveloped land |
| 47S | Pollution, disturbance and contaminated land |
| 48 | Minerals and waste restoration policy |
| 49 | Waste |
| 50S | Water resources |
| 51S | Climate change strategic approach |
| 52 | Water demand |
| 53 | Development layout and accessibility |
| 54 | Energy efficiency |
| 55 | Renewable energy – district heating |
| 56 | Renewable energy – broad locations suitable for renewable energy development |
| 57 | Renewable energy – general impact |
| 58S | Affordable housing |
| 59S | Housing mix |
| 60 | Specialist housing |
| 61 | Provision of Gypsy and Traveller pitches and Travelling Showpeople plots |
| 62 | Kempston Hardwick Gypsy and Traveller site |
| 63 | Proposals for Traveller sites on unallocated land in the countryside |
| 64 | Design of Gypsy, Traveller and Travelling Showpeople sites |
| 65 | Reuse of rural buildings in the countryside |
| 66 | The replacement and extension of dwellings in the countryside |
| 67 | Affordable housing to meet local needs in the rural area |

| Policy number | Policy name |
|---------------|--|
| 68 | Accommodation for rural workers |
| 69S | Amount and distribution of employment development |
| 70 | Key employment sites |
| 71 | Other employment sites |
| 72S | Additional strategic employment development |
| 73 | Wyboston Lakes |
| 74 | Employment skills |
| 75 | New employment development in the countryside |
| 76 | Improvement and provision of new visitor accommodation |
| 77S | Hierarchy of town centres |
| 78 | Out of centre development |
| 79 | Kempston district centre – new retail development |
| 80 | Kempston district centre – changes of use |
| 81 | New shops in local centres |
| 82 | Local centres (including rural key service centres) – changes of use |
| 83 | Neighbourhood centres and individual shops – changes of use |
| 84 | All shop units |
| 85 | Impact of town centre uses |
| 86S | Delivering infrastructure |
| 87 | Public transport |
| 88 | Impact of transport on people, places and environment |
| 89 | Electric vehicle infrastructure |
| 90S | Transport infrastructure and network improvements |
| 91 | Access to the countryside |
| 92 | Flood risk |
| 93 | Sustainable drainage systems (SuDS) |
| 94 | Broadband |
| 95 | Domestic equipment |
| 96 | Communications infrastructure |
| 97 | New sports and leisure facilities |
| 98 | New community facilities |
| 99 | Loss of existing sports and community facilities |

Affordable Housing Commuted Sum Calculation

The commuted sum will be based upon the difference between the open market value of the property and the estimated revenues that would have been paid by a Registered Provider for commensurate off-site provision. Sums will be calculated to two decimal places.

1. Calculation of Commensurate Provision

The Council's affordable housing requirement is 30%. With off-site provision of affordable housing the actual development (which is entirely market housing) equates to 70% of a notional development which does provide affordable housing. The affordable housing requirement for the purposes of determining a commuted sum is therefore assessed as follows:

<u>the number of dwellings in the actual scheme x 100</u> = calculation base for affordable housing requirement 70

2. <u>Dwelling Mix for Affordable Housing:</u>

The assumed dwelling mix for affordable housing will be:

For schemes that are predominantly houses: 50% 2 Bedroom Houses (72m2)

50% 3 Bedroom Houses (82m2)

For schemes that are predominantly flats: 34% 1 Bedroom Flats (40m2)

66% 2 Bedroom Flats (62m2)

3. Tenure Balance:

The assumed tenure balance for the affordable housing will be:

Affordable Rent 78% Shared Ownership 22%

4. Affordable Housing Revenue Assumptions:

Revenue assumptions for the affordable housing will be:

Affordable Rent: Gross rent 80% of open market rent

less management costs 30% Capitalised at 6%.

Shared Ownership: Purchase share 40% of open market value

Rent Income 2.75% of unsold equity

Rents Capitalised at 6.5%

Worked Example:

1. Example Scheme:

Number of dwellings on site: 14 dwellings

Dwelling types: predominantly houses

Open market rent – 2 bed house £600 per month Open market rent – 3 bed house £750 per month

Open market value – 2 bed house £220,000 Open market value – 3 bed house £300,000

2. Commensurate Provision:

A scheme of 14 dwellings would generate a requirement for 4.2 affordable dwellings on-site but the same scheme would generate a requirement for 6 affordable dwellings as the basis of the commuted sum calculation. i.e.:

14 (dwellings) $\times 100 = 20$ dwellings $\times 30\% = 6$ affordable units required 70

3. Affordable Housing Scheme Mix:

Number of houses for Affordable Rent: 6 (dwellings) x 78% = 4.68 dwellings for Affordable Rent.

Of which 50% are 2 bedroom houses and 50% are 3 bedroom houses:

Affordable Rent dwelling mix therefore:

 $\underline{2}$ bedroom houses for $\underline{\text{affordable rent}}$: 6 (dwellings) x 78% x 50% ($\underline{2}$ bed houses) = 2.34 2BH $\underline{3}$ bedroom houses for $\underline{\text{affordable rent}}$: 6 (dwellings) x 78% x 50% ($\underline{3}$ bed houses) = 2.34 3BH

Number of houses for Shared Ownership: 6 (dwellings) x 22% = 1.32 dwellings for Shared Ownership

Of which 50% are 2 bedroom houses and 50% are 3 bedroom houses:

Shared Ownership dwelling mix therefore:

 $\underline{2}$ bedroom houses for <u>shared ownership</u> 6 (dwellings) x 22% x 50% ($\underline{2}$ bed houses) = 0.66 2BH 3 bedroom houses for <u>shared ownership</u> 6 (dwellings) x 22% x 50% ($\underline{3}$ bed houses) = 0.66 3BH

4. Total Open Market Value of Market Housing

 3 x 2 bedroom houses @ £220,000
 £660,000

 3 x 3 bedroom houses @ £300,000
 £900,000

 Total Open Market Value
 £1,560,000 (A)

5. Revenues From Registered Provider:

Affordable Rent:

2.34 ($\underline{2}$ bed houses) x ((£600x80%x12) -30%) (net annual rent) = £ 9,434.88 2.34 ($\underline{3}$ bed houses) x ((£750x80%x12) -30%) (net annual rent) = £11,793.60 **Total** £21,228.48

Capitalised at 6 % = £353,808.00 (B)

Shared Ownership:

a) Shared Ownership Sales Receipts:

 $0.66 \ (\underline{2} \ \text{bed houses}) \ \text{x} \ \pounds 220,000 \ \text{x} \ 40\% \ (\text{sales receipts}) = \underbrace{\pounds 58,080} \\ 0.66 \ (\underline{3} \ \text{bed houses}) \ \text{x} \ \pounds 300,000 \ \text{x} \ 40\% \ (\text{sales receipts}) = \underbrace{\pounds 79,200} \\ \text{Total shared ownership sales receipts}$

b) Shared Ownership Rents

0.66 ($\underline{2}$ bed houses) x £220,000 (value) x 60% (unsold equity) x 2.75% (annual rent) = £2,395.80 0.66 ($\underline{3}$ bed houses) x £300,000 (value) x 60% (unsold equity) x 2.75% (annual rent) = £3,267.00 Total shared ownership rents £5,662.80

Capitalised at 6.5 % = £87,120.00 (D)

c) Total Shared Ownership Revenue:

Sales Receipts £137,280.00 (C)
Capitalised Rent £87,120.00 (D)
Total Shared Ownership £224,400.00 (E)

Total revenues from Registered Provider:

Affordable Rent £353,808.00 (B) Shared Ownership £224,400.00 (E) Revenues from Registered Provider £578,208.00 (F)

6. Commuted Sum Calculation:

(Open Market Value less estimated revenues that would have been paid by a Registered Provider)

Total Open Market Value £1,156,000.00 (A) Less Revenue from Registered Providers £ 578,208.00 (F) **Total Commuted Sum** £577,792.00

Glossary

| Glossary Term | Meaning |
|---|--|
| A1 Shops | Shops, retail warehouses, hairdressers, undertakers, travel and ticket agencies, post offices, pet shops, sandwich bars, showrooms, domestic hire shops, dry cleaners, funeral directors and internet cafes (See Town and Country Planning (Use Classes) Order). |
| A2 Financial and Professional Services | Financial services such as banks and building societies, professional services (other than health and medical services) including estate and employment agencies. It does not include betting offices or pay day loan shops - these are now classed as "sui generis" uses cafes (See Town and Country Planning (Use Classes) Order). |
| A3 Restaurants and Cafes | For the sale of food and drink for consumption on the premises - restaurants, snack bars and cafes cafes (See Town and Country Planning (Use Classes) Order). |
| A4 Drinking establishments | Public houses, wine bars or other drinking establishments (but not night clubs) including drinking establishments with expanded food provision cafes (See Town and Country Planning (Use Classes) Order). |
| A5 Hot food takeaways | For the sale of hot food for consumption off the premises cafes (See Town and Country Planning (Use Classes) Order). |
| Air Quality Management Area (AQMA) | An area where it has been determined that national air quality objectives are not likely to be achieved. An action plan is prepared to address the issues. |
| Affordable Housing | This includes housing for social rent, affordable rent and intermediate housing provided to eligible households whose needs are not met by the open market. Eligibility is determined with regard to local incomes and local house prices. |
| Allocations | Sites specifically identified in the development plan and on the Policies Map for development. |
| Ancient Woodland | Woodland sites which have had a continuous cover of native trees and plants since at least 1600AD. |

| Glossary Term | Meaning |
|---|--|
| Bedford Borough Planning Annual Monitoring Reports | Reports that monitor the progress and effectiveness of the policies in the development plan. Information is updated on a regular basis. |
| B1 Business | Offices (other than those that fall within A2 above), research and development of products and processes, light industry appropriate in a residential area cafes (See Town and Country Planning (Use Classes) Order). |
| B2 General Industrial | Use for industrial processes other than one falling within class B1above (excluding incineration purposes, chemical treatment or landfill or hazardous waste) cafes (See Town and Country Planning (Use Classes) Order). |
| B8 Storage or Distribution. | This class includes enclosed and open air storage cafes (See Town and Country Planning (Use Classes) Order). |
| Bedford and Milton Keynes Waterway | A proposed new broad beam canal set in a green corridor that will link the Great Ouse in Kempston to the Grand Union Canal in Milton Keynes, and connect the Fenland waterways to the central waterway network. The project is led by a Consortium of local authorities including Bedford Borough Council, together with the Environment Agency, Bedford & Milton Keynes Waterway Trust and others. |
| Bedford and Milton Keynes Waterway Trust | A non-profit group established to promote the development of a waterway park to link the Grand Union Canal in Milton Keynes to the River Great Ouse in Bedford. |
| Bedford River Valley Park | An area to the east of Bedford designated on the Policies Map for a new area of multi-functional greenspace. |
| Bedford Waterspace Study | A joint study commissioned by Bedford Borough Council and the Environment Agency to produce a framework to guide future development along the river corridor of the River Great Ouse from Old Bromham Bridge to Willington Lock. |
| Bedford High Street Townscape Heritage Initiative | A scheme to ensure the long term preservation of the Bedford High Street focusing on whole building schemes to restore traditional shop fronts, bring upper floors back to productive use and carry out structural repairs on buildings. This initiative was funded by the Heritage Lottery Fund, Bedford Borough Council and Bedford BID and resulted in the restoration of 16 premises on the High Street. |
| Bedfordshire and Luton | A framework for the delivery of the UK Biodiversity Action Plan for areas in Bedfordshire and Luton. It identifies |

| Glossary Term | Meaning |
|-------------------------------------|---|
| Biodiversity Action Plan (2001) | priorities and establishes a programme for the conservation of local and nationally important biodiversity. |
| Biodiversity | The variety of life on earth or in a specified region or area. |
| Biomass | Wood and other organic matter which is burned for fuel and to obtain energy. |
| Climate Change | Long-term changes in temperature, precipitation, wind and all other aspects of the earth's climate. Often regarded as a result of human activity and fossil fuel consumption. |
| Community Infrastructure Levy (CIL) | A levy which local authorities in England and Wales may charge on most types of new development in their area. CIL charges relate the amount of charge to the size and character of the development, together with the charging zone within which it is located. The proceeds of the levy must be spent on infrastructure to support the development of the area. |
| Commitment | Where planning permission has been granted or there is a resolution to grant planning permission awaiting the finalisation of a legal agreement. This term can also be used to describe existing development allocations. |
| Conservation Areas | Under the Planning (Listed Buildings and Conservation Areas) Act 1990, local planning authorities are able to designate as conservation areas any "areas of special architectural or historic interest, the character of which it is desirable to preserve or enhance". |
| Corporate Plan | The Council's plan for 2017-2021 which sets out actions to focus the Council's work on helping to achieve the potential of the borough. The plan includes four goals which are to support people, enhance places, create wealth and empower communities. |
| Countryside | Land outside Settlement Policy Areas and the built form of the defined Small Settlements. |
| County Wildlife Sites | County Wildlife Sites (CWS) are recognised as sites of significant nature conservation interest outside the network of statutorily protected wildlife areas (e.g. Sites of Special Scientific Interest (SSSIs)). The high wildlife value of many CWS has developed through land management practices that have allowed wildlife to thrive e.g. traditional and historical management such as rotational coppicing of woodland, hay cutting or grazing of grasslands. Some CWS are |

| Glossary Term | Meaning |
|-----------------------------|---|
| | also designated as SSSIs. |
| Curtilage-listed Structures | Those structures considered to have listed status in association with the principal listed building on the site in accordance with section 1(5) of the Planning (Listed Building and Conservation Areas) Act 1990. These will include any object or structure fixed to the building and any freestanding structures which form part of the land within the curtilage and have done so since July 1, 1948. |
| Discontinuance Notice | An action where a local authority serves a notice requiring that the display of a particular advertisement with deemed consent (which does not require planning permission) be discontinued. |
| Design Codes | A set of specific rules or requirements to guide the physical development of a site or place. The aim of design coding is to provide clarity as to what constitutes acceptable design quality and thereby provides a level of certainty for developers and the local community alike that can help to facilitate the delivery of good quality new development. |
| Designations | Areas shown on the Policies Map to which specific policies apply (not allocations). These may be areas where development is prohibited or restricted. |
| Development Briefs | Adopted by the Borough Council as a detailed statement of its planning policies for a particular site and its aspirations in terms of uses, layout and design principles. |
| Development Plan | Under the Planning Acts, this is the prime consideration in the determination of planning applications. |
| Forest of Marston Vale | One of twelve community forests established throughout England by the Countryside Commission and Forestry Authority. These multi-purpose forests on the edge of towns and cities will provide opportunities for recreation, forestry, education and the creation of wildlife habitats. |
| Geodiversity | The variety of rocks, fossils, minerals, landforms and soils along with the natural processes that shape the landscape. |
| Green Infrastructure | A combination of natural and planned, accessible open spaces and amenity areas including recreation and sports facilities, pathways and routes, natural and historic sites, canals and water spaces, accessible countryside and other open areas that create a network and contribute to the character of towns and villages. |

| Glossary Term | Meaning A document produced by Bedford Borough Council to assist in the future planning, management and investment in high quality and publicly-accessible green space. | | |
|------------------------------|--|--|--|
| Green Space Strategy | | | |
| Green Wheel | A vision to develop and enhance the existing network of traffic free paths and quiet routes around the Bedford urban area for use by pedestrians, cyclists and horse riders where possible. | | |
| Green Flag | An award scheme that recognises well managed parks and green spaces which meet standards for the management of recreational outdoor space across the UK and the world. | | |
| Gypsy and Traveller Pitch | A Gypsy and Traveller pitch is the space required to accommodate one household with their caravans, parking and manoeuvring space and usually a day room. | | |
| Health Impact Assessment | A tool to measure the potential health impacts of a proposed project or plan on the wider population. This assessmen is to appraise both the positive and negative impacts help to achieve better policies and developments. | | |
| Heritage Impact Assessment | A document outlining the historic and/or archaeological significance of a building or landscape within its wider setting. The document also includes an assessment of the proposed development on the setting of the heritage asset and a mitigation strategy. | | |
| Heritage Statement | An assessment of the significance of heritage assets and/or their settings affected by a development, and of the impacts of that development upon them. | | |
| Historic Environment Record | An information source maintained by Bedford Borough Council for the whole borough covering historical assets such as archaeological sites and finds, historic landscapes and historic buildings. | | |
| Infrastructure Delivery Plan | A plan outlining the future infrastructure requirements over the lifetime of the local plan to support future development | | |
| Issues and Options | The first stage of the local plan process whereby the public is consulted on a number of different spatial options for the scope and detail of the Plan. Sometimes known as 'Regulation 18' consultation. | | |
| Joint Strategic Needs | A local assessment prepared by the Bedford Borough Health and Wellbeing Board to assess the current and future | | |

| Glossary Term | Meaning | |
|-----------------------------------|--|--|
| Assessment | health and social care needs. | |
| Key Service Centres | Large villages with a good level of services identified in the Local Plan 2030 as Bromham, Clapham, Great Barford, Sharnbrook, Shortstown; Wilstead, Wixams and Wootton. | |
| Landscape Character Assessment | A tool which can be used to understand the important features that make a landscape distinctive. | |
| Landscape Sensitivity Study | Draws together information from the Landscape Character Assessment at a village scale. | |
| Listed Buildings | Under the Planning (Listed Buildings and Conservation Areas) Act 1990, the Secretary of State for Culture, Media and Sport has a statutory duty to compile lists of buildings of special architectural or historic interest. Buildings are graded I, II* or II to reflect their importance and permission is required for works which may affect their character as buildings of special architectural or historic interest. | |
| Local Green Space | Areas of special protection designated through a Local Plan or Neighbourhood Plan which meets the criteria set out in the National Planning Policy Framework and is of particular significance to a local community. | |
| Local Geological Site | A non-statutory designation that is considered worthy of protection for its scientific or education importance and its landscape value in terms of geology. | |
| Local Nature Reserves | Areas of land which are of significant nature conservation value at the local level. A Local Nature Reserve is a statutory designation. | |
| Local Transport Plan | A five-year strategy for the development of local, integrated transport, supported by a programme of transport improvements. It is used to bid to government for funding transport improvements. | |
| Mixed Use Development | A development that promotes the integration and diversity of a number of land uses resulting in benefits such as reducing the need to travel and deterring criminal activity by generating different activities at different times of the day. | |
| National Infrastructure | Provides the Government with expert, impartial advice on major long-term infrastructure challenges. | |

| Glossary Term Meaning | | |
|--|---|--|
| Commission | | |
| Natura 2000 | A Europe-wide network of sites of international importance for nature conservation established under the European Community Directive on the Conservation of Natural Habitats and of Wild Fauna and Flora (92/43/EEC 'Habitats Directive'). | |
| Natural Environment White Paper | A government paper produced in 2011 outlining the government's vision for the natural environment for the next 50 years and ways in which actions will help to achieve the vision. | |
| National Planning Policy Framework (NPPF) | National government policy for planning in England and how these are expected to be applied, introduced in 2012 and updated 2018. | |
| Neighbourhood Development Order | An order that can grant planning permission for a specified area in a designated Neighbourhood Area. The granting of an order is determined by the process outlined in the Neighbourhood Planning (General) Regulations 2012. | |
| Neighbourhood Development Plan | A plan prepared by a Parish Council or Neighbourhood Forum for a particular neighbourhood area (made under the Planning and Compulsory Purchase Act 2004). | |
| Non-designated Heritage Assets | These are buildings, monuments, sites, places, areas or landscapes identified as having a degree of significance meriting consideration in planning decisions but which are not formally designated heritage assets. | |
| Objectively Assessed Need | An assessment of the development needs for housing (both market and affordable); and economic development (which includes main town centre uses). | |
| One Public Estate Programme | A national government funded programme which aims to encourage owners of public sector assets to make better use of their land by working together to deliver economic growth, new homes, jobs and savings for the public sector. | |
| Previously Developed Land | Land which is or was occupied by a permanent structure, including the curtilage of the developed land (although it should not be assumed that the whole of the curtilage should be developed) and any associated fixed surface infrastructure. This excludes: land that is or has been occupied by agricultural or forestry buildings; land that has been developed for minerals extraction or waste disposal by landfill purposes where provision for restoration has been | |

| Glossary Term | Meaning | |
|----------------------------|--|--|
| | made through development control procedures; land in built-up areas such as private residential gardens, parks, recreation grounds and allotments; and land that was previously-developed but where the remains of the permanent | |
| | structure or fixed surface structure have blended into the landscape in the process of time. | |
| Policies Map | Illustrates policies and proposals in the development plan. | |
| Ramsar sites | Sites designated as internationally important wetland habitats under the International Convention on Wetlands of International Importance (1976) (Ramsar Commission). | |
| Registered Park and Garden | A park or garden included on the Register of Historic Parks and Gardens in England. | |
| Roadside Nature Reserve | Designated roadside verges designated where it is desirable and possible to protect and manage important wildlife interests. | |
| Renewable Energy | Energy derived from sources that are available in an unlimited supply. | |
| Rural Service Centres | Centres which have fewer facilities than Key Service Centres (above) and provide a more localised convenience and service role to meet day to day needs of residents and businesses in the rural areas. These are defined in the Local Plan 2030 as Carlton, Harrold, Milton Ernest, Oakley, Roxton, Stewartby, Turvey and Willington. | |
| S106 agreement | Section 106 (S106) of the Town and Country Planning Act 1990 allows a local planning authority to enter into a legally-binding agreement or planning obligation with a landowner or developer in association with the granting of planning permission. These agreements are a way of delivering or addressing matters that are necessary to make a development acceptable in planning terms. They are used to support the provision of services and infrastructure, such as highways, recreational facilities, education, health and affordable housing. | |
| Scheduled Monuments | Archaeological sites and monuments of national importance legally protected under the Ancient Monuments and Archaeological Areas Act 1979 (as amended). These monuments are given legal protection by being placed on the 'list' and once on this schedule, Scheduled Monument Consent is needed before any works can be carried out that would affect the monument. | |

| Glossary Term | Meaning | |
|--|--|--|
| Settlement Policy Areas A line drawn around the main built up part of a village in a local plan document. | | |
| Small Settlements | Settlements that do not have a defined Settlement Policy Area but have a definite built form. Small Settlements comprise a distinct group of buildings and their immediate surroundings that include 30 or more dwellings. | |
| SEMLEP | The South East Midlands Local Economic Partnership is an organisation which brings together businesses, universities and colleges, community groups, social enterprises and local government in Aylesbury Vale District, Bedford Borough, Central Bedfordshire, Cherwell District, Corby Borough, Daventry District, Kettering Borough, Luton Borough, Milton Keynes, Northampton Borough and South Northants, Wellingborough District and East Northamptonshire District. Together these partners are working closely with Government to support inward investment, innovation, economic growth, new enterprise and job creation. | |
| Site Specific Flood Risk Assessment | An assessment prepared by an applicant at the planning application stage to demonstrate how flood risk from all sources of flooding to the development site itself and flood risk to others will be managed and taking climate change into account. | |
| Sites of Special Scientific Interest (SSSI) | Statutorily notified under the Wildlife and Countryside Act 1981(as amended) as being nationally important sites of special nature conservation interest. Sites of Special Scientific Interest may include wildlife habitats, geological features and landforms. | |
| Source Protection Zone | Zones defined by the Environment Agency indicating groundwater sources (such as wells, boreholes and springs) for the public drinking water supply to show where the risk of contamination from any activities may cause pollution in an area. | |
| Special Area of Conservation (SAC) | Site of European Importance for nature conservation designated under the Conservation of Natural Habitats and Wild Flora and Fauna Directive (92/43/EEC). | |
| Special Protection Area | Sites that are designated under Article 4 of the European Commission Birds Directive to protect the habitats of rare and vulnerable birds listed in the European Directive 2009/147/EC. | |
| Strategic Flood Risk | Prepared by the local authority, a study to inform the preparation of Local Development Documents, having regard to | |

| Glossary Term | Meaning | | |
|---|--|--|--|
| Assessment (SFRA) | catchment-wide flooding issues which affect the area. The SFRA provides the information needed to apply the sequential approach which will determine the suitability of land for development in a flood risk area. | | |
| Strategic Housing Market Assessment (SHMA) | assessment which considers the housing market area and projected population in order to identify the housing ed, scale and mix of housing and range of housing tenures. | | |
| Sui Generis Uses | Certain uses that do not fall within any use class are considered 'sui generis'. Such uses include: betting offices/shops, pay day loan shops, theatres, larger houses in multiple occupation, hostels providing no significant element of care, scrap yards. Petrol filling stations and shops selling and/or displaying motor vehicles. Retail warehouse clubs, nightclubs, launderettes, taxi businesses and casinos. | | |
| Supplementary Planning Documents (SPD) | Documents which add further detail to the policies in the local plan. They can be used to provide further guidance for development on a specific site or on particular issues such as design. Supplementary planning documents are capable of being a material consideration in planning decisions but they are not part of the development plan. | | |
| Sustainability Appraisal (SA) | A social, economic and environmental appraisal of strategy, policies and proposals that is required for all Development Plan Documents and Supplementary Planning Documents. To be undertaken jointly with Strategic Environmental Assessment. | | |
| Sustainable Development | "Development that meets the needs of the present without compromising the ability of future generations to meet their own needs." (World Commission on Environment and Development 1987). | | |
| Sustainable Drainage System (SuDS) | A scheme for delivering a natural approach to managing drainage in developments. | | |
| Tranquillity | The quality of calm that people experience in places full of the sights and sounds of nature. | | |
| Transport Assessment | A comprehensive and systematic process that sets out transport issues relating to a proposed development. It identifies what measures will be required to improve accessibility and safety for all modes of travel, particularly for alternatives to the car such as walking, cycling and public transport and what measures will need to be taken to dea with the anticipated transport impacts of the development. | | |

| Glossary Term | Meaning A long-term management strategy for an organisation or site that seeks to deliver sustainable transport objectives through action and is articulated in a document that is regularly reviewed. | | |
|----------------------------|---|--|--|
| Travel Plan | | | |
| Travelling Showpeople Plot | A 'plot' has been taken to be the space which typically provides for a mixed residential and business use, to enable on-site accommodation together with space for the secure storage, repair and testing of significant amounts of equipment. The site is traditionally the 'winter quarters' to which Showpeople return at the end of the show season, however sites may be occupied by some members of the family permanently. | | |
| Urban Open Space | Designated areas of open space within the Urban Area boundary which relate to Policy AD43 in the Allocations and Designations Local Plan 2013. | | |
| Viability Appraisal | An assessment of the financial implications of a development, often to determine whether a policy compliant scheme would result in an acceptable return to the landowner and would therefore go ahead. Informs negotiations on S106 agreements. | | |
| Village Open Space | Designated areas of open space within villages which relate to Policy AD40 in the Allocations and Designations Local Plan 2013. | | |
| Vitality and Viability | Essential elements in the stability and future prosperity of town centres. They stem not only from a variety of retail uses but from the range and quality of activities in town centres and their accessibility to people. | | |
| Wildlife Corridors | Links between habitats, in both the town and countryside which can be utilised by wildlife. Includes tributaries, footpaths, tree belts, tracks, hedgerows, road verges and railways. | | |
| Windfall Sites | Sites which have not been specifically identified as available in the Local Plan process. They normally comprise previously-developed sites that have unexpectedly become available. | | |

Local Green Spaces

The following Local Green Spaces are designated in this local plan and are shown on the Policies Map.

| Parish | Site location | Site number in assessment document |
|----------------------|--------------------------------------|------------------------------------|
| Biddenham | Pavilion playing field | 37 |
| Brickhill | North Brickhill Country Park | 45 |
| Brickhill | Waveney Green | 40 |
| Bromham | Salem Thrift open space | 20 |
| Bromham | Area behind Red Cedar Rd | 19 |
| Bromham | Area on Chestnut Avenue/Parkland | 21 |
| Clapham | Clapham allotments | 7 |
| Clapham | Millennium playing field | 8 |
| Clapham | Clapham Park Wood | 9 |
| Clapham | West of The Glebe | 11 |
| Clapham | Riverside Gardens | 12 |
| Elstow | Elstow playing field | 171 |
| Elstow | Play area off Elstow Rd | 158 |
| Elstow | Play area Romsey Way | 165 |
| Felmersham & Radwell | Memorial garden, Hunts Lane | 190 |
| Kempston | Playing field, off Laurel Walk | 66 |
| Kempston | Jowitt Avenue play area | 64 |
| Odell | Land off the High Street | 88 |
| Ravensden | Ravensden Lower School playing field | 17 |
| Riseley | Ross Meadows | 96 |
| Riseley | Playing field | 103 |
| Stewartby | The Crescent/Stewartby Way | 1 |
| Stewartby | Recreation ground, Park Crescent | 6 |
| Thurleigh | Thurleigh Recreation Ground | 38 |
| Thurleigh | Village garden, High St | 39 |

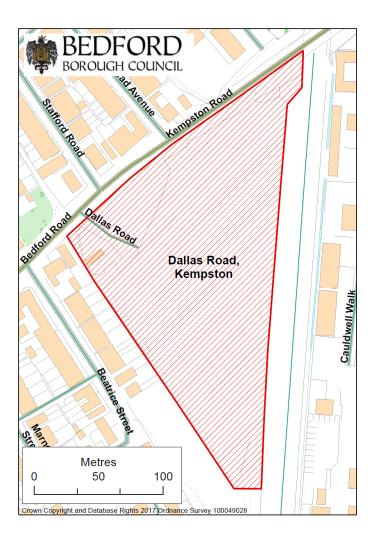
Housing Opportunity Sites

INTRODUCTION

Opportunity sites are in locations suitable for development, usually the urban area, where specific technical matters raise deliverability issues which have deterred the Council from allocating them at this time. However, the principle of development is not at issue and they may prove to be suitable for development over the period covered by the local plan. The reason for identifying them is to promote their availability and invite the development industry to work with us to find ways of addressing the sites' constraints. In some cases the sites require regeneration and currently appear rundown and under-used.

Any proposals for development should respect the policies of this plan and in particular, Policies 30-34 concerning design and the impact of development and Policy 41S in relation to archaeology.

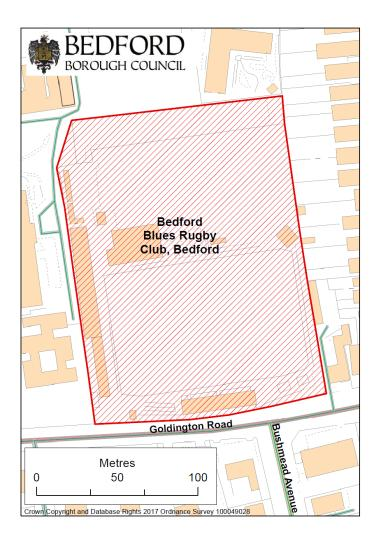
1. Dallas Road, Kempston



The site at Dallas Road in Kempston is a brownfield site that was formerly in employment use. A car-wash remains in the north-west corner of the site but the remainder has been vacant for many years and is now cleared of any buildings. It was allocated in the Allocations and Designations Local Plan – Policy AD08 for residential development but the noise environment close to the railway and nearby scrap yard, the slope of the site and its shape mean it has been difficult to design an acceptable residential scheme. For this reason the allocation has not been carried forward to the Local Plan 2030.

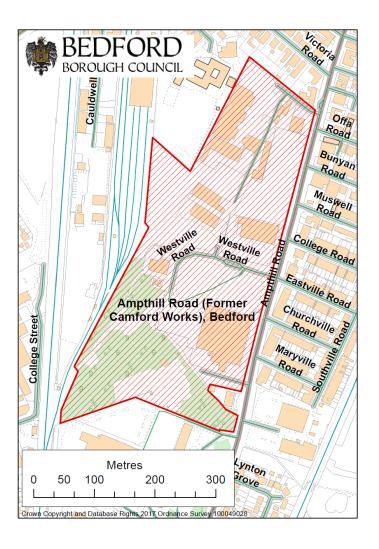
A new owner is actively looking at potential design measures to address the site constraints. Existing schools in the area have capacity to serve the development.

2. Bedford Blues Rugby Club, Bedford



There may be an opportunity to improve the major leisure facility at the Rugby Club, Goldington Road, Bedford and at the same time deliver new housing close to the town centre. The size of the rugby pitch and stadium capacity does not meet the standards that would allow promotion of Bedford to the top division in the rugby league. The Club wishes to improve its facilities and has sought policy support for some enabling development on the site. However, at the current time there is not sufficient certainty that the site is available for development. More detailed design work will be required in relation to the impact of development on the adjacent listed building, conservation area and of noise on nearby residents on match days. Existing schools in the area have capacity to serve the development.

3. Ampthill Road (Former Camford Works), Bedford



The former Camford Works site on Ampthill Road in Bedford has been partially redeveloped with Morrison and Aldi supermarkets now trading. Employment and smaller retail uses are present on part of the site and the remainder is vacant land. The site has the designation 'monitor and manage' through the Council's Economy and Employment Land Study meaning its loss from employment land supply is accepted. There is potential for development, subject to the detailed assessment of the requirements for mitigating noise from the nearby scrap yard and also the impact of traffic from the development on Ampthill Road which is already congested. Existing schools in the area have capacity to serve the development.