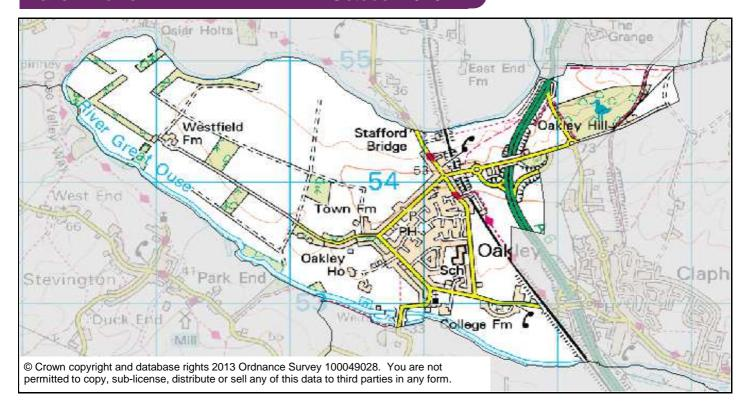
# Oakley

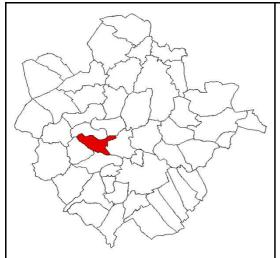
Parish Profile

#### 2011 Census



October 2013





Population	2,493
Area (hectares)	595
Population Density (People/hectare)	4.2
Households	948
Dwellings	974

Located in the west of Bedford Borough, Oakley has a relatively young age profile with 23% of residents aged 0-15 and only 16% aged over 65. A diverse mix of non-White British residents form 8% of the total population.

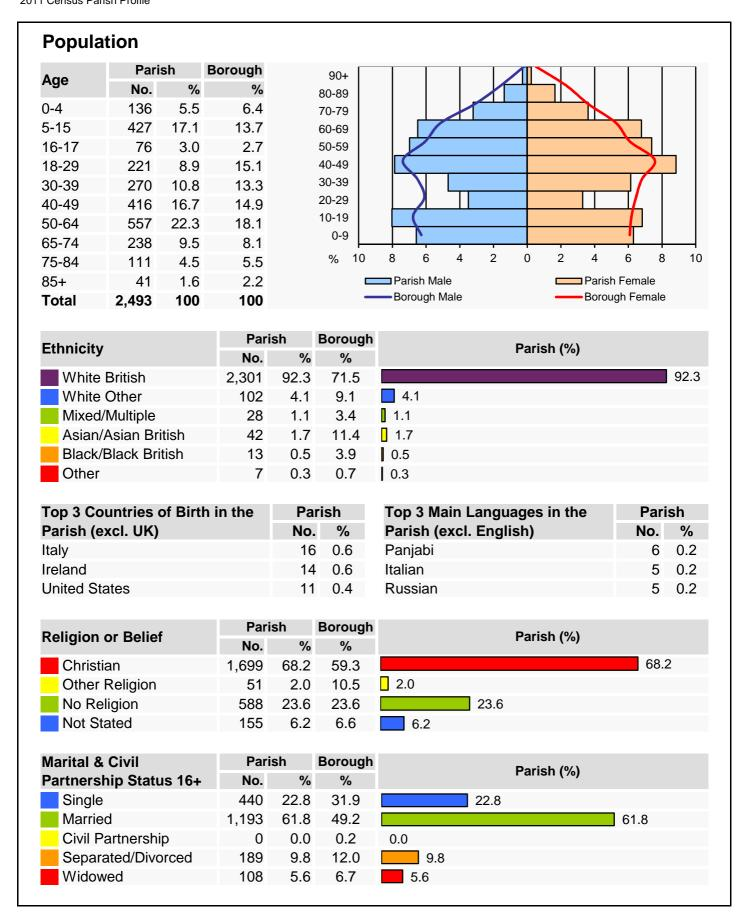
Almost 70% of households are couples. The proportion of oneperson households (18%), mainly pensioners, is below the average for rural parishes. Lone parents with dependent children form 7% of all households.

Oakley has extremely high home ownership (86%), with just 5% of households renting from social landlords and 8% renting privately. Housing is predominantly detached (42%) and semi-detached (45%), and more than 91% of homes are heated by gas.

Employment as managers, directors and in professional occupations (35%) is similar to the rural parish average. Residents aged 16+ with degree-level qualifications (35%) is above the average for all parishes, and only 13% have no qualifications. Health is much better than the Borough average.

Only 7% of households do not have a car, 41% have 2 cars, and 17% have 3 or more. Most people travel to work by car (74%), 9% work from home, 5% commute by train, but 8% cycle or walk to work which exceeds the rural average.

2



## **Housing & Households**

Household	Par	ish	Borough
Composition	No.	%	%
1 Person: Pensioner	100	10.5	11.9
1 Person: Other	75	7.9	16.9
Couple: With DC	278	29.3	20.9
Couple: No DC	278	29.3	23.5

Household	Pari	ish	Borough
Composition	No.	%	%
Lone Parent: With DC	65	6.9	7.6
Lone Parent: No DC	29	3.1	3.4
Couple: Both 65+	94	9.9	8.2
Other	29	3.1	7.5
All Households	948	100	100

DC (Dependent Children) = Aged 0-15 and/or aged 16-18 if in

full	time	education
ш	ume	education

Accommodation Type	Par	ish	Borough	Parich (9/)			
Accommodation Type	No.	%	%	Parish (%)			
Detached	407	41.8	27.4	41.8			
Semi-Detached	440	45.2	32.2	45.2			
Terrace	92	9.4	21.9	9.4			
Flat	33	3.4	17.6	3.4			
Caravan/Mobile	2	0.2	0.9	0.2			

Household Tenure	Par	ish	Borough	Parich (%)		
nousellola Tellule	No.	%	%	Parish (%)		
Owned	816	86.1	66.8	86.1		
Social Rented	52	5.5	16.1	5.5		
Private Rented	80	8.4	17.2	8.4		

Control Hosting	Pari	sh	Borough	Parish (%)
Central Heating	No.	%	%	ransii (%)
None	9	0.9	2.0	0.9
Gas	862	90.9	77.2	90.9
Electric	23	2.4	9.5	☐ 2.4
Oil	19	2.0	5.1	2.0
Solid Fuel	3	0.3	0.6	0.3
2+ Types/Other	32	3.4	5.6	3.4

#### Health

General Health	Pari	ish	Borough
General nealth	No.	%	%
Very Good	1,391	55.8	46.9
Good	803	32.2	36.0
Fair	253	10.1	12.6
Bad	40	1.6	3.6
Very Bad	6	0.2	1.0

Disability & Unpaid	Paris	sh	Borough
Carers	No.	%	%
Long Term Illness/Disak	oility		
Limited a Lot*	93	3.7	7.1
Limited a Little*	218	8.7	8.9
Unpaid Carers			
1-49 hours per week	211	8.5	8.2
50+ hours per week	34	1.4	2.0

Sources: ONS 2011 Census Tables: QS113 Household Composition - Households; KS401 Households; Dwellings, Household Spaces and Accommodation Type (based on household spaces); QS405 Tenure - Households (Private Rent includes Living Rent Free); QS415 Central Heating; QS302 General Health; QS303 Long Term Health Problem or Disability; QS301 Provision of Unpaid Care. ©Crown Copyright 2013.

<sup>\* =</sup> Day-to-day activities

Oakley

<b>Economic Activity</b>				
<b>Economic Activity</b>	Parish		Borough	Econo
(16-74)	No.	%	%	(16-74)

2011 Census Parish Profile

<b>Economic Activity</b>	Par	rish	Borough	<b>Economic Activity</b>
(16-74)	No.	%	%	(16-74)
Active	1,308	73.6	71.9	Inactive
FT Employee	683	38.4	40.4	Retired
PT Employee	296	16.6	13.9	Student
Self-Employed	227	12.8	9.5	Looking After Home
Unemployed	50	2.8	4.4	Sick/Disabled
Full-Time Student	52	2.9	3.6	Other

Self-Employed	227	12.8	9.5	Looking After Home	50	2.8	4.3
Unemployed	50	2.8	4.4	Sick/Disabled	23	1.3	3.3
Full-Time Student	52	2.9	3.6	Other	23	1.3	2.3
Occupation (16-74)						sh	<b>Borough</b>
Occupation (16-7/1)							
Occupation (16-74)					No.	%	%
Managers, Directors & Se	nior Offi	cials, P	rofessior	nal Occupations	<b>No.</b> 432	% 34.6	
. ,		•		nal Occupations			%

Skilled Trades	125	10.0	11.0
Administrative & Secretarial Occupations	180	14.4	11.2
Caring, Leisure & Other Services, Sales & Customer Service	177	14.2	17.2
Process, Plant & Machine Operatives, Elementary Occupations	150	12.0	19.3

## **Highest Level Qualification**

Highest Level	Parish		Borough	
Qualification (16+)	No.	%	%	
Level 4+ (Degree)	676	35.0	28.1	
Level 3 (A Level)	253	13.1	11.8	
Apprenticeship	107	5.5	3.9	
Level 1 or 2 (GCSE)	572	29.6	29.0	
Other	72	3.7	6.8	
No Qualifications	250	13.0	20.4	

Car Ownership	
Cars/Vans in	

Cars/Vans in	Parish		Borough	
Household	No.	%	%	
No Cars	66	7.0	20.6	
1 Car	339	35.8	41.8	
2 Cars	386	40.7	28.3	
3 Cars	114	12.0	6.8	
4+ Cars	43	4.5	2.6	
Total Cars in Parish	1,637	-	-	

**Borough** 

%

28.1

12.8

5.5

%

26.4

16.9

4.2

No.

470

300

74

Method of Travel to	Parish		Borough		Dariah (9/)	
Work (16-74)	No.	%	%		Parish (%)	
Work At/From Home	112	9.0	5.6	9.0		
Train	67	5.4	4.9	5.4		
Bus/Coach/Taxi	36	2.9	4.7	2.9		
Car/Motorcycle	928	74.2	69.8			74.2
Bicycle	30	2.4	3.8	2.4		
Foot	71	5.7	10.6	5.7		

Sources: ONS 2011 Census Tables: QS601 Economic Activity; QS606 Occupation; QS501 Highest Level of Qualification Gained; QS416 Car or Van Availability; QS701 Method of Travel to Work. ©Crown Copyright 2013.

Notes: This profile is based upon 2011 Census data from the Office for National Statistics. © Crown Copyright 2013. ONS has swapped some records to ensure that no details of any individual or household are revealed. This may affect the accuracy of the data, particularly small numbers.

Compiled by: Community Intelligence Team, Corporate Policy, Bedford Borough Council.

Contact: intelligence@bedford.gov.uk www.bedford.gov.uk/intelligence

Tel: (01234) 228079