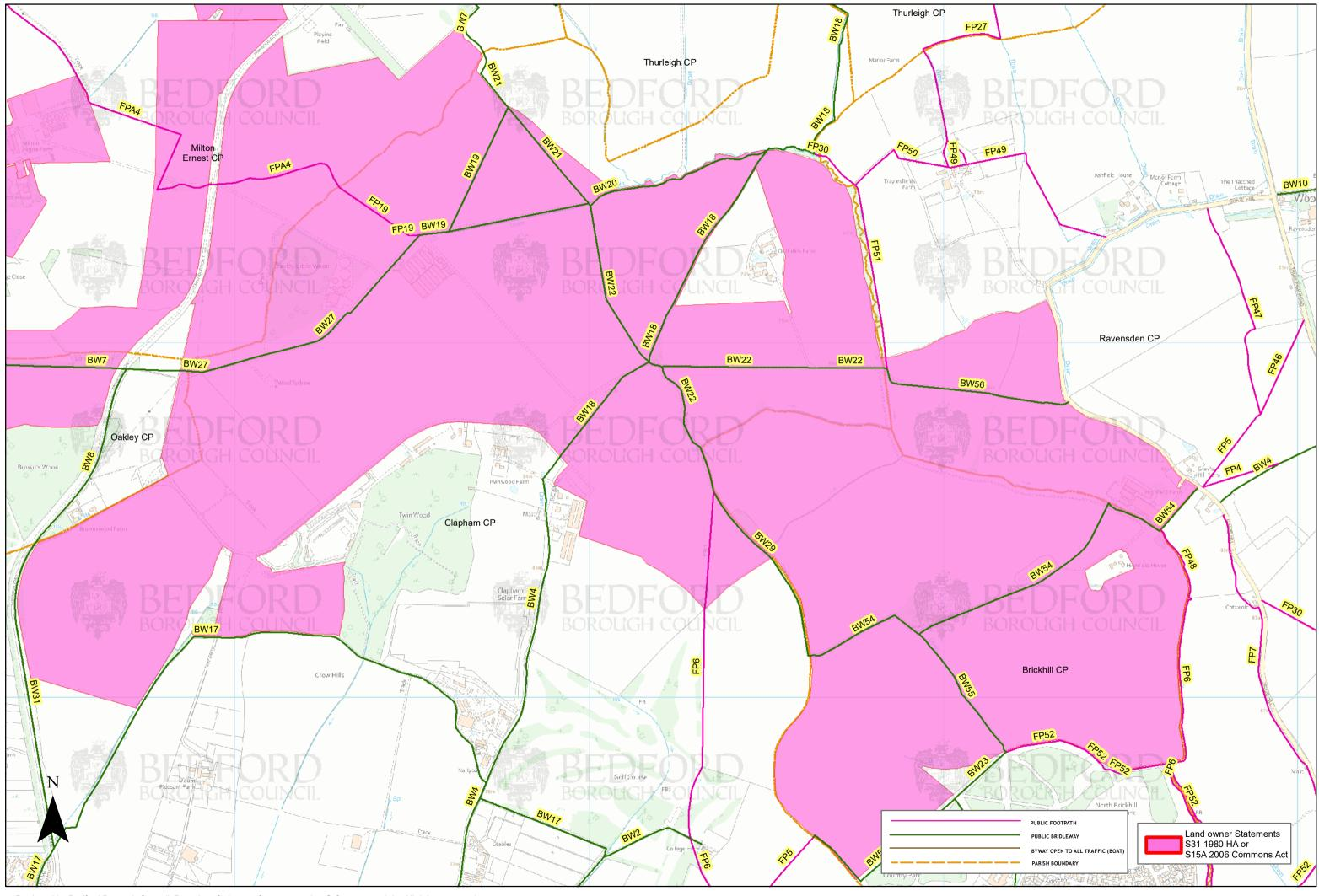
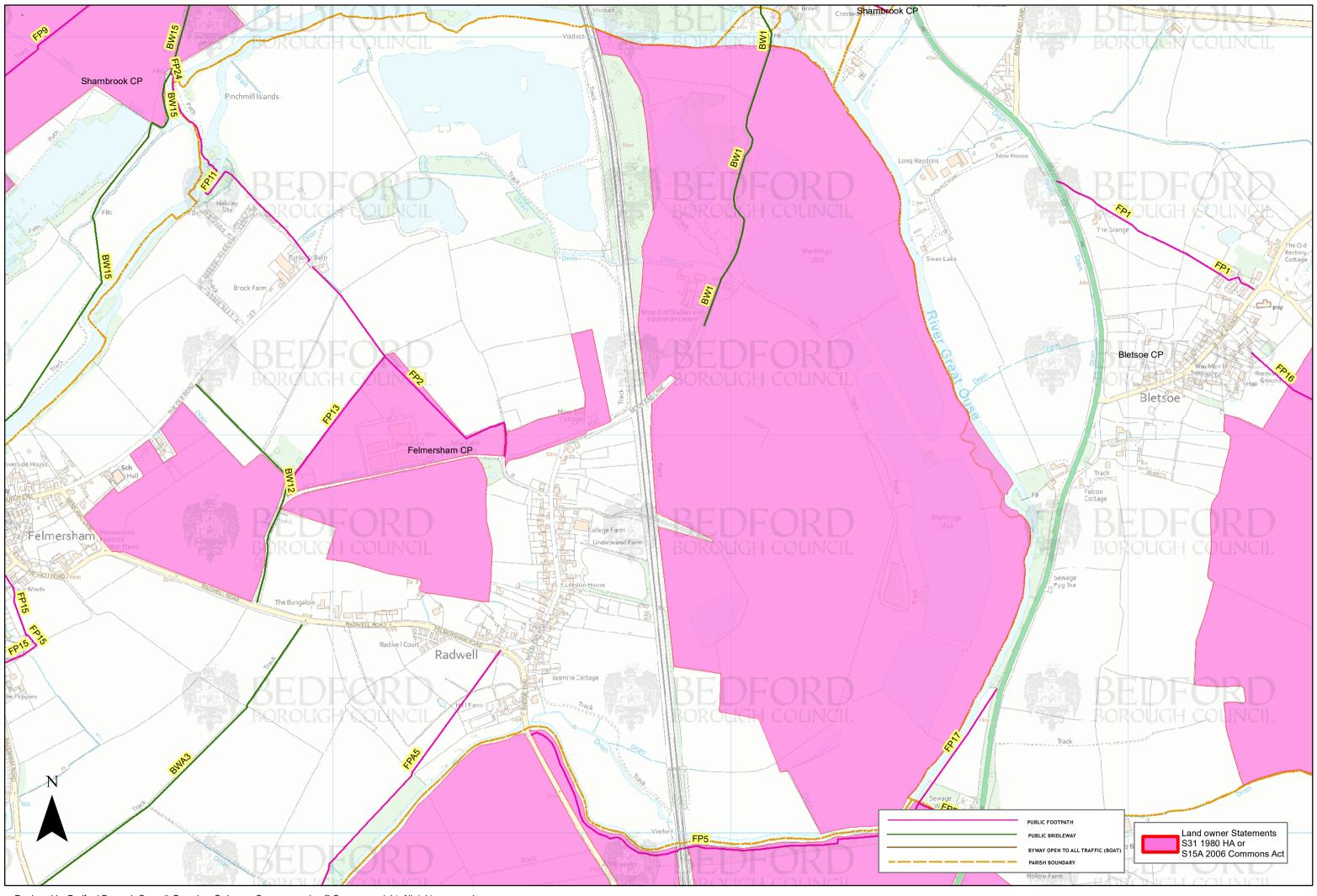


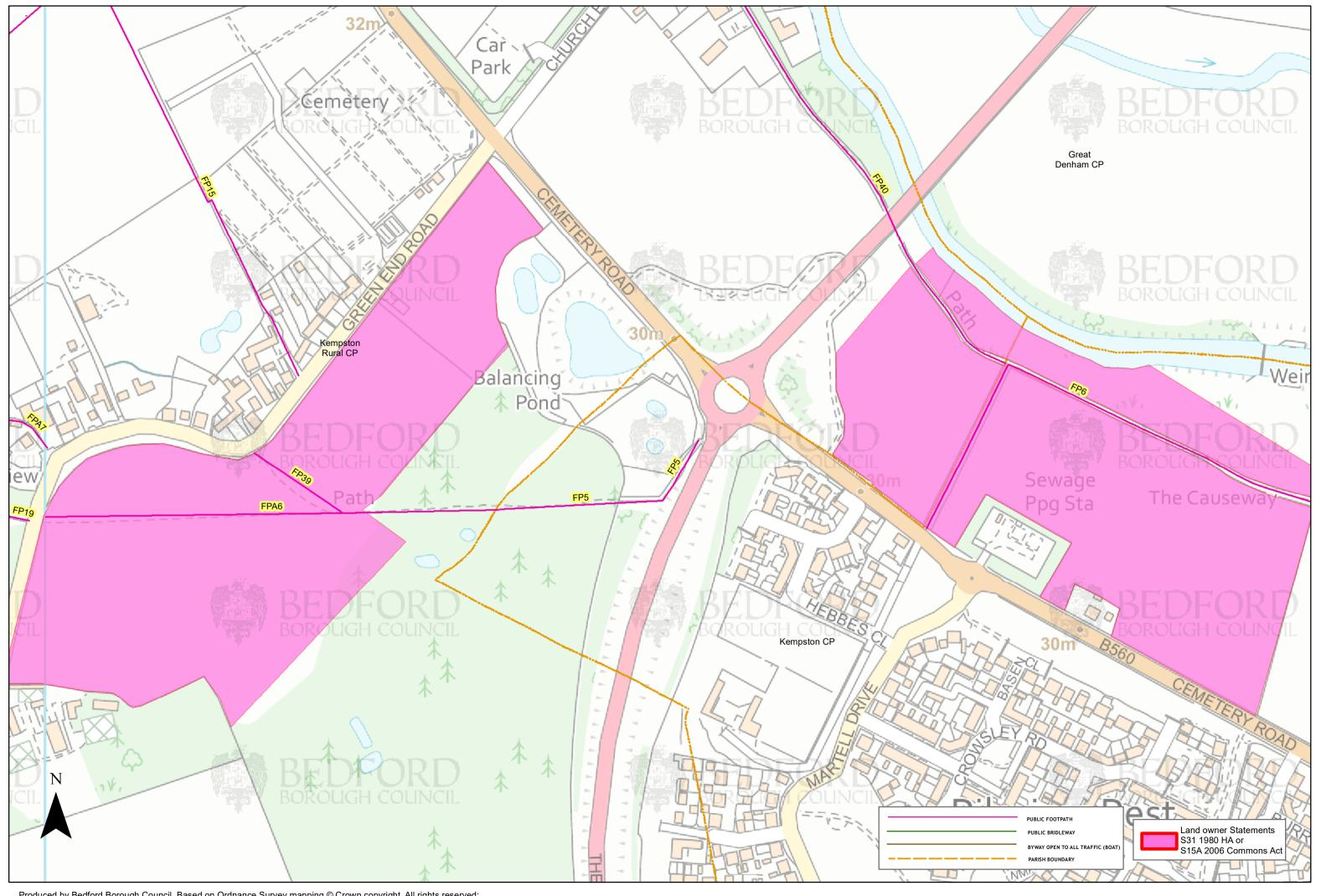
Produced by Bedford Borough Council. Based on Ordnance Survey mapping © Crown copyright. All rights reserved: 2021 - OS Licence No.100049028. Unauthorised reproduction infringes Crown copyright and may lead to prosecution or civil proceedings. Date: 12/03/2021 1:7,000



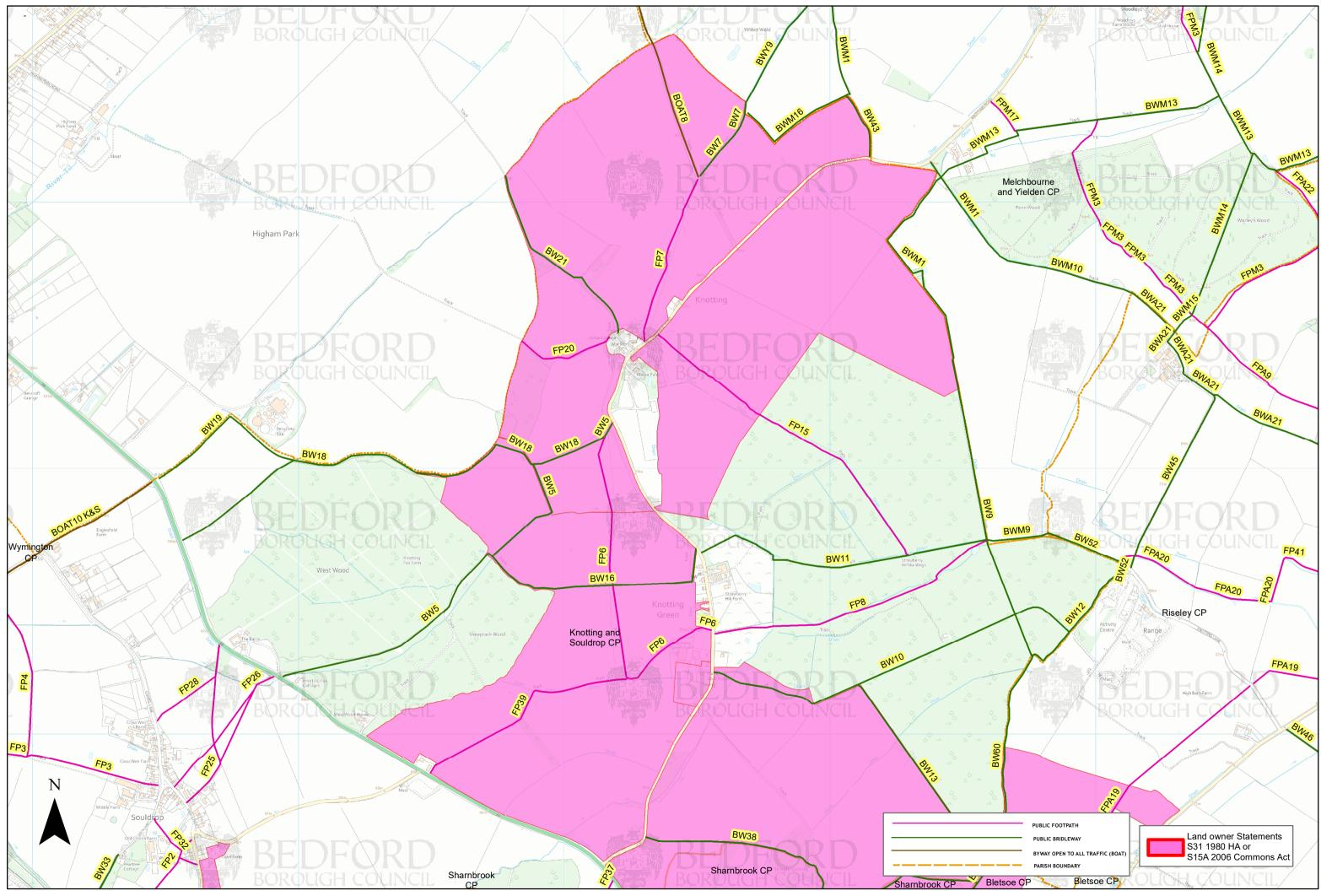
Produced by Bedford Borough Council. Based on Ordnance Survey mapping © Crown copyright. All rights reserved: 2021 - OS Licence No.100049028. Unauthorised reproduction infringes Crown copyright and may lead to prosecution or civil proceedings. Date: 12/03/2021 1:9,000



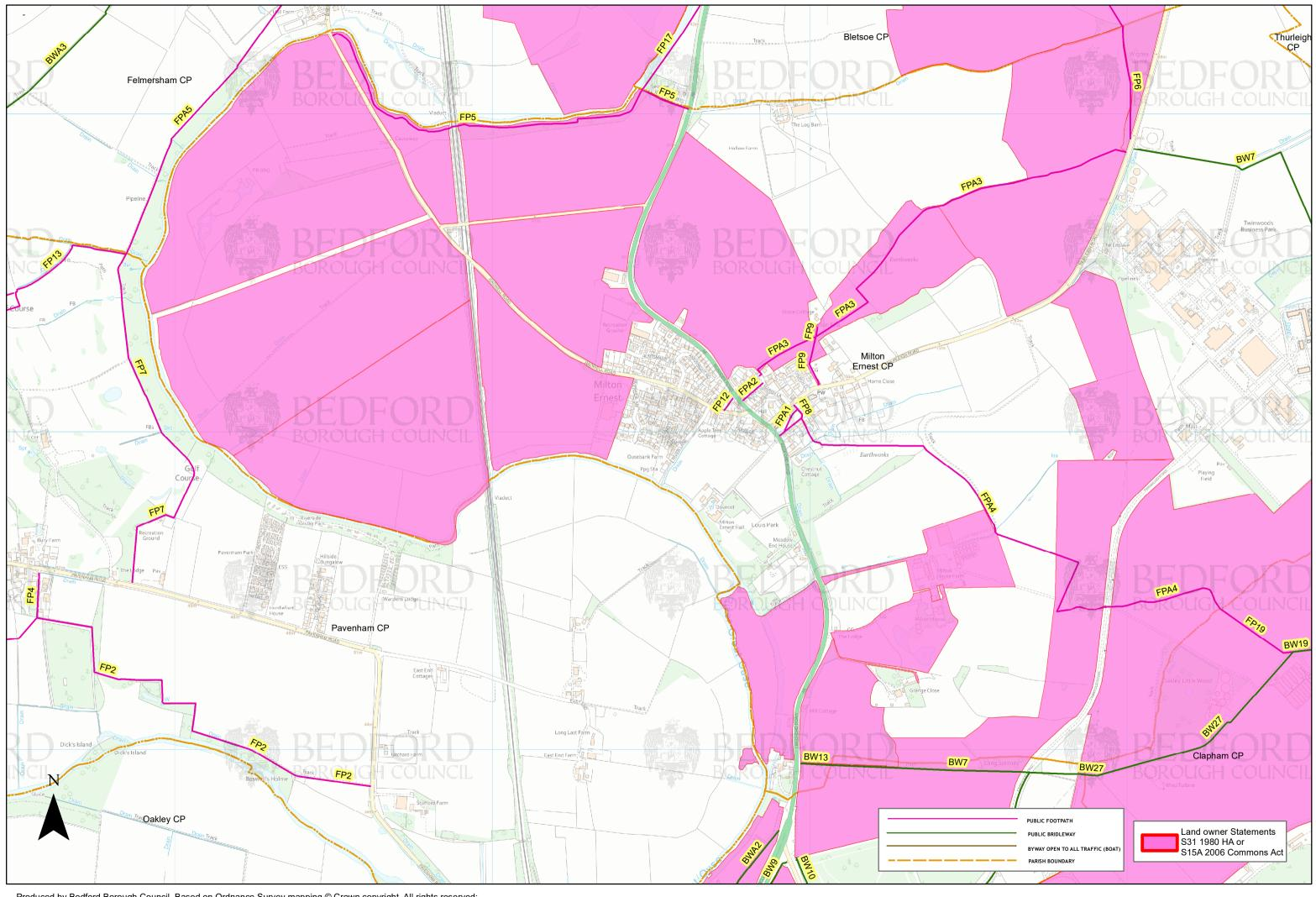
Produced by Bedford Borough Council. Based on Ordnance Survey mapping © Crown copyright. All rights reserved: 2021 - OS Licence No.100049028. Unauthorised reproduction infringes Crown copyright and may lead to prosecution or civil proceedings. Date: 12/03/2021 1:8,000



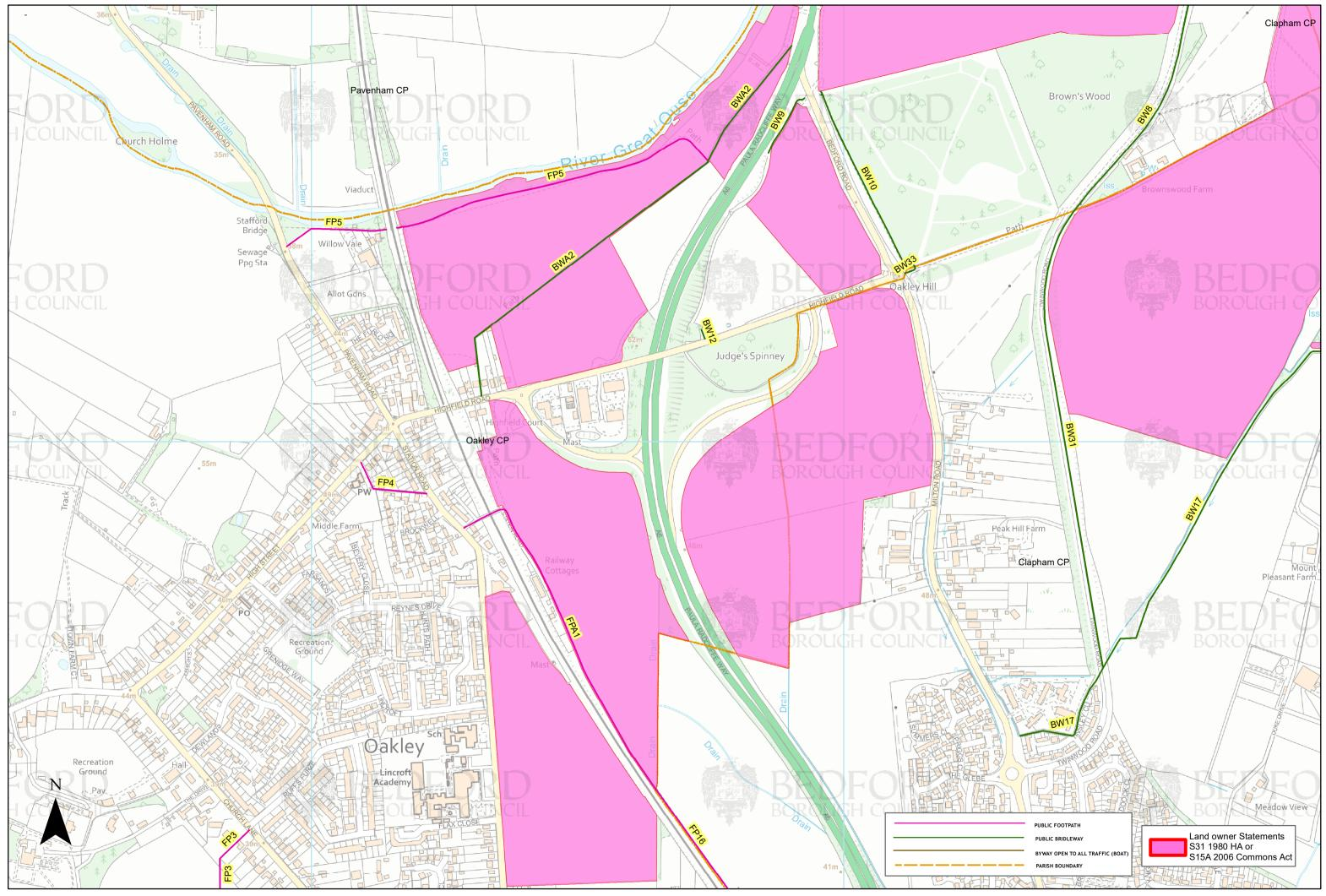
Produced by Bedford Borough Council. Based on Ordnance Survey mapping © Crown copyright. All rights reserved: 2021 - OS Licence No.100049028. Unauthorised reproduction infringes Crown copyright and may lead to prosecution or civil proceedings. Date: 12/03/2021 1:2,500



Produced by Bedford Borough Council. Based on Ordnance Survey mapping © Crown copyright. All rights reserved: 2021 - OS Licence No.100049028. Unauthorised reproduction infringes Crown copyright and may lead to prosecution or civil proceedings. Date: 12/03/2021 1:12,000



Produced by Bedford Borough Council. Based on Ordnance Survey mapping © Crown copyright. All rights reserved: 2021 - OS Licence No.100049028. Unauthorised reproduction infringes Crown copyright and may lead to prosecution or civil proceedings. Date: 12/03/2021 1:10,000



Produced by Bedford Borough Council. Based on Ordnance Survey mapping © Crown copyright. All rights reserved: 2021 - OS Licence No.100049028. Unauthorised reproduction infringes Crown copyright and may lead to prosecution or civil proceedings. Date: 12/03/2021 1:6,000